Agenda



Smith and Bybee Wetlands Advisory Committee (SBAC)	
Tuesday, November 19, 2019	
5:30 to 7:30 p.m.	
Metro Regional Center - Room 270	
600 NE Grand Ave., Portland	

5:30 p.m.	Welcome and introductions	All
5:35 p.m.	Approve September 2019 meeting minutes	Troy Clark
5:40 p.m.	Smith and Bybee planning projects updates	Allan Schmidt
6:35 p.m.	Dreiling property	Jonathan Soll
6:45 p.m.	Wapato view discussion	Troy Clark
7:05 p.m.	Conservation projects updates	Jonathan Soll
7:25 p.m.	Goals and next meeting agenda	All
7:30 p.m.	Adjourn	

Upcoming SBAC meetings:

Tuesday, January 28, 2020 at Metro Regional Center For agenda/schedule information, contact Annie Toledo at 503.813.7565 or annie.toledo@oregonmetro.gov

Metro's nondiscrimination notice

Metro respects civil rights. Metro fully complies with Title VI of the Civil Rights Act of 1964 that bans discrimination on the basis of race, color or national origin. For more information on Metro's civil rights program, or to obtain a Title VI complaint form, visit <u>www.oregonmetro.gov/civilrights</u> or call 503-797-1536.

Metro provides services or accommodations upon request to persons with disabilities and people who need an interpreter at public meetings.

All Metro meetings are wheelchair accessible. If you need a sign language interpreter, communication aid or language assistance, call 503-797-1536 or TDD/TTY 503-797-1804 (8 a.m. to 5 p.m. weekdays) 7 business days in advance of the meeting to accommodate your request. For up-to-date public transportation information, visit TriMet's website at www.trimet.org

Meeting minutes



Smith and Bybee Advisory Committee

November 19, 2019

Committee members in attendance

Troy Clark	Audubon Society of Portland (Chair)
Carrie Butler	Port of Portland (Vice Chair)
Matthew Lee	Columbia Slough Watershed Council
Emily Roth	Friends of Smith & Bybee Lakes
Jennifer Devlin	City of Portland, Bureau of Environmental Services
Jonathan Soll	Metro, Parks and Nature
Patt Opdyke	North Portland Neighbors
Bill Briggs	Oil Re-Refining Company (ORRCO)
Jen Levy	St. Johns Neighborhood Association
Others in attendance	
	Metro, Parks and Nature
	Lois D. Cohen Associates
	,

Committee members not in attendance

Eric Tonsager	Oregon Bass and Panfish Club
Pat Jewett	40-Mile Loop Land Trust

WELCOME

The September 2019 minutes were approved.

SMITH AND BYBEE PLANNING PROJECTS UPDATES

Allan Schmidt of Metro Parks and Nature gave updates regarding the Columbia Blvd. Bridge and St. Johns Prairie Trail projects. His presentation included slides of demographic statistics which outlined that these developments will provide access to nature to a diverse community. *Attachment 1*.

Columbia Blvd. Bridge

Currently in Phase 1. The layout alternatives are identified in the context map included in the attached slideshow. The bridge design will look similar to the bridge that connects Pier Park and Chimney Park.

Since the project isn't starting with a blank canvas, the public process for this will be different. Allan handed out questions to the committee to help the team understand public expectations about the project. *Attachment 2*. There is an open house scheduled for December 14, 2019 at Chimney Park. There was a recommendation to move the open house to a more central location in St. Johns to make it accessible to a larger audience. The community center and James John Elementary were recommended locations.

Some of the committee's concerns are listed below:

- Parking, lack of
 - \circ ~ Since this is a federally funded project, parking was not taken into consideration.
 - \circ $\,$ People in the community are heavy car users.
 - A committee member rebutted that adding more impervious surfaces to an already cement-dominated landscape isn't ideal for the environment.
- Safety
 - o Lighting
 - Federally funded projects like this have to be open 24 hours.
 - Proximity of trail to busy road in one of the alignments is a concern.
- Maintaining current infrastructure in the park, such as a water source for dogs.
- Moderate grading for accessibility—citing both ADA and recreation reasons.

St. Johns Prairie Trail

The committee highlighted some concerns they have for this project:

- Lighting
 - However, since this project is funded by Metro, a vehicle gate will mostly likely be installed—closing the site in the evenings.
- Dogs
- Parking
 - Especially for potential boat launch.
- Nesting turtles and wildlife passage
 - There are nesting turtles near the proposed trail alignment. This needs to be taken into account during the planning process.
 - Metro scientists assigned to the project will coordinate to make sure that there is adequate wildlife passage and space available for turtle crossing.

DREILING PROPERTY

The James Dreiling ¼ Interest was finally acquired. Stabilization work is in progress, improving habitat by removal of invasive species and installation of native plants. Because it is stabilization work, bond funds can be used for the work on the so-called Dreiling property. The last piece of property within the core Smith and Bybee Boundary still to be protected is owned by Bennet Broadcasting. Despite some promising negotiations in the past, no deal has been crafted to allow for purchase of property rights or to allow for habitat restoration by Metro.

WAPATO VIEW DISCUSSION

The demolition permit is valid until March, and the demolition contract is in place. A Harsch representative mentioned that it may be 2 to 4 weeks before they get started on the work. There was discussion by the group about a loophole that the Portland City Council recently voted to close which had allowed commercial and industrial properties to be exempt from the requirement of preserving at least a third of the existing trees. It is presumed that this decision will have no effect on Harsch's permit since it was approved prior to the code change. Troy will keep in contact with Harsch to see if they can provide updates at the January or March meeting.

CONSERVATION PROJECTS UPDATE

- Phases 1 and 2 of the St. Johns Prairie are underway. Phase 3 has been started and further restoration work has been planned along the future trail and overlook. Phase 4 has not yet begun; there will be funding issues with that portion. We anticipate applying for an OWEB grant before launching phase 4.
- The Dreiling property is currently in stabilization.
- The first year of Ludwigia research project has been completed and Jonathan will share the research results when they are available.

ACTION ITEMS

- Answer Columbia Blvd. Bridge project public expectations questions; send to Allan Schmidt.
- Troy to coordinate with Harsch regarding attending a January or March 2020 meeting and providing updates on the project.
- Follow up with Metro leadership regarding the Fund balance recommendation now that the bond has passed.

GOALS AND NEXT MEETING AGENDA

- Revisit the CNRP.
- Harsch to potentially visit at the next meeting.
- Jonathan to provide draft budget for FY21; status report of habitat and goals.
- Allan to present on Columbia Blvd. Bridge and St. Johns Prairie Trail updates
- Potentially move bird monitoring presentation from January to March to accommodate aforementioned agenda items.

Meeting adjourned at 7:15 p.m.



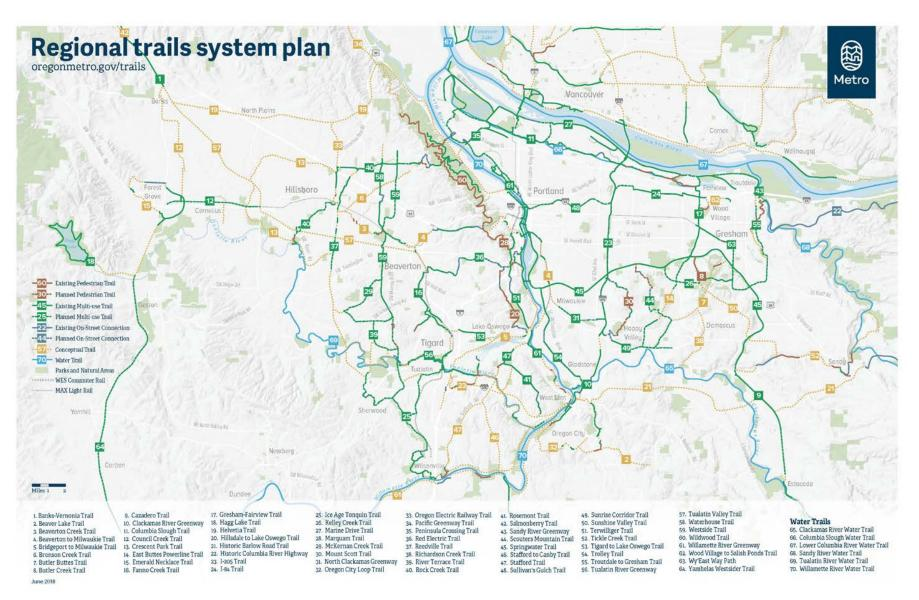
Columbia Blvd Bridge & St. Johns Prairie Trail PROJECT UPDATE

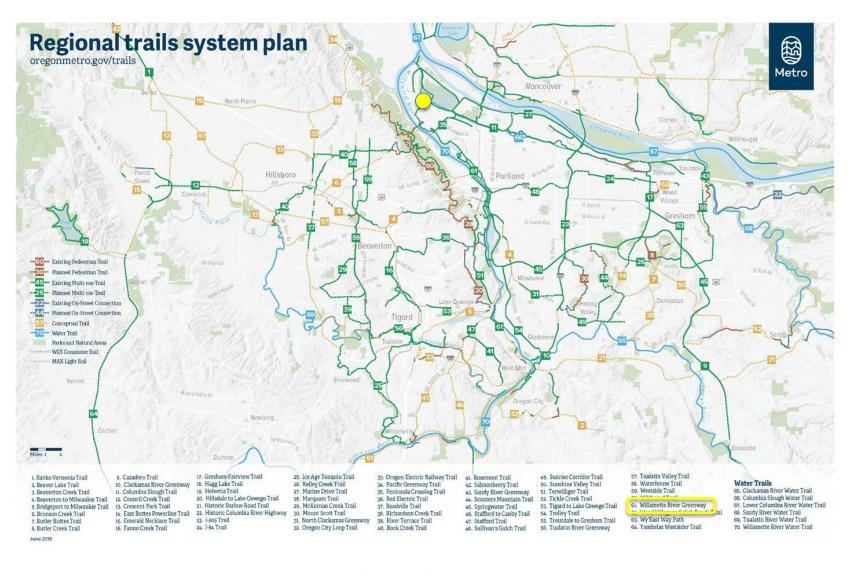
Tuesday, Nov. 19, 2019











8. Butler Creek Trail June 2018

16. Fanno Creek Trail

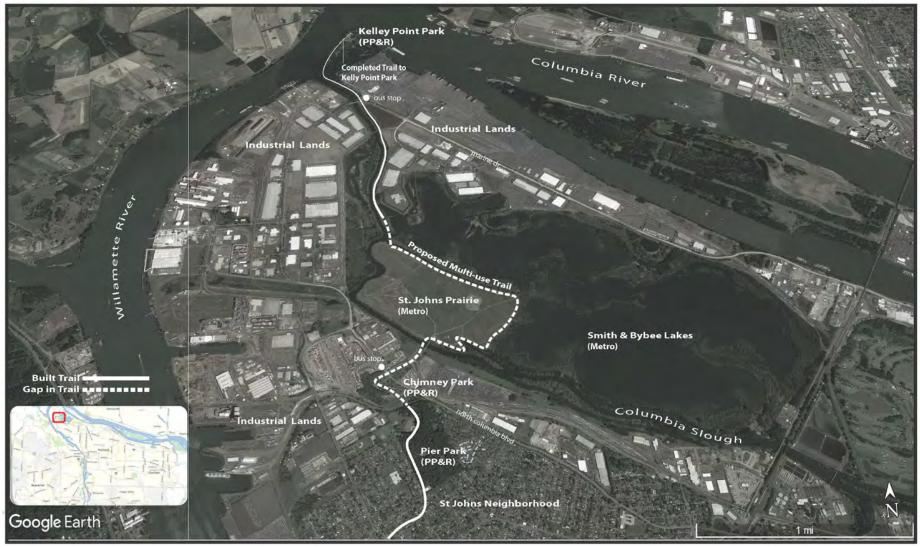
Treek Trail 24. 1-84 Trail

32. Oregon City Loop Trail 40. Rock Creek Trail

48. Sullivan's Gulch Trail 56. Tualatin River Greenway

eenway 64. Yamhelas Westsider Trail

70. Willamette River Water Trail





North Portland Greenway COLUMBIA BLVD. BRIDGE & TRAIL

Greenway Gap Context Map



Area Demographics

Age Distribution

Under 5 (8%, 1079)5 to 17 (15%, 1918)18 to 21 (9%, 1139)22 to 39 (30%, 3727)40 to 64 (27%, 3416)65 and over (7%, 928)

Household Types

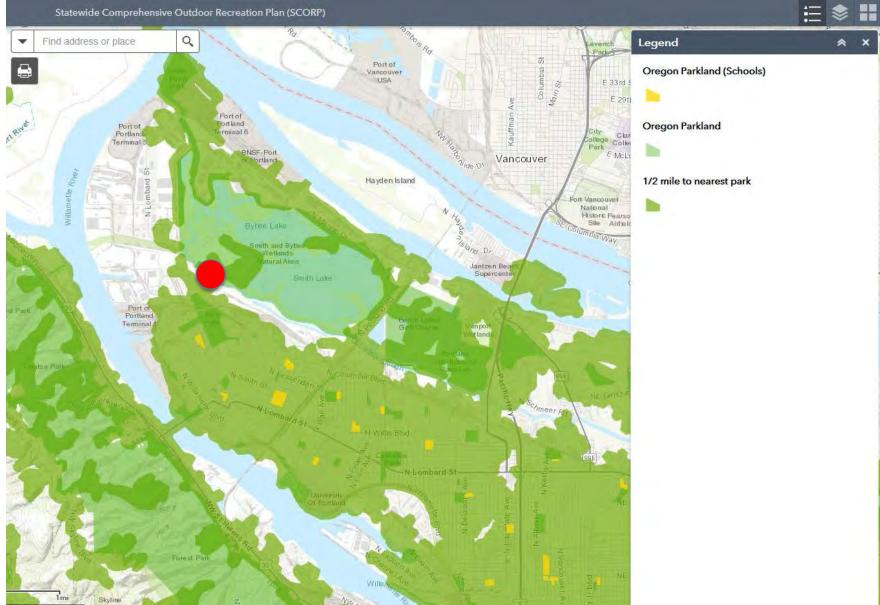
Families w/ Children (20%, 780) Families w/o Children (44%, 1728) Female w/o Male (19%, 748)Male w/o Female (7%) One-Person Male (2%, 99)One-Person Female (5%, 229)

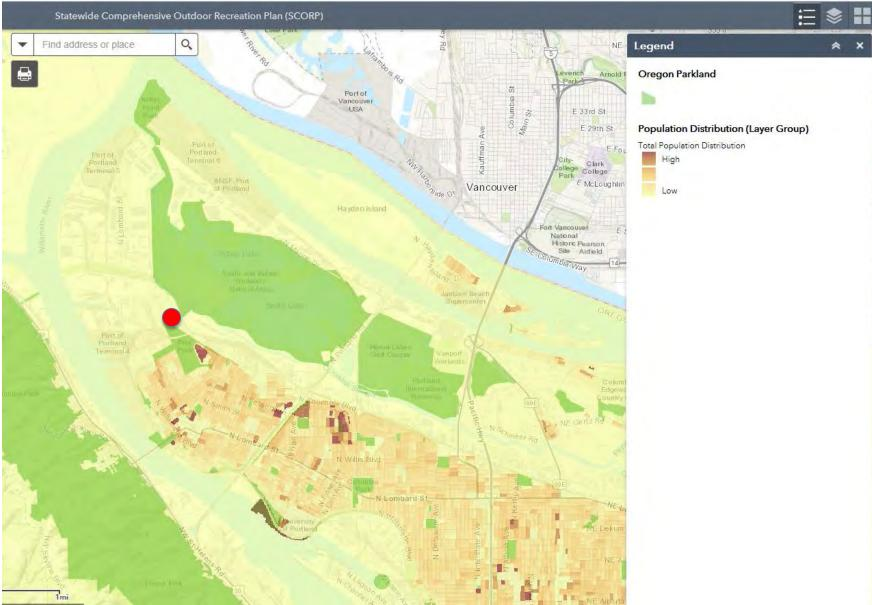
Race Distribution

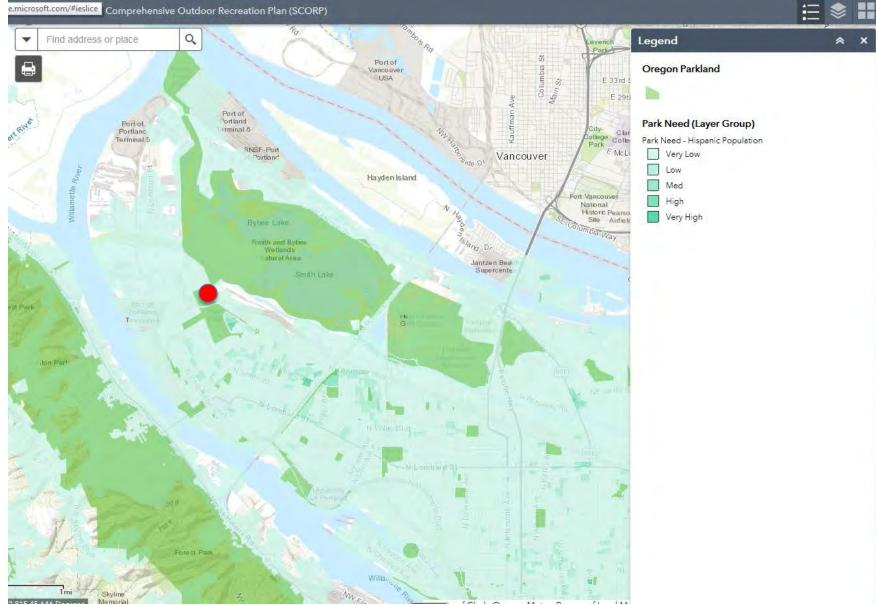
White (64%, 8456)Black (11%, 1514)Native American, Alaskan (4%, 609)Native Islander (1%, 237)Asian (5%, 722)Hispanic (20%, 2660)Other (12%, 1644)

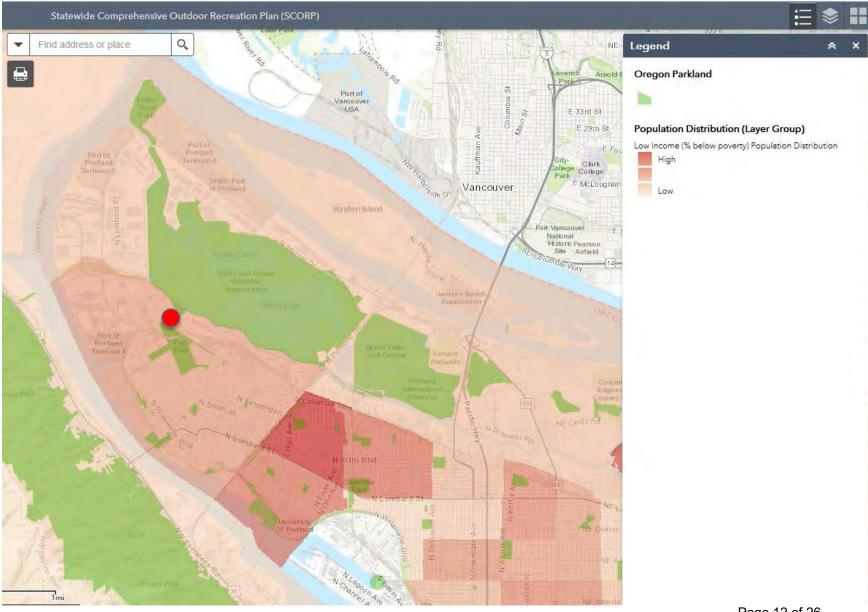
From this information we know that there is an opportunity to engage families with children and youth (30% of population is under 21 yrs.). Also, more than 20% of the community identifies as Hispanic with a total of 36% identifying as a race other than white. This is supported by PPS data for James John Elementary School. 36% of students identify as White, 26% are English Language Learners and 59% are counted as historically underserved.

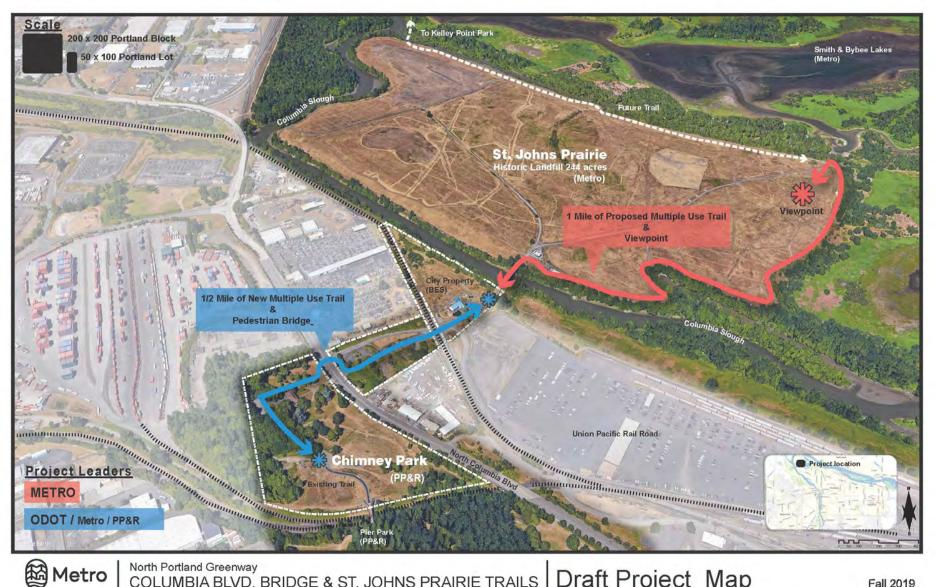
(Data from PPS, ACS and Metro)











North Portland Greenway COLUMBIA BLVD. BRIDGE & ST. JOHNS PRAIRIE TRAILS Draft Project Map


Fall 2019



North Portland Greenway COLUMBIA BLVD. BIKE AND PEDESTRIAN BRIDGE

Context Map

June 2018





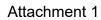
North Portland Greenway COLUMBIA BLVD. BRIDGE

Bridge & Trail Project Profile

June 2018

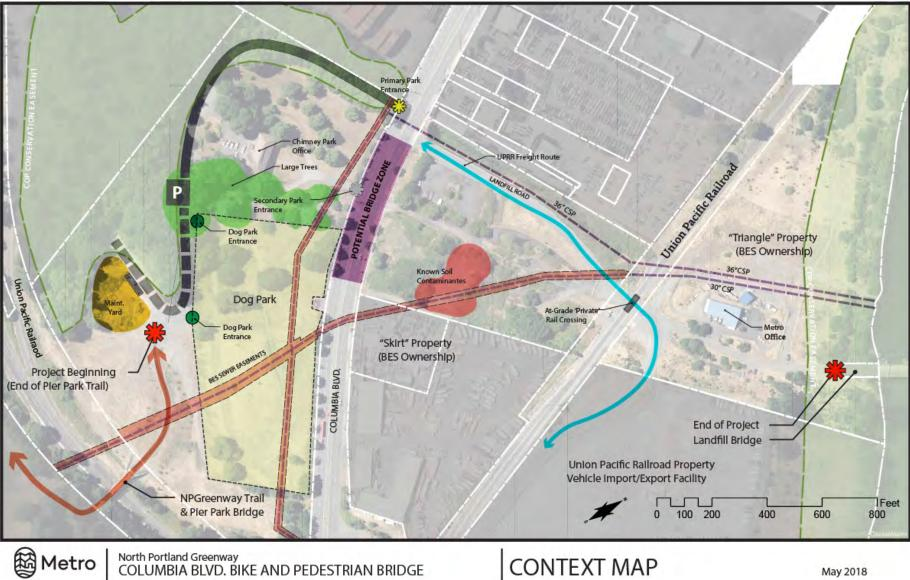
Page 15 of 26





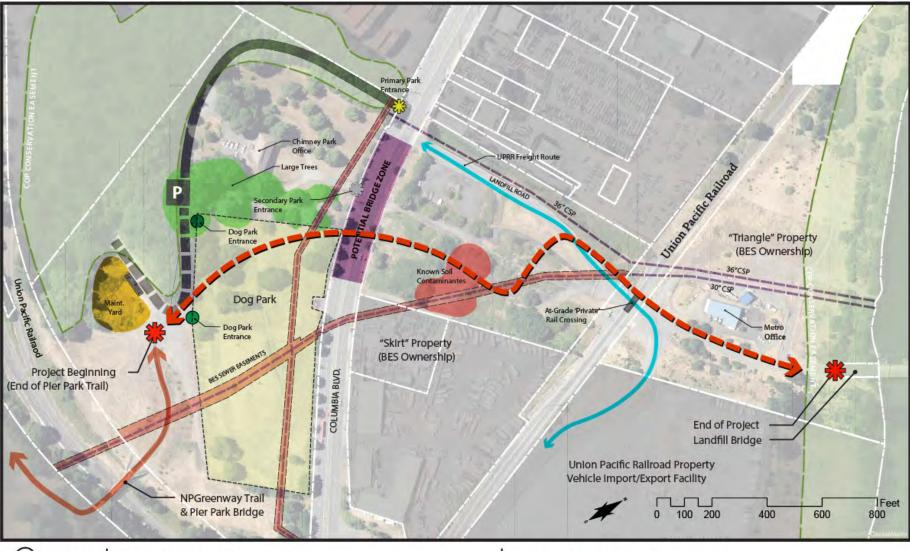


Page 17 of 26



A Metro North Portland Greenway COLUMBIA BLVD. BIKE AND PEDESTRIAN BRIDGE

May 2018

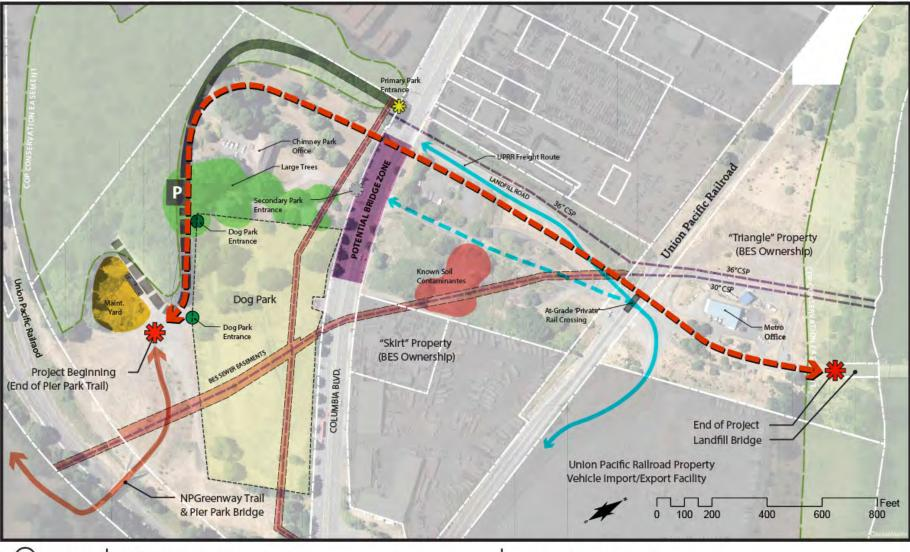


Metro North Portland Greenway COLUMBIA BLVD. BIKE AND PEDESTRIAN BRIDGE

Possible Alignment #1

May 2018

Page 19 of 26

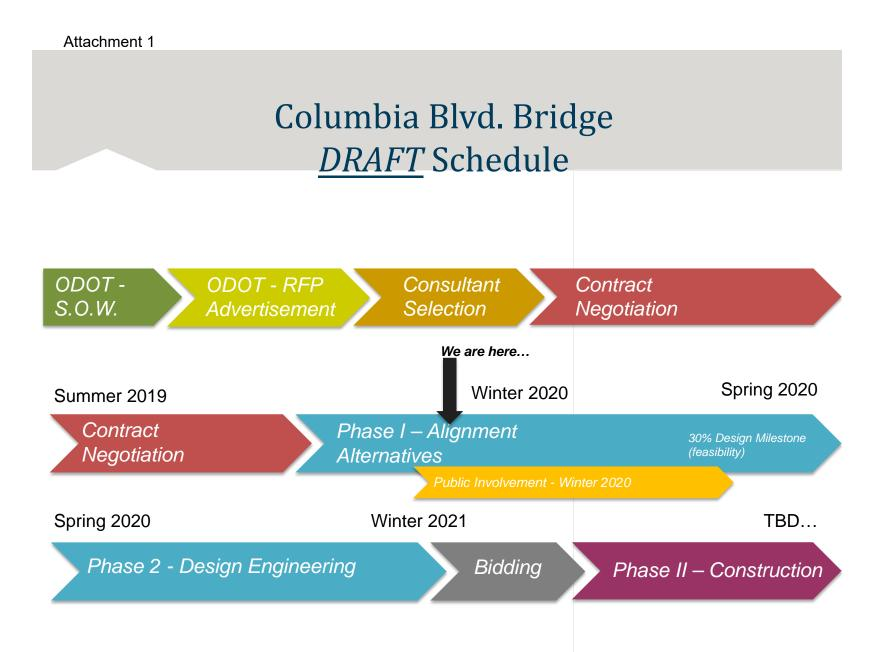


Metro North Portland Greenway COLUMBIA BLVD. BIKE AND PEDESTRIAN BRIDGE

Possible Alignment #2

May 2018

Page 20 of 26



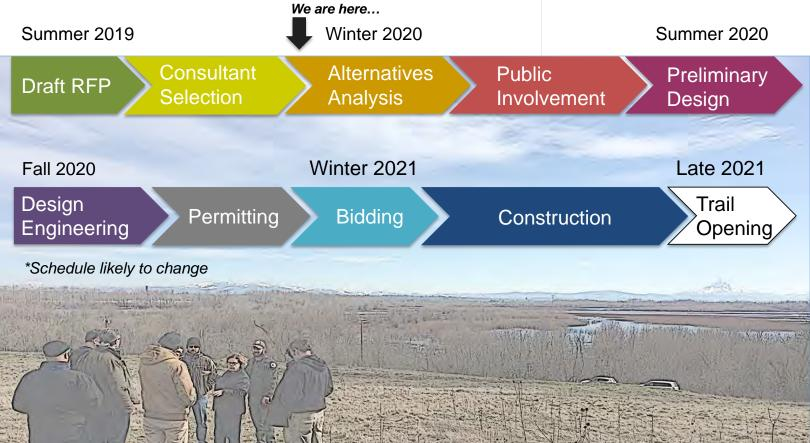
St. Johns Prairie Trail

- Project planning, design and construction to be a "staggered" with Columbia Blvd. Bridge (CBB) project coming after SJP Design and build.
- SJP Phase 1 design & build trail from landfill bridge to viewpoint & 10% design of N. Slough Bridge
- SJP Phase 2 Trail & N. Slough Bridge (NPGreenway eligible for Metro Bond)



Page 23 of 26

St. Johns Trail Prairie DRAFT Schedule



Page 24 of 26



Bridge Over Columbia Blvd Stakeholder Interview

1. Tell us about your organization and your interest and involvement in the Bridge?

2. Do you have any expectations for the bridge? What are your assumptions?

3. Do you have an expectation in the role you would play in this process?

4. We anticipate that there may be significant impacts to the park in order to build this bridge (construction and staging, tree removal, access to the park and off-leash area etc. – we cannot predict everything, but know there will be impacts) – do you have advice for us on how to proceed?

5. What else do we need to know? What questions are we not asking? Who else should we talk to?

6. Thank you for your time, if you have further questions or comments please contact Elizabeth Kennedy-Wong at <u>elizabeth.kennedy-wong@portlandoregon.gov</u> or 503-823-5113

Bridge Over Columbia Blvd Stakeholder Interviews Questions and tracking

Stakeholder Group:

Date:

Attendees:

Staff Presenter:

Notetaker:

Contact Person and Information for follow-up:

- 1. Tell us about your organization and your interest and involvement in the Bridge?
- 2. Do you have any expectations for the bridge? What are your assumptions?
- 3. Do you have an expectation in the role you would play in this process?
- 4. We anticipate that there may be significant impacts to the park in order to build this bridge (construction and staging, tree removal, access to the park and off-leash area etc. – we cannot predict everything, but know there will be impacts) – do you have advice for us on how to proceed?
- 5. What else do we need to know? What questions are we not asking? Who else should we talk to?
- 6. Thank you for your time, if you have further questions or comments please contact Elizabeth Kennedy-Wong at <u>elizabeth.kennedy-wong@portlandoregon.gov</u> or 503-823-5113