Appendix A: Public Comment Notices and Invitation to Participate

Step 2 2028-30 Regional Flexible Funds.

May 2025



Metro News





Public notice: Opportunity to comment on transportation projects submitted for the 2028-30 Regional Flexible Funding Allocation process

March 26, 2025 11:59 a.m.

Share your feedback on transportation projects seeking federal funding to invest in roadways and trails and make it easier and safer to walk, bike and use transit. Comment now through Wednesday, April 30.

From safer sidewalks and bikeways to trails and road crossings, you can help decision-makers choose the projects that will receive money through the Regional Flexible Funding Allocation (RFFA).

Regional flexible funds are federal dollars that can be used for a wide range of transportation projects across the Metro region. These funds represent just a small piece – less than five percent – of the region's total funding but help address crucial gaps and long-awaited fixes.

There are two separate opportunities to provide feedback on the different parts of the 2028-30 Regional Flexible Fund Allocation.

New bond proposal

As part of RFFA Step 1A.1, Metro is seeking input on a bond that would help fund regionally significant transit projects proposed by cities, counties and transit providers throughout the Metro region. Decision-makers are considering awarding up to \$88.5 million dollars to five proposed projects across Clackamas, Multnomah and Washington counties.

Learn more about the new project bond \longrightarrow

Step 2

With each regional flexible funds cycle, cities, counties and other transportation providers across the region submit applications for community transportation projects to compete for limited funds available in Step 2. There are 24 projects requesting funding to improve trails,

Public notice: Opportunity to comment on transportation projects submitted for the 2028-30 Regional Flexible Funding Allocation pr...

sidewalks and roadways in communities across the region. There is an estimate of up to \$42 million available. Your input is valuable in selecting projects for these highly competitive funds.

How to comment

Let decision makers know what you think about the proposed bond and local projects. The public comment period is open now through April 30, 2025.

There are a variety of opportunities for comment:

- **Take surveys** for both the transit-focused Step 1A.1 bond and the local transportation projects competing for Step 2 flexible funds
 - Step 1.A1 bond survey
 - Step 2 survey in English and Spanish
- **Email** transportation@oregonmetro.gov
- Mail to Transportation Planning, 600 NE Grand Ave., Portland, OR, 97232
- Call 503-797-1757 or TDD 503-797-1850
- **Provide public testimony** in the presence of decision-makers at the Joint Policy Advisory Committee on Transportation meeting on Thursday, April 17.

Your input will be considered by decision makers alongside technical evaluations and regional and federal policies.

Learn more about regional flexible funds —

RELATED STORIES



Implementing the Regional Transportation Plan: an update on ongoing projects





Metro News





Public hearing notice: Comment on the 2028-30 Regional Flexible Funding Allocation process at JPACT

April 16, 2025 11:35 a.m.

Join the Joint Policy Advisory Committee on Transportation (JPACT) meeting on Thursday, April 17th to share your feedback on transportation projects seeking federal funding. Projects will invest in roadways and trails and make it easier and safer to walk, bike and use transit.

From safer sidewalks and bikeways to trails and road crossings, you can help decision-makers choose the projects that will receive money through the Regional Flexible Funding Allocation (RFFA).

Regional flexible funds are federal dollars that can be used for a wide range of transportation projects across the Metro region. These funds represent just a small piece – less than five percent – of the region's total funding but help address crucial gaps and long-awaited fixes.

Public comment open until April 30th

The 2028-30 RFFA public comment period is open now until Wednesday, April 30. There are two separate opportunities to provide feedback on the different parts of the 2028-30 Regional Flexible Fund Allocation.

New bond proposal

As part of RFFA Step 1A.1, Metro is seeking input on a bond that would help fund regionally significant transit projects proposed by cities, counties and transit providers throughout the Metro region. Decision-makers are considering awarding up to \$88.5 million dollars to five proposed projects across Clackamas, Multnomah and Washington counties.

Learn more about the new project bond

Step 2

Public hearing notice: Comment on the 2028-30 Regional Flexible Funding Allocation process at JPACT | Metro

With each regional flexible funds cycle, cities, counties and other transportation providers across the region submit applications for community transportation projects to compete for limited funds available in Step 2. There are 24 projects requesting funding to improve trails, sidewalks and roadways in communities across the region. There is an estimate of up to \$42 million available. Your input is valuable in selecting projects for these highly competitive funds.

Learn more about the proposed projects

Share your comments at JPACT

The Joint Policy Advisory Committee on Transportation (JPACT) will hear tesitmony at their virtual meeting on Thursday, April 17. Share your thoughts on the proposed bond and local projects in the presence of decision makers.

Public testimony is anticipated to begin at 7:50 a.m. You are encouraged to sign up to speak in advance.

April 17 JPACT meeting details \longrightarrow

How to give testimony \longrightarrow

Other ways to comment

There are a variety of opportunities for comment until Wednesday, April 30:

- **Take surveys** for both the transit-focused Step 1A.1 bond and the local transportation projects competing for Step 2 flexible funds
 - Step 1.A1 bond survey
 - Step 2 survey in English and Spanish
- **Email** transportation@oregonmetro.gov
- Mail to Transportation Planning, 600 NE Grand Ave., Portland, OR, 97232
- **Call** 503-797-1757 or TDD 503-797-1850

Your input will be considered by decision makers alongside technical evaluations and regional and federal policies.

Learn more about regional flexible funds \longrightarrow

RELATED STORIES



Please weigh in on which roads, transit, sidewalks and trails projects you support! Metro is considering funding 24 projects throughout the community.

Survey available in English: https://bit.ly/4jbDzDZ or Spanish: https://bit.ly/3QZrCp6.

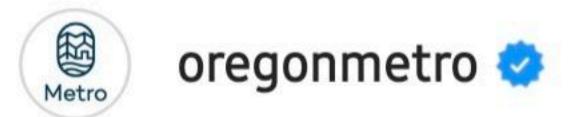
We want to hear from you!

Metro is considering funding 24 projects that improve roads, transit, sidewalks and trails.

Which projects do you support? Metro les invita a responder una encuesta para dar su opinión.

> Por favor díganos cuales de los 24 proyectos usted favorece más para financiación.





We want to hear from you!

Metro is considering funding 24 projects that improve roads,

•

1/2



transit, sidewalks and trails.

Which projects do you support?

Ø 30 Q 2 ₹ 10

 \square

oregonmetro Mapsile Please weigh in on which roads, transit, sidewalks and trails projects you support!

Metro is considering funding 24 projects throughout the community, with up to \$42 million available in funding. Survey available in English or Spanish via the link in bio. less From Steph...

Robert Spurlock, AICP | Metro | Regional Trails Planner503-896-1700 | oregonmetro.gov/trailsMy gender pronouns: he, him, his | Schedule: 8:30 a.m. to 5 p.m. Monday to Friday

CAUTION: This email originated from an **External source**. Do not open links or attachments unless you know the content is safe.

Hi All,

There are a number of regional trails projects competing along with other on-street projects in the current Regional Flexible Funds cycle. **JPACT will be accepting public testimony at the April 17th meeting, and the public comment period is open through April 30th.**

Dear Portland metro area trails supporters,

The online public comment for the 2028-2030 Regional Flexible Fund Allocation is open to receive community input through April 30th, 2025. The public comment period provides the opportunity to provide feedback on both the Regional Flexible Fund bond proposal and the competitive Step 2 applications. In addition to the online options for comment, community members and interested parties can provide public testimony before decision-makers at the <u>April 17th</u> meeting of the Joint Policy Advisory Committee on Transportation (JPACT).

With each Regional Flexible Funds cycle, cities, counties and other transportation providers across the region submit applications for community transportation projects to compete for limited funds available in Step 2. For the 2028-2030 cycle, there are 24 projects requesting a total of \$140 million in Regional Flexible Funds to improve trails, sidewalks and roadways in communities across the region. There is an estimate of up to \$42 million available. To comment on individual project applications, please visit the <u>Step 2</u> website and navigate to the <u>dynamic mapping tool</u> to search for projects in your area.

We encourage you to share these commenting opportunities with your networks. For more information on the bond proposal, Step 2, or details on how to comment at the April 17th JPACT meeting, please visit the <u>Regional Flexible Fund webpage</u>.

Steph Noll Coalition Director she/her 503-290-4569

?

https://www.oregontrailscoalition.org/ Oregon Trails Coalition P.O. Box 14814 Portland, Oregon 97293

https://www.instagram.com/ortrailscoalition/ https://www.facebook.com/oregontrailscoalition/

From:	Ramona Perrault
То:	Ramona Perrault
Subject:	2028-2030 Regional Flexible Fund Public Comment
Date:	Thursday, March 27, 2025 10:36:39 AM

Dear Joint Policy Advisory Committee on Transportation (JPACT) members, alternates and interested parties:

The online public comment for the 2028-2030 Regional Flexible Fund Allocation is open to receive community input through April 30th, 2025. The public comment period provides the opportunity to provide feedback on both the Regional Flexible Fund bond proposal and the competitive Step 2 applications. In addition to the online options for comment, community members and interested parties can provide public testimony before decision-makers at the <u>April 17th</u> meeting of the Joint Policy Advisory Committee on Transportation (JPACT).

Bond Proposal

Metro seeks input on a bond proposal that would provide up to \$88.5 million dollars to five regionally significant transit projects proposed by cities and counties throughout the Metro region. To learn more and comment on the bond proposal, please visit Metro's <u>online open house</u>.

Step 2

With each Regional Flexible Funds cycle, cities, counties, and other transportation providers across the region submit applications for community transportation projects to compete for limited funds available in Step 2. For the 2028-2030 cycle, there are 24 projects requesting a total of \$140 million in Regional Flexible Funds to improve trails, sidewalks, and roadways in communities across the region. There is an estimate of up to \$42 million available. To comment on individual project applications, please visit the <u>Step 2</u> website and navigate to the <u>dynamic mapping tool</u> to search for projects in your area.

In closing, we encourage you to share these commenting opportunities with your networks. For more information on the bond proposal, Step 2, or details on how to comment at the April 17th JPACT meeting, please visit the <u>Regional Flexible Fund webpage</u>. Thank you.

Ramona Perrault Committee Legislative Advisor Metro 600 NE Grand Avenue Portland, OR 97232-2736 503-780-4264 www.oregonmetro.gov

Metro | Making a great place

Dear MPAC members, alternates and interested parties:

The online public comment for the 2028-2030 Regional Flexible Fund Allocation is open to receive community input through April 30th, 2025. The public comment period provides the opportunity to provide feedback on both the Regional Flexible Fund bond proposal and the competitive Step 2 applications.

In addition to the online options for comment, community members and interested parties can provide public testimony before decision-makers at the <u>April 17th</u> meeting of the Joint Policy Advisory Committee on Transportation (JPACT).

Bond Proposal

Metro seeks input on a bond proposal that would provide up to \$88.5 million dollars to five regionally significant transit projects proposed by cities and counties throughout the Metro region. To learn more and comment on the bond proposal, please visit Metro's <u>online open house</u>.

Step 2

With each Regional Flexible Funds cycle, cities, counties and other transportation providers across the region submit applications for community transportation projects to compete for limited funds available in Step 2. For the 2028-2030 cycle, there are 24 projects requesting a total of \$140 million in Regional Flexible Funds to improve trails, sidewalks and roadways in communities across the region. There is an estimate of up to \$42 million available. To comment on individual project applications, please visit the <u>Step 2</u> website and navigate to the <u>dynamic mapping tool</u> to search for projects in your area.

In closing, we encourage you to share these commenting opportunities with your networks. For more information on the bond proposal, Step 2, or details on how to comment at the April 17th JPACT meeting, please visit the <u>Regional Flexible Fund webpage</u>. Thank you.

Ramona Perrault Committee Legislative Advisor Metro 600 NE Grand Avenue Portland, OR 97232-2736 503-780-4264 www.oregonmetro.gov Dear Metro Technical Advisory (MTAC) members, alternates and interested parties,

The online public comment for the 2028-2030 Regional Flexible Fund Allocation is open to receive community input through April 30th, 2025. The public comment period provides the opportunity to provide feedback on both the Regional Flexible Fund bond proposal and the competitive Step 2 applications.

In addition to the online options for comment, community members and interested parties can provide public testimony before decision-makers at the <u>April 17th</u> meeting of the Joint Policy Advisory Committee on Transportation (JPACT).

Bond Proposal

Metro seeks input on a bond proposal that would provide up to \$88.5 million dollars to five regionally significant transit projects proposed by cities and counties throughout the Metro region. To learn more and comment on the bond proposal, please visit Metro's <u>online open house</u>.

<u>Step 2</u>

With each Regional Flexible Funds cycle, cities, counties and other transportation providers across the region submit applications for community transportation projects to compete for limited funds available in Step 2. For the 2028-2030 cycle, there are 24 projects requesting a total of \$140 million in Regional Flexible Funds to improve trails, sidewalks and roadways in communities across the region. There is an estimate of up to \$42 million available. To comment on individual project applications, please visit the <u>Step 2</u> website and navigate to the <u>dynamic mapping tool</u> to search for projects in your area.

In closing, we encourage you to share these commenting opportunities with your networks. For more information on the bond proposal, Step 2, or details on how to comment at the April 17th JPACT meeting, please visit the <u>Regional Flexible Fund webpage</u>.

Thank you.

Sent on behalf of Grace Cho, Principal Transportation Planner, Metro

Miriam Hanes (she/they) Program Assistant, Urban Policy & Development Metro | oregonmetro.gov 600 NE Grand Avenue, Portland, OR 97232 desk: 503.797.1562, mobile: 971.378.3010 Dear Transportation Policy Alternatives Committee (TPAC) members, alternates and interested parties:

The online public comment for the 2028-2030 Regional Flexible Fund Allocation is open to receive community input through April 30th, 2025. The public comment period provides the opportunity to provide feedback on both the Regional Flexible Fund bond proposal and the competitive Step 2 applications.

In addition to the online options for comment, community members and interested parties can provide public testimony before decision-makers at the <u>April 17th</u> meeting of the Joint Policy Advisory Committee on Transportation (JPACT).

<u>Bond Proposal</u>

Metro seeks input on a bond proposal that would provide up to \$88.5 million dollars to five regionally significant transit projects proposed by cities and counties throughout the Metro region. To learn more and comment on the bond proposal, please visit Metro's <u>online open house</u>.

Step 2

With each Regional Flexible Funds cycle, cities, counties and other transportation providers across the region submit applications for community transportation projects to compete for limited funds available in Step 2. For the 2028-2030 cycle, there are 24 projects requesting a total of \$140 million in Regional Flexible Funds to improve trails, sidewalks and roadways in communities across the region. There is an estimate of up to \$42 million available. To comment on individual project applications, please visit the <u>Step 2</u> website and navigate to the <u>dynamic mapping tool</u> to search for projects in your area.

In closing, we encourage you to share these commenting opportunities with your networks. For more information on the bond proposal, Step 2, or details on how to comment at the April 17th JPACT meeting, please visit the <u>Regional Flexible Fund webpage</u>. Thank you.

Sent on behalf of Grace Cho

Dorian Campbell She/They RTP Program Assistant Metro | oregonmetro.gov 600 NE Grand Ave.

Appendix B: Comment Received by Email

Public comments on proposed projects for Step 2 2028-30 Regional Flexible Funds.

May 2025

From:	Tim Mccarthy
То:	Trans System Accounts
Subject:	[External sender]Public comment on the 2028-30 Regional Flexible Funds Allocation
Date:	Monday, March 31, 2025 7:49:09 PM

CAUTION: This email originated from an External source. Do not open links or attachments unless you know the content is safe.

It is really sad to have horribly rough roads due to projects that dig up the new smooth pavement and replace it with garbage. The roads are so bad that it is destructive to our vehicles. I cannot believe that it is not possible to do a better job of replacing pavement Sent from my iPhone

From:	Jim Wygant
То:	Trans System Accounts
Subject:	[External sender]Burnside Bridge Replacement
Date:	Tuesday, April 8, 2025 1:37:20 PM

CAUTION: This email originated from an External source. Do not open links or attachments unless you know the content is safe.

I am responding to the request for public input about the proposed construction of a new Burnside Bridge. I grew up in Portland, and have seen a lot of changes, some of which I regard as unfortunate. The state engineer who designed the Marquam Bridge wanted to run an off-ramp to a proposed freeway that would replace Powell Blvd. Fortunately that plan for replacing Powell Blvd. occurred at a time when we did not assume that highway engineers knew best. The off-ramp to Powell was discarded.

We are now considering new construction to replace the Burnside Bridge across the Willamette River. It is regrettable that we are still trying to design around the Marquam Bridge and the ugly, slow-moving freeway snake that runs along the east side of the river. The consequence for the new bridge plan is that the bridge must be stretched to accommodate the freeway. This is not only ugly and expensive. It is ignores the facts that:

1) traffic now crawls across the Marquam Bridge and along the east side;

2) most of the drivers are headed for areas that they could reach faster by using the Fremont Bridge, but they don't know how to do that;

3) before committing to spending money on a new bridge, the re-routing of I-5 traffic to the Fremont Bridge would move traffic more effectively and remove the ugly nonsense along the east bank of the river. It reminds me that San Francisco had an ugly two-layer ramp along the bay that they could not decide to get rid off -- until an earthquake knocked it down.

I know this has been argued before, but you are planning new construction that is expensive and unnecessary. It will also cost a lot, achieve nothing in expediting traffic, defers to another generation a difficult decision, and preserves one of the ugliest developments in the history of Portland.

Jim Wygant 7505 SE Reed College Pl. Portland 97202

--

This email has been checked for viruses by Avast antivirus software. www.avast.com

From:	Joseph Stenger
To:	<u>RFFA</u>
Subject:	[External sender]Step 2. 82d Ave bicycle lane project
Date:	Friday, April 4, 2025 4:29:37 PM

CAUTION: This email originated from an **External source**. Do not open links or attachments unless you know the content is safe.

I tried several times to complete the survey questions on the 82d project, but the survey page won't accept the county name so I can't submit my response. Clearly glitchy. Here is what I want to say.

Rank 5/5

I live west of that area. I ride Prescott to the 205 multiuser trail but it does not feel safe! This project will be terrific.

Any project that makes it safer for cyclists and walkers will get people out of cars, make traffic flow quicker, reduce deaths and reduce tailpipe pollution.

Multnomah County.

From:Summer BeanlandTo:Summer BlackhorseSubject:FW: [External sender]Sunrise Gateway Corridor ProjectDate:Monday, April 14, 2025 2:44:56 PM

I think this might be for you.

Summer Beanland

Administrative Assistant Office of the COO My gender pronouns: she, her, hers.

Cell: 971-712-3792 Metro | <u>www.oregonmetro.gov</u>



From: Trans System Accounts <transportation@oregonmetro.gov>
Sent: Monday, April 14, 2025 2:35 PM
To: Summer Beanland <Summer.Beanland@oregonmetro.gov>
Cc: Trans System Accounts <transportation@oregonmetro.gov>
Subject: RE: [External sender]Sunrise Gateway Corridor Project

Looks like another RFFA comment below

From: Roger Hough <<u>rogerhough@houghteam.com</u>>
Sent: Monday, April 14, 2025 2:26 PM
To: Trans System Accounts <<u>transportation@oregonmetro.gov</u>>
Subject: [External sender]Sunrise Gateway Corridor Project

CAUTION: This email originated from an External source. Do not open links or attachments unless you know the content is safe.

As a longtime resident and real estate broker in the Happy Valley area, I'm writing to express my enthusiastic support for the Sunrise Gateway Corridor Project.

This is far more than just a transportation improvement — it's a visionary investment in the future of our region. The emphasis on placemaking, safe and accessible bike and pedestrian pathways, increased connectivity between neighborhoods, and thoughtfully planned green spaces will make a lasting, positive impact on both livability and economic opportunity in East Clackamas County.

Our community is growing rapidly, and with that comes the responsibility to grow smart. This project reflects a proactive approach to regional equity, safety, and sustainable infrastructure. It can reduce congestion, expand multimodal transit options, and support job creation — all while preserving the character and charm that makes Happy Valley such a desirable place to live and work.

I strongly encourage your continued investment in this initiative and urge approval of the funding to move the next phase of design forward. This is the kind of bold, thoughtful planning our community needs — and deserves.

Thank you for considering this important step forward for our region.

Warm regards,

Roger Hough Principal Broker

Roger Hough, Principal Broker with The Hough Team

Better Homes & Gardens Realty Partners, 12550 SE 93rd Ave, #120 Clackamas 97015

M 503.516.5688 | O 503.698.6600 | RogerHough@HoughTeam.com | www.HoughTeam.com

Licensed in Oregon and Washington

From:	Rose Causey
To:	Trans System Accounts
Subject:	[External sender]Sunrise Gateway Corridor project
Date:	Monday, April 14, 2025 4:52:16 PM

CAUTION: This email originated from an **External source**. Do not open links or attachments unless you know the content is safe.

Re: Sunrise Gateway Corridor Project

I am in favor of improvements to Hwy 212, and I believe that it is urgently needed. It is a popular highway in Clackamas County which connects from I-205 out east into the country north of Carver all the way past Boring into Sandy. Traffic is quite backed up during rush hours am and PM from I-205 to Damascus. It is difficult to turn onto from side streets. There should be improved lighting and some room in the center with left turn lanes in it. Also, some sort of raised dividers to help prevent traffic collisions. There has been loss of life on Highway 212 over the past few years due to head on collisions. A bike path or sidewalk on the south side would be helpful. Dividers of some sort would be good between left turn lanes between intersections.

Thank you for listening to concerned citizens of Oregon Rose Causey

From:	Prad Shah
То:	Trans System Accounts
Subject:	[External sender]Sunrise Gateway Corridor/Highway 212 Project
Date:	Monday, April 14, 2025 8:57:49 PM

CAUTION: This email originated from an **External source**. Do not open links or attachments unless you know the content is safe.

I live in the Happy Valley area and enjoy the area very much. Schools, Park walking trails throughout the area. The Sunrise corridor/Highway offers a unique opportunity for development that would add a unique charm to the area, with some residences, some community activity centers and walking trails. Presence of Adrien C. Nelson high school presence offers a real livable community to the area.

I whole heartedly support the critical funding for the Sunrise Gateway corridor/Highway project.

Sincerely,

Prad Shah

Hi Summer and Georgia!

This comment came into our general transportation in-box.

Thanks,

Jess

Jessica Martin

Administrative Supervisor Planning and Development

Metro oregonmetro.gov
600 NE Grand Ave.
Portland, OR 97232-2736
503-797-1918

From: Michael Eddy <mikeeddy1@gmail.com>
Sent: Monday, April 14, 2025 12:57 PM
To: Trans System Accounts <transportation@oregonmetro.gov>
Subject: [External sender]Support for the Sunrise Gateway Corridor funding

CAUTION: This email originated from an **External source**. Do not open links or attachments unless you know the content is safe.

JPACT and Metro Transportation,

I am submitting this in support of the Sunrise Corridor Gateway project, as it increases multimodal transportation options, helps create more jobs in the area, and protects and enhances the existing neighborhoods in the region.

As a former long-time resident of Clackamas County (just above the corridor), I saw firsthand how the area grew, yet struggled to improve as financial inputs were always constrained. It was always disappointing that there were no easy access points to the Clackamas River, very few parks and greenspaces and serious congestion. I am heartened to think that this funding may be the jumping off point to some great improvements for the region.

I hope that this is just the first investment to improve the region.

Thank you for your consideration.

Mike Eddy

From:	Shrestha, Bandana
То:	Trans System Accounts
Cc:	Triplett, Stacey; brett@hvhikers.com; JStasny@clackamas.us
Subject:	[External sender]Support of the Sunrise Gateway Corridor, Highway 212
Date:	Monday, April 14, 2025 6:18:39 PM
Attachments:	image001.png

CAUTION: This email originated from an **External source**. Do not open links or attachments unless you know the content is safe.

Dear Metro Transportation Team,

As a resident of Clackamas County who lives adjacent to and uses the Sunrise Gateway Corridor in my everyday life and as the State Director for AARP Oregon, I am writing to strongly encourage Metro to invest in the Sunrise Gateway Corridor/Highway 212. This investment is crucial for enhancing the safety and accessibility of the corridor for all modes of transportation. Furthermore, it will improve access to jobs, neighborhoods, transit options, and parks and open spaces for our region.

I had the privilege of serving on the Metro Local Investment Team for Get Moving 2020, where we heard from local residents, elected officials, and businesses and learned about the needs and opportunities for improving safety and transit access in the Sunrise Corridor. This experience brought home to me the importance of making strategic investments in this rapidly growing area.

The Sunrise Gateway Corridor is one fastest-growing areas in the metro region and is expected to continue growing with new homes, businesses, and residents. To support this growth and ensure that it is the right type of growth, it is essential to make critical investments to ensure this area remains a great place for people of all ages to live, work, and thrive. By investing in this corridor, Metro will support families, foster economic development, and help to create a community where people can age in place with the necessary transportation options, access to amenities and supportive environments that enhance quality of life.

Thank you for considering this important investment.

Sincerely,

Bandana

Bandana Shrestha State Director, AARP Oregon Resident of Clackamas

Bandana Shrestha बन्दना श्रेष्ठ

(she/her, how to<u>pronounce</u> my name)

State Director I AARP Oregon

1455 SW Broadway, Suite 1490 Portland, OR 97201 503-784-1789 (C) I 503-513-7368 (O) <u>bshrestha@aarp.org</u> <u>Book a meeting with me.</u>

CONNECT WITH US:

aarp.org/or|Facebook |Twitter |YouTube|Instagram|LinkedIn



Wise Friend. Fierce Defender. Ageism is prejudice against our own future selves. "Look closely at the present you are constructing. It should look like the future you are dreaming." Alice Walker



April 21, 2025

Metro Council President Lynn Peterson Metro Councilor Ashton Simpson Metro Councilor Christine Lewis Metro Councilor Gerritt Rosenthal Metro Councilor Juan Carlos González Metro Councilor Mary Nolan Metro Councilor Duncan Hwang

Metro Regional Center 600 NE Grand Avenue Portland, OR 97232-2736

RE: Comments on Metro's 2028-30 Regional Flexible Fund Step 1A.1 Draft Bond Allocation

Dear Metro Council President Peterson and Metro Councilors:

Thank you for the opportunity to provide feedback on the proposed 2028-30 Regional Flexible Fund Step 1A.1 Draft Bond Allocation. The City of Hillsboro supports the proposed bond as an opportunity to leverage federal and state funds, advance local and regional transit priorities, and support building projects that meet our community's urgent transportation needs.

I am grateful and pleased to see the bond proposal would invest in the Tualatin Valley (TV) Highway Safety and Transit Project — a collaborative multi-jurisdictional effort to make travel safer, enhance transit rider experience, and improve service speed and reliability along this well-traveled corridor. The TV Highway corridor supports one of the highest ridership bus lines in the region, while serving many communities of color, limited English proficiency speakers, and lower income communities. It is also a designated High Injury Corridor that desperately needs investments to improve safety.

The bond package demonstrates strong regional support to leverage significant federal, state and local funding. However, the draft bond allocation proposes \$28 million dollars for the TV Highway Safety and Transit Project instead of its requested \$30 million dollars. I appreciate that the proposed bond allocation strives to provide financial support to five regional projects. Still, I must emphasize the need for the full requested regional contribution amount for the TV Highway Safety and Transit Project.

Although the Oregon Department of Transportation (ODOT) could fill the \$2 million dollar deficit, the uncertainty of those funds introduces many risks for the TV Highway Safety and Transit Project in maintaining expected local funding contributions and in applying for federal funding.

Request: Revise the Metro proposal to include a full regional award amount of \$30 million dollars for the TV Highway Safety and Transit Project securing this project and our communities' future.

Thank you for consideration, and I know that together we can advance our shared goal of improving transportation safety and equity for everyone in our community.

Sincerely,

Mayor Beach Pace

cc: Councilor Olivia Alcaire Councilor Kipperlyn Sinclair Councilor Saba Anvery Councilor Elizabeth Case Councilor Rob Harris Councilor Cristian Salgado

From:	Trans System Accounts
То:	Summer Blackhorse
Subject:	FW: [External sender]Support for Sunrise Gateway Project
Date:	Monday, April 28, 2025 11:00:10 AM

-----Original Message-----From: don smith <donsmith2269@gmail.com> Sent: Monday, April 28, 2025 10:35 AM To: Trans System Accounts <transportation@oregonmetro.gov> Cc: don smith <donsmith2269@gmail.com> Subject: [External sender]Support for Sunrise Gateway Project

CAUTION: This email originated from an External source. Do not open links or attachments unless you know the content is safe.

Hello,

I whole heartedly support the Sunrise Gateway Project. Parallel/alternative/main routes are desperately needed in northern Clackamas County to relieve congestion, spread traffic out and provide a safe and fast route/avenue for emergency services.

If Metro has its eye on increasing the population around the 212 corridor, then a balanced transportation system is essential with adequate roads to prevent grid lock and move commerce.

Thank you,

Don Smith 11800 SE William Otty Rd Happy Valley, OR 97086 503-730-0253 donsmith2269@gmail.com

From:	Diana Helm
To:	Trans System Accounts
Subject:	[External sender]RFFA and Sunrise Corridor
Date:	Monday, April 28, 2025 8:45:58 PM

CAUTION: This email originated from an **External source**. Do not open links or attachments unless you know the content is safe.

Hello JPACT Team,

The Sunrise Corridor/Hwy 212 Project is a worthy recipient of the Regional Flexible Funds Allocation dollars. Jamie Stasney and her incredible team have done more public outreach than any project I have witnessed or been involved in over the past 15 years.

Please allocate funds in Clackamas County, it's long overdue!

Thank you, Diana

Diana Helm 503.522.6305

SWTrails PDX

Promoting walking and cycling in SW Portland, OR <u>www.swtrails.org</u> Facebook @SwTrailsPortland Follow @swtrailspdx



April 15, 2025

Dear RFFA Committee,

To appreciate the importance of the Hayhurst segment of the Red Electric Regional Trail it is crucial to keep in mind that this neighborhood has very few sidewalks. Only 14% of area streets have a sidewalk, making Hayhurst one of the neighborhoods with <u>the least sidewalk coverage in Portland</u>.

This means that schoolchildren walk to Hayhurst Elementary School in the road, alongside cars. And the problem will only become more urgent once the Raleigh Crest development builds <u>263 new residences</u> on the Alpenrose site.

Portland Parks & Recreation's proposed RFFA project connects the Alpenrose site to the elementary school and to Pendleton Park, and has the potential to become a car-free, safe route to school for many young children.



The regional importance

The <u>Red Electric Regional Trail</u> will become a key connector for local, short distance trips within and between the many neighborhoods it passes through. And giving residents a safe way to walk across their neighborhoods is important! But the bigger significance of the RERT is that it is regional. It will provide a 16-mile, family-friendly walking and cycling route from Garden Home to the Willamette River and downtown Portland. Heading the other direction, from Garden Home to the south, trail users would be able to connect to Tigard's Fanno Creek multi-use Trail for a total 24-mile trip.

Because of this, both the Portland City Council and the Metro Council conferred the trail with the "regional" designation in 2007 and 2008, respectively. The new Raleigh Crest development of the Alpenrose site will be building a segment of the Red Electric trail across their property. If Metro were to fund the Hayhurst/ Pendleton Park segment of the trail, the combined private public-private dollars would anchor the western end of the Red Electric to the Fanno Creek Trail and would be a gap-free extension of this walking and cycling path.

Equitable transportation

Finally, having a safe route to walk or roll would be transformative for those who do not drive—children, the disabled, people living on low incomes and the elderly. Because it is a multi-use path, the Red Electric Trail would be particularly helpful to disabled people or others who rely on a scooter or other wheeled device. In this way, the Red Electric multi-use path would reduce car trips and help non-drivers achieve independence. Please keep in mind, the area does *not* have safe access to the bus stops on Beaverton-Hillsdale Highway, Shattuck Road does not have a sidewalk (and there was a pedestrian death crossing BHH at Shattuck a few years back).

Evaluation scoring

One last comment about the evaluation report scoring. It is an impressive and comprehensive set of criteria, and obviously Metro put a lot of work into evaluating the projects. As we review the Red Electric scoring, we have some comments which might clarify southwest's existing conditions, several of which seem invisible to this framework.

Residents of Southwest Portland live with a dearth of infrastructure—the area has the least sidewalk coverage, the least number of planned bike routes that have

actually been built, and the worst bus coverage and frequency in Portland. Only 33% of our biggest roads, the collectors and arterials, have sidewalks.

<u>SWTrails</u> has built and maintains our 55 miles of trails as a safe *alternative* to roads which lack basic infrastructure. The point is to *avoid* high crash corridors and intersections where possible. The Hillsdale-Hayhurst segment of the Red Electric Trail is a good example of this. It runs near, and parallel, to the Beaverton-Hillsdale Highway high crash corridor, which has a bike lane, but no sidewalks. Confident cyclists will ride on BHH—no one else will; the Red Electric offers children and less confident riders the only alternative route.

The first several Safe System criteria don't capture our reality of needing an avoidance and safe alternative strategy, and a few other questions seem to be evaluated incorrectly. (For example, MO4. "Does the project provide a safer alternative to a high-crash location?" was scored 0.0) Our infrastructure is so minimal that the need isn't registering.

In closing

SWTrails has worked closely with the Portland Bureau of Transportation, PP&R and Metro over the decades to make the Red Electric Regional Trail a reality. We hope that Metro will continue to support this worthy project. Thank you for your consideration.

Sincerely,

Lisa Caballero Vice-President <u>lisac@me.com</u>

Don Baack Founder donbaack@gmail.com

Milestones in the Red Electric Regional Trail project

1995-1997	Multimodal trail on the old red electric route conceived by SWTrails,
	PP&R and Metro;
1998	PP&R receives funding from Metro for feasibility study;
2000	Urban Trails Plan adopted by Portland City Council (including <i>Trail</i>
	2, a portion of the Red Electric route);

2007	The 1998 feasibility study results in this route being approved as a multimodal regional trail by Portland City Council with subsequent approval in 2008 by Metro Council. The "regional" status means the route requires public right-of-way dedication from future development along its length.
2021	State Senator Ginny Burdick secures a \$750,000 State grant, "covid funding," for PP&R to design a multi-use path along the Hayhurst segment;
2022	Red Electric Trail Pedestrian and Bicycle Bridge over the Fanno Creek headwaters in Hillsdale opens. This multimodal bridge connects Hillsdale business area with "Little Bertha" area immediately west of Hillsdale – a key connection for the overall trail.
2022	Metro recognizes the transportation potential of the Red Electric Trail in its <u>Regional Trails Prioritization Tool Report</u> , ranking it "Very High."
2024	Portland approves the Land Use plan for the Raleigh Crest development. Includes design for the Red Electric multi-use path across the property.

And another!

From: kayduncan16@gmail.com <kayduncan16@gmail.com>
Sent: Monday, April 14, 2025 2:48 PM
To: Trans System Accounts <transportation@oregonmetro.gov>
Cc: Duncan, John <duncan@humnet.ucla.edu>
Subject: [External sender]Support

CAUTION: This email originated from an **External source**. Do not open links or attachments unless you know the content is safe.

Hi My name is Kay Duncan and we live in the Happy Valley . when we found out that there is a Sunrise Corridor Project along the Hwy 212, we were happy to find out there is an infrastructure plan to improve the traffic along these neighborhood. Having improved transportation along 212 will improve the Gridlock along the Sunnyside as well..

WE need infrastructure improvements as much as we can support and my husband John and I are all for it and will do what we can.

Thank you

Kay & John Duncan

From:	Trans System Accounts
То:	Summer Blackhorse
Subject:	FW: [External sender]Project ID CFP6 "Westside Trail Segment 1 - King City"
Date:	Monday, April 14, 2025 7:53:50 AM
Attachments:	0952uk2n3g2tocpr2pvnl.png
	Attachment D for ID CFP6 - westside trail master plan for King City Segment 1.pdf
	Attachment C for ID CFP6 - WaCo Review of Kensington Square development.pdf
	Attachment A for ID CFP6 - Excerpt from KT EW Alts Study Transp 2022 Appendix B regarding Fischer Road
	extension traffic volume.pdf
	Attachment B for ID CFP6 - Letter from Chuck Watson, Rivermeade Community Club (1).pdf
	Attachment E for ID CFP6 - Westside Trail and Park Concept plan approved by City Council.pdf

Thank you,

Summer Blackhorse, *(she/they)* Program Assistant III

Support for Jean Senechal-Biggs, Manager, Resource Development

- Metropolitan Transportation Improvement Program
- TransPort, Transportation System Management & Operations
- Regional Travel Options
- Get There, Portland Metro Regional Network Administrator

Hours, 7:30 a.m. to 4 p.m. Monday through Friday 503-797-1757 to leave a message sent to my email 971-978-8789 cell phone

From: Gary Woods <garyjudywoods@gmail.com>
Sent: Sunday, April 13, 2025 5:44 PM
To: RFFA <RFFA@oregonmetro.gov>; Trans System Accounts <transportation@oregonmetro.gov>
Subject: [External sender]Project ID CFP6 "Westside Trail Segment 1 - King City"

CAUTION: This email originated from an **External source**. Do not open links or attachments unless you know the content is safe.

To Joint Policy Advisory Committee on Transportation

Here is the testimony for the April 17th meeting

Gary Woods King City, Oregon Date: April 13, 2025

To: Joint Policy Advisory Committee on Transportation Emailed to: <u>rffa@oregonmetro.gov</u> And transportation@oregonmetro.gov

From: Gary Woods Resident of King City

Regarding: Project ID CFP6 "Westside Trail Segment 1 - King City"

The RFFA Step 2 application for this project contained errors and omissions. I believe it is important for Metro to have accurate information before making a decision on which projects receive funding.

Summary

The errors and omissions are:

 The grant application omits King City's plan to 'stub' the Capulet and Fischer Road extensions, and to not complete the connection with SW 137th Avenue until some time in the future.

Line 41 states " This project includes the street connections from SW Capulet Lane, SW Montague Way, and SW Fischer Rd." King City staff have told the King City City Council, and the community, that the connections to 137th will not be made until the improvements to SW 137th Avenue (to collector status). The improvements to 137th are identified in the King City TSP project list as "Unconstrained Tier 3 -the last phase of projects to be implemented, should additional funding become available."

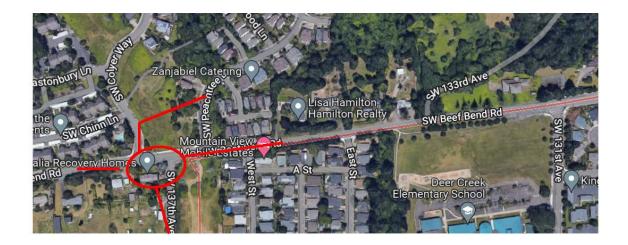
The Westside Trail Layout (Grant Exhibit A) shows that the extension of SW Montague Way is stubbed. The future connection that is shown is through a park owned by Rivermeade Community Club, a 501(c)(7) organization that is vigorously opposed to King City building a road through their community park.

It is not a responsible use of the grant funds to build roads that will not be connected until some unidentified time, likely many years in the future.

2. The grant application states all property sellers are 'amenable'. This is not true.

The Edgewater on the Tualatin HOA owns approximately 30% of the property covered by this project. I live in Edgewater and have been talking with many of my neighbors. The Edgewater HOA is not 'amenable' to selling their property to King City. In fact, this is very controversial. King city staff knew this when they wrote the grant application.

Metro.pdf dropbox.com



Realign 137th Avenue and Peachtree Drive with Signal

This alternative is illustrated in the figure below. Analysis of the alternative revealed that it would successfully meet County operational standard of V/C= 0.99 in the 2040 PM peak hour. The worst movement (westbound through/right) at the intersection is estimated to have a v/c ratio of 1.00 but the overall intersection is estimated to have a v/c ratio of 0.96 (using quick output from HCM 2000). This scenario would meet the County's standard.



5.8 Fischer Road Improvement Needs

Table 20 presents a summary of 2040 Average Daily Traffic projections on three of the approach legs for the intersection of Fischer Road with 131st Avenue. These projections were prepared for both the Alternative 1, 2 and/or 3 South scenarios or the No Direct Connection scenario and compares the projections with existing daily volumes. ADT estimates were based on the PM peak hour projections prepared as part of the Alternatives Analysis and rely on a K factor reflecting the relationship between daily and peak hourly counts as observed on Fischer Road near OR 99W.

As indicated in the table, Fischer Road is currently estimated to carry about 7,000 daily vehicles east of the intersection with 131st Avenue, and about 6,400 vehicles on 131st Avenue north of Fischer Road. Existing traffic patterns on these two streets include a relatively heavy movement between Fischer and 131st Avenue to/from the north. This movement includes motorists making a cut-through maneuver

from Beef Bend Road to/from OR 99W south of Fischer Road as this pathway is shorter and quicker than using the intersection of Beef Bend Road with OR 99W. Existing daily traffic volumes on Fischer Road west of 131st Avenue average about 1,800 vehicles.

As further illustrated in the table, traffic volumes are expected to increase on either Fischer Road or 131st Avenue with the two Kingston Terrace east/west alignment alternatives, with an approximate 4,000 daily vehicle difference between the two scenarios on either Fischer Road or 131st Avenue. While the expected increases are significant, they are anticipated to affect the intersection of Fischer Road with 131st Avenue regardless of scenario. It is recommended that this intersection be signalized as signal warrants are expected to be met.

Location	2021 ADT	2040 ADT with Alternatives 1, 2 or 3 South (with Fischer Connection)	2040 ADT with No Direct Connection (No Fischer Connection)
Fischer Road east of 131 st Avenue	7,000	12,900	8,900
131 st Avenue north of Fischer Road	6,400	5,800	9,800
Fischer Road west of 131 st Avenue	1,800	8,600	1,900

Table 20. Comparison of Fischer Road Volumes

The east/west alignment alternatives that include a direct connection to Fischer Road would see a substantial increase in daily traffic along the segment of Fischer Road to the west of 131st Avenue, growing from approximately 2,000 ADT to over 8,000 ADT.

Fischer between 131st and 137th Avenues has a 61-foot wide right of way and a 36-foot curb-to-curb width which includes on-street parking. There are very few driveways along this street segment and relatively few intersecting streets. Analysis conducted of the existing roundabout at 136th Avenue indicates that it is expected to continue to operate acceptably with this traffic growth. Consideration will need to be given to the provision of bicycle facilities through this corridor which could be developed as a bike lane couplet placing westbound bicyclists on Fischer Road (and restricting on-street parking to one side of the street) and eastbound bicyclists on King Lear Way (a parallel street to the south) where such an opportunity is available. Complete removal of on-street parking could occur between King Lear Way and 131st Avenue because the parking demand and usage is much lower than further west. Pedestrian crossings could continue to be provided at the intersections of Fischer Road with 136th Avenue and King Lear Way/134th Terrace.

Letter from Chuck Watson, Rivermeade Community Club

April 12, 2025

To: Portland Metro (Attn: Joint Policy Advisory Committee on Transportation) From: Chuck Watson, President, Rivermeade Community Club

I am the President of a small Community Club, consisting of 57 home sites, adjacent to the western edge of King City, Oregon. Our community club is a registered 501(c)(7) organization and wholly own a park at the end of our singular street.

Recently, a private citizen of King City brought to my attention that King City has plans to extend Montague Way Road (through the existing power lines separating King City and our park) up to the physical boundary of our park for purposes of extending said road through our park into our neighborhood, at some point in the future. Currently we are unincorporated Washington County. This person also explained King City was in the process of requesting funds for this future project. This sounds like a road to nowhere.

This is why I am writing this letter.

1. King City has not once mentioned this potential intrusion of our organization/neighborhood. I found this information out from a conversation with an individual, not a government official or employee. I find this insulting and unprofessional.

2. If King City makes the decision to build this road and "stub it out" until a future date, there is no chance our community will be more accepting of selling our private land/park. Not one member of the Rivermeade Community Club wants to sell or lose our park. King City, Washington County, Metro,...whomever; will have to use the very unpopular process of "eminent domain" to "steal" our land from us.

3. Our Community Bylaws state if a landowner sells their property to a developer to be subdivided, the new owners and residents of the said property, release any right to vote or have use of this park. They no longer are members of the Rivermeade Community Club. So, time is not something that will soften the sentiment. Once again, "eminent domain" is the only way King City currently or in the future will acquire the park abutting to the "road to nowhere ".

Rivermeade Community Club is not against growth. Are we against wasteful use of government resources and our own tax dollars to fund projects that don't make sense?...you bet.

Chuck Watson Chuckles737@hotmail.com (503)347-8573



WASHINGTON COUNTY OREGON

Washington County Transportation Review Kensington Square Preliminary Subdivision Application

Date:	April 9, 2025
Jurisdiction:	King City
City Application:	LU-2024-07
County Application:	CP2590901
City Contact:	Maxwell Carter, City Planner Phone: (971) 392-5869 Email: mcarter@ci.king-city.or.us
County Staff:	Tony Mills, Associate Planner Phone: 503-846-3837 Email: tony mills@washingtoncountyor.gov

Site/Application Information

Existing Use:	Low-density residential
<u>Proposal</u> :	The applicant proposes subdividing four existing tax lots into ± 87 lots for future residential development.
<u>Site Size:</u>	±7.16-Acres
<u>Site Address</u> :	13970 & 14060 SW Beef Bend Road, 16305 SW 137 th Avenue
County Right-of-Way:	SW Beef Bend Road
<u>Washington County</u> <u>Assessor's Map(s)</u> :	2S116B, Tax Lots 800 and 1000 and 2S116BB, Tax Lots 2700 and 2701

ACRONYM DEFINITIONS:

"WCCO" means Washington County Code of Ordinances "TSP" Washington County's Transportation System Plan "RDCS" means Washington County's Road Design and Construction Standards "CDC" means Washington County's Community Development Plan "AASHTO" means American Association of State Highway and Transportation Officials "ESAL" means Equivalent Single Axle Load "MUTCD" means Manual on Uniform Traffic Control Devices "ITE" means Institute of Transportation Engineers "ORS" Oregon Revised Statute

COMMENTS AND DESIGN REQUIREMENTS

Consistent with ORS Chapters 368 and 810, these comments are intended to fulfill Washington County's role as the owner of public right-of-way impacted by a proposed development. The roadway subject to the provided comments is confirmed to be under the jurisdiction of Washington County, as per county road records, Washington County's Transportation System Plan (TSP), and King City's TSP.

Washington County's roadway design comments are based on the County's Transportation System Plan (TSP) and Roadway Design Criteria Standards (RDCS). Resolution and Order 86-95 provides the basis for determining when safety improvements are necessary.

Project Background

These comments address the Kensington Square preliminary subdivision application currently under review by the City of King City as part of land use case file LU-2024-07. The proposed subdivision will divide 7.16 acres currently occupied by four tax lots (Washington County Assessor's Map 2S116B, Tax Lots 800 and 1000, and Map 2S116BB, Tax Lots 2700 and 2701) into ±87 lots for future residential development. The development site has ±515 linear feet of frontage along SW Beef Bend Road.

The current subdivision layout anticipates that the future lots will be accessed via a local street network that ties into an intersection with SW 137th Avenue. SW 137th Avenue is currently a ± 22-foot-wide, two-lane paved road that extends south from an intersection with SW Beef Bend Road, serving as the only connection to the transportation network for approximately 40 existing dwellings in the area. King City has identified SW 137th Avenue as a collector in their Transportation System Plan (TSP). Based on the current design, all new traffic generated by the proposed subdivision will travel through the intersection of SW 137th Avenue and SW Beef Bend Road.

Road Existing Conditions and Classifications

According to the most recent county survey (Survey Number: 31771), the right-of-way width for SW Beef Bend Road varies substantially. Along the site's frontage, the right-of-way is 58 feet wide, 25 feet from the monumented centerline to the subject property boundary. SW Beef Bend Road transitions from two to three lanes with a center turn lane to accommodate three offset intersections east of the project site's frontage.

The Functional Classification and Lane Number Designation Maps in Washington County's TSP identify SW Beef Bend Road as a 2-3 lane arterial roadway. A regional trail is planned to extend from the

intersection between SW 137th and SW Beef Bend Road to the west across the frontage of the subject project site.

According to the Functional Design Parameters for roadways provided in Table 3 of the Washington County Transportation System Plan (TSP), arterial roads that are expected to be three lanes require a minimum of 90 feet of right-of-way, which corresponds to the A-4 designation in the Roadway Design Criteria Standards (RDCS).

Safety Hazard

The Transportation Impact Study, prepared by Lancaster Mobley and submitted as part of the proposed subdivision, has been reviewed by Washington County traffic engineers to determine the impact of the proposed development on the county right-of-way. These comments are consistent with the Washington County TSP, Road Design and Construction Standards, and R&O 86-95.

The submitted application will establish a new subdivision with 87 lots for future residential dwellings. As proposed, a local street network will connect the future lots to the existing roadway system via a single intersection with SW 137th Avenue.

SW 137th Avenue is the only outlet for an existing neighborhood of low-density, single-detached dwellings. Currently, the road has a single connection point to the larger transportation network through an intersection with SW Beef Bend Road. According to the TIS, the proposed subdivision will add ±624 daily vehicle trips to SW 137th Avenue, directly impacting its intersection with SW Beef Bend Road.

R&O 86-95 defines the impact area of a specific development where the applicant may be responsible for improvements, and it categorizes safety hazards as existing or predicted. According to Appendix B, Section A of R&O 86-95, existing hazards refer to those identified on the Safety Priority Index System List, and predicted hazards can be identified as locations where safety improvements are warranted. The impact area is defined under Section A as road links where site-generated traffic equals or exceeds 10 % of the existing average daily traffic.

The TIS did not analyze the current traffic volume on SW 137th Avenue. However, based on the existing development pattern of single-detached dwellings that use SW 137th Avenue for access, the current traffic volumes on SW 137th Avenue are unlikely to exceed 6,240 vehicle trips. Therefore, the additional 624 trips produced by the proposed subdivision would exceed the 10% threshold used to define an impact area in R&O 86-95.

Per R&O 86 95, Appendix B, Section D.2.2.2, warranted improvements are considered a predicted hazard. Subsection 2 specifies that left turn lanes at intersections within an impact area may be regarded as a predicted hazard safety improvement, provided volume warrants indicate the need for an improvement.

Based on the information provided in the applicant's Traffic Impact Study (TIS) and analysis by Washington County's traffic engineering team, the additional vehicle trips generated by this subdivision warrant a dedicated left turn lane for westbound traffic at the intersection of SW Beef Bend Road and SW 137th Avenue.

The intersection between SW 137th Avenue and SW Beef Bend Road is one of three offset intersections within a ±400-foot stretch of SW Beef Bend Road. SW Colyer Way and SW Peachtree Drive intersect on

the north side of SW Beef Bend Road, located west and east of the SW 137th Avenue intersection. The SW Colyer Drive intersection is to the west, and the SW Peachtree Drive intersection is approximately 150 feet to the east. An existing two-way center-left turn lane, extending between the two intersections, allows eastbound and westbound traffic to make left-turning movements onto the respective streets.

Based on the expected left-turning PM peak volumes and 85th percentile speed, the dedicated left-hand turn lane's total required length (taper and turn lane) is 240 feet.¹ This exceeds the 150-foot distance between the intersections of SW 137th Avenue and SW Peachtree Drive with SW Beef Bend Road. Therefore, the current alignment of the SW 137th Avenue and SW Beef Bend Road intersection cannot safely accommodate the increased westbound traffic from SW Beef Bend Road, which is making left-turning movements onto SW 137th Avenue.

The county understands that resolving the issues at this intersection may not be feasible as a part of this project. The County Engineer may be willing to support a Design Exception to establish an interim access consistent with the access management provisions in Washington County's TSP. This option would provide the proposed subdivision direct access onto SW Beef Bend Road until the existing intersection is improved and can safely accommodate additional traffic.

Any improvements to existing county facilities will require a Washington County Facility Permit. The County Engineer must approve designs that deviate from the county's Road Design and Construction Standards through the Design Exception process.

¹ Washington County's Road Design and Construction Standards, Section 15.08.320.050 determines the design requirements for a dedicated left-turn lane.

Washington County Facility Permit Requirements

I. GENERAL REQUIREMENTS

- A. Permit Requirements
 - 1. A Facility Permit is required for all improvements within Washington County's right-ofway. Facility Permits must follow the submittal requirements outlined in WCCO, Title 15.08.210.
 - 2. An early access permit is required for site work where construction traffic will utilize the county's right-of-way.
 - 3. Submit a construction access and traffic circulation/control plan.
 - 4. Construction access will be from the city's right-of-way. No rural properties can be used for construction staging.
 - 5. Per WCCO, Title 15.08.3.40.070, and CDC Section 501-8.5.B(4), new private driveway entrances onto an arterial road are restricted. In cases where access to an arterial road is necessary, a design exception may be submitted to the county engineer for review. Applications for a design exception must conform to the submittal requirements in WCCO, Title 15.08.220.020.2. Applicants are required to demonstrate that the request conforms to the review criteria in Title 15.08.220.020 of the WCCO.
 - 6. Provide a Pavement Report prepared by a Professional Engineer. The report will include recommendations for new full-depth pavement and/or pavement repair for existing roadway sections affected by the project. The report shall include but is not limited to the following recommendations: Existing pavement condition analysis, Grind and Inlay/Overlay, pavement repair, "Wet Weather" pavement construction, ESAL calculations, AASHTO pavement design calculations, soil classification, modulus, and laboratory test results.
- B. Improvements
 - 1. New impervious areas that expand beyond the UGB boundary must follow rural drainage practices.
 - 2. Impacts to private driveways on neighboring properties shall be considered when creating new intersections, including offsets that could result in unsafe ingress/egress turning movements within the right-of-way.
 - 3. Existing driveways within the project site's boundary that provide access to SW Beef Bend Road will be closed.
 - 4. According to WCCO, Title 15.08.340.110, retaining walls supporting private property are not permitted within the right-of-way.
 - 5. Construction activity that impacts existing survey monuments in the right-of-way shall conform to the standards in WCCO, Title 15.08.310.020. Any new survey monuments within the right-of-way shall follow the requirements in WCCO, Title 15.08.310.030.

- 6. Coordinate with private property owners and the Postmaster General to relocate mailboxes as needed.
- C. Utilities
 - Per WCCO, Title 15.08.340.160.1, Dry utilities should be located outside the paved road where feasible. Underground utilities intended to provide direct service to adjacent properties with future connection shall not be located within the paved section of a constructed road unless approved by county staff. To reduce impacts on infrastructure, it is generally preferred that utilities be located outside of the right-of-way whenever possible.
 - 2. Above-ground utilities shall meet the minimum clear zone requirements in WCCO Title 15.08.320.070.
 - 3. Wet utilities shall be designed in accordance with the relevant service provider's requirements, and the county engineer shall review their potential impacts on the roadway.
 - 4. When locating lighting and signal poles, the contractor shall coordinate with Portland General Electric and the Bonneville Power Administration to confirm the required clearance distances from power lines and other equipment.

II. PRIOR TO ISSUANCE OF A PUBLIC IMPROVEMENT OR EQUIVALENT PERMIT BY THE CITY OF KING CITY

Submit to Washington County Public Assurance Staff: A completed "Design Option" form (original copy), the City's Notice of Decision (NOD), and the County's Revised Letter dated April 9th, 2025.

\$ 28,000 Administration Deposit.

NOTE: The Administration Deposit, a cost-recovery account, is used to pay for County services provided to the developer, including plan review and approval, field inspections, as-built approval, and permit processing. This deposit is an estimate of the cost of these services. If, during the project, the Administration Deposit account is running low, additional funds will be requested to cover the estimated time left on the project. If there are any unspent funds at project closeout, they will be refunded to the applicant. Any point of contact with County staff can be a chargeable cost. If project plans are incomplete or do not comply with County standards and codes, costs will be higher. There is a charge to cover the cost of every field inspection. Costs for enforcement actions will also be charged to the applicant.

Electronic submission of engineering plans, geotechnical/pavement reports, engineer's estimates, final sight distance certifications, and the "Engineer's Checklist" (Appendix E of County Road Standards) for the construction of the following public improvements.

NOTE: Improvements within the ROW may require relocation or modification to permit the construction of public improvements. All public improvements and modifications shall meet current County and ADA standards. Public improvements that do not meet County standards shall submit a design exception to the County Engineer for approval.

- A. SW Beef Bend Road
 - 1. Half Street Improvements
 - a. Half-street improvements along SW Beef Bend Road shall meet the minimum standards for the A-4 designation in Exhibit 1 of Washington County's Road Design and Construction Standards. This includes at least 45 feet of right of way to

accommodate 12-foot travel lanes and a 6-foot bike lane. The county will defer to the city's conditions regarding facilities beyond the curb line. City requirements may exceed the county's minimum standards.

- b. Road design shall be completed per the standards outlined in WCCO, Title 15.08.320.
- c. Bikeways shall be designed in accordance with Washington County's Bike Toolkit. The minimum standards are outlined in WCCO Title 15, Section 8.340.010. Exceeding the minimum requirements to provide safer facilities is encouraged.
- d. Sidewalks shall be designed to meet the minimum requirements in WCCO, Title 15.08.340.060. Designs that exceed these minimum requirements to satisfy the standards provided by the local land use authority are allowed. However, the county engineer will be the final authority regarding design and safety concerns.
- e. Pedestrian facilities must comply with the ADA Design Standards specified in the memo titled "Clarification of Americans with Disabilities Act (ADA) Design Standards," signed by the County Engineer on May 26, 2022.
- f. Street lighting and conduit shall be installed along the site's SW Beef Bend Road's frontage. Each fixture shall include a shield, which shall be installed in accordance with the applicable requirements in WCCO, Title 15.08.350.
- g. Washington County will defer to the local land use authority regarding landscape design requirements within the right-of-way. If landscaping is not required, Washington County's minimum design standards will apply. Plantings must follow the specific installation requirements in WCCO, Title 15.08.340.130.3.
- 2. Interim Access Intersection (optional)
 - a. Submit a Design Exception form in accordance with WCCO Title 15.08.350.040 justifying the need for an interim direct access onto an arterial roadway.
 - b. Intersections shall meet the minimum intersection design requirements in WCCO, Title 15.08.320.
 - c. The intersection design may incorporate turn lanes consistent with the recommendations in the Traffic Impact Analysis, provided that the applicable warrants are met. Additional improvements may be required when indicated by a supplemental warrant analysis.
 - d. Intersections must meet the minimum illumination standards in WCCO, Title 15.08.350.030.4.
 - e. Striping and signage must meet the Oregon MUTCD standards and any applicable Washington County standards.
 - f. Submit a Preliminary Sight Distance Certification and mitigation for the intersection Road.
- 3. Dedication of Right-of-Way
 - a. Right-of-way dedication shall be incorporated on the final plat submitted to the Washington County Survey Office for final review.

- b. Dedication resulting in a minimum of 45 feet right-of-way from the monumented centerline on the south side of SW Beef Bend Road.
- c. Additional right-of-way shall be provided as needed to permit the construction of city and county public improvements and ensure accessibility for future maintenance.
- d. Dedication at intersections with county roads shall extend to the curb return of the intersecting road.

III. PRIOR TO CERTIFICATE OF OCCUPANCY

- A. Either a final plat or dedication deed incorporating the necessary right-of-way dedication to accommodate all public improvements shall be recorded with Washington County.
- B. Washington County shall complete and accept all road and frontage requirements, including final sight distance certification for any intersections affected by work within the right-of-way.


Please contact Tony Mills, Associate Planner, at 503-846-3837 or by email at tony mills@washingtoncountyor.gov with any questions.

Cc: Road Engineering Services Traffic Engineering Services Assurances Section Transportation File

Table 1 Segment 1: Tualatin River to SW Beef Bend Road

1A Tualatin River crossing	
Design: three-span bridge with approach ramp under 5% grade, steel/concrete construction, 18'-wide bridge deck Use: pedestrians, bicycles, equestrians Jurisdiction: City of King City, City of Tualatin Length: 330'-long bridge plus 200'-long north side ramp Cost: \$3,844,000 Priority: near term	Bridge crosses the Tualatin River west of the power corridor; north approach ramp to be built within power corridor; north ramp on piers to avoid impeding floodwaters; connects to Ice Age Tonquin Trail and Tualatin River Greenway Trail on south side of river and to Segment 1 and King City Community Park on north side; wildlife habitat features are to be included in bridge design.
1B Tualatin River crossing to SW Beef Be	end Road
Design: asphalt, 10' to 12' wide, up to 5% grades; soil with gravel, 6' to 8' wide, up to 5% grades. Use: pedestrians, bicycles, equestrians Jurisdiction: City of King City Length: 0.74 mile Cost: \$3,153,000 Priority: near term	Within power corridor; two parallel trails – one paved multiuser, one equestrian; relatively flat corridor, no switchbacks required; one wetland crossing requiring boardwalk; trailhead at King City Park; prairie restoration with wetland enhancement and restoration.

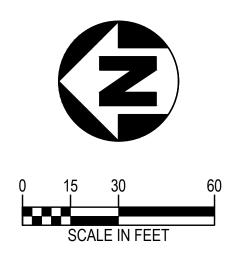




KING CITY METRO WESTSIDE TRAIL SEGMENT 1 (WITH AMENITIES)



Concept Phase November 2024



Testimonio en Apoyo al Financiamiento Regional para el Proyecto de Tránsito y Seguridad de la Carretera TV

Buenos días, presidente González y miembros del comité, mi nombre es Maria Rodríguez Cuamatzi. Soy embajadora comunitaria en la ciudad de Beaverton por parte de Unite Oregon y he vivido en esta comunidad por más de 15 años. Hoy estoy aquí para expresar mi fuerte apoyo al financiamiento completo del Proyecto de Tránsito y Seguridad de la Carretera Tualatin Valley, también conocida como TV Highway.

Durante el último año, he tenido el privilegio de participar en el desarrollo de comunicaciones para la Estrategia de Desarrollo Equitativo para la TV Highway, un proyecto que busca asegurar que las decisiones de infraestructura se tomen con la participación activa de las comunidades que históricamente han sido excluidas. Hemos recibido entrenamientos para poder involucrarnos en la abogacía, para poder ser un megáfono para nuestras comunidades a lo largo de la autopista.

Muchas personas en nuestra comunidad—especialmente inmigrantes, trabajadores esenciales, familias de bajos ingresos y personas mayores—dependen del transporte público a lo largo de esta carretera. Este proyecto no solo mejorará el acceso al tránsito, sino también la seguridad, la experiencia del usuario y la confiabilidad del servicio. Se trata de tener aceras seguras, cruces accesibles, paradas de autobús dignas y un sistema de transporte que realmente funcione para todos nosotros.

Pido que se aprueben los \$30 millones solicitados por TriMet para este proyecto. La propuesta asegura una inversión completa para que este trabajo tenga el mayor impacto posible y verdaderamente refleje las necesidades de nuestras comunidades.

Gracias por su tiempo y por considerar esta inversión tan importante para el bienestar de quienes vivimos y transitamos por esta región.

~Maria Rodríguez Cuamatzi

From:	Jill Rundle
То:	Trans System Accounts
Subject:	[External sender]Testimony to Support Sunrise Gateway Corridor/Highway 212
Date:	Monday, April 28, 2025 11:47:10 AM
Attachments:	image003.png
	image005.png
	image008.png
	image009.png

CAUTION: This email originated from an **External source**. Do not open links or attachments unless you know the content is safe.

Good morning,

I live, work, and spend meaningful time in the Sunrise Corridor. This is my community—it's where I raise my family, run my business, and invest my time and energy.

I'm here today to express my strong and unwavering support for the Sunrise Gateway Corridor / Highway 212 project. This is not just a transportation upgrade—it's a once-in-a-generation opportunity to transform a region that has waited far too long for real investment.

For decades, the people of Clackamas County— have called for safer roads, better access, and more reliable infrastructure. The Sunrise Corridor Community Visioning project captures that collective voice, and this project is the tangible next step.

This isn't just about getting from point A to point B. It's about unlocking access to jobs, reducing daily traffic headaches, and giving working families the safe, affordable, and efficient transportation options they deserve. It's about making sure our region grows in a way that's sustainable and inclusive.

The Sunrise Corridor is brimming with potential—it's a vital hub for future economic development. But that potential won't be realized without infrastructure that supports it. Right now, we're holding back opportunity. With this project, we can open the door to growth that benefits everyone: families, workers, developers, and local businesses.

This is a win-win for our community and for Oregon. I urge you—with deep conviction—to support the Sunrise Gateway Corridor project. Let's invest in a future that's safer, stronger, and more connected for everyone who calls this place home.

Thank you for your time, Jill Rundle

> Jill Rundle Controller Direct: (971) 361-3888 Mobile: (503) 939-1373 Main Office: (503) 775-7755 11401 SE Jennifer St

Clackamas, OR 97015 www.milesfiberglass.com

Testimony in Support of Regional Funding for the TV Highway Transit and Safety Project

Good morning chair Gonzalez and members of the committee, my name is Juan Pedro, and I'm a lifelong resident of Hillsboro, Oregon. I'm here today to voice my strong support for funding of the TV Highway Transit and Safety Project, which is currently being considered for \$28 million in regional funds—which is just short of TriMet's \$30 million request.

For almost the last three years, I have been directly involved in efforts to develop and promote the TV Highway Equitable Development Strategy, working alongside passionate community members and community based organizations to ensure that future development reflects the needs and voices of those who live, work, play and travel along this corridor—particularly those who have historically been excluded from infrastructure planning and decision-making spaces.

The TV Highway corridor is home to many immigrants, families who are financially burdened, and essential workers who rely on public transportation every day. This project represents more than just infrastructure—it's about safety, dignity, and access. It's about making sure that transit is fast, reliable, and safe for people walking, biking, or riding the bus.

By fully funding this project, you are helping ensure that improvements to the corridor are equitable, community-driven, and responsive to the lived experiences of those who know it best. Continued investment in TV Highway is an investment in our people, our neighborhoods, and our shared future.

I urge you to allocate the full \$30 million requested. Let's not fall short of a transformational opportunity for our corridor—and our community.

Thank you for your time,

Juan Pedro Moreno Olmeda

Looks like a comment......

Thanks, Jess

-----Original Message-----From: gerry murphy <earlyriser43us@yahoo.com> Sent: Tuesday, April 29, 2025 9:06 AM To: Trans System Accounts <transportation@oregonmetro.gov> Subject: [External sender]Sunrise/Gateway/212 Project Testimony

CAUTION: This email originated from an External source. Do not open links or attachments unless you know the content is safe.

Dear Project Committee,

You are asking for my opinion on this project;

You are not addressing what should be the number one priority in my opinion. The most dangerous intersection on Hwy 212 just east of your project.

The intersection of Hwy 212/ E Foster Rd/E Sunnyside Rd.

This intersection is primitive and being overlooked. The options are not easy today and will be even more difficult as time goes on.

As growth happens, as Urban Growth Boundaries expand, we still have this choke hold on efficiency and safety.

This project will only improve transportation into the most dangerous and overlooked intersection on Hwy 212.

Make this intersection priority #1.

Sincerely,

Gerald Murphy Rhododendron, OR 97049

Sent from my iPad

From:	Michael Walter, AICP
To:	Trans System Accounts
Subject:	[External sender]Sunrise Community Visioning Project/Hwy. 212-224 (Rock Creek Junction) RFFA applications
Date:	Monday, April 28, 2025 1:40:53 PM
Attachments:	image001.png

CAUTION: This email originated from an External source. Do not open links or attachments unless you know the content is safe.

Greetings,

Per comments and testimonials submitted at many public meetings – please also consider my written testimony in support of these critical grant applications for projects in Clackamas County. The impact of a failing intersection (Rock Creek Junction) and the greater Sunrise Community Visioning Project for the future of community connectivity, housing and economic development in the greater Happy Valley area is of paramount concern to the City of Happy Valley, Clackamas County, and the regional multi-modal transportation system in this is part of the Portland metropolitan area.

Regards,

Michael D. Walter, AICP | Economic & Community Development Director O: 503-783-3839 | M: 503-886-8439 | happyvalleyor.gov



This e-mail is a public record of the City of Happy Valley and is subject to the State of Oregon Retention Schedule and may be subject to public disclosure under the Oregon Public Records Law. This e-mail, including any attachments, is for the sole use of the intended recipient(s) and may contain confidential and privileged information. Any unauthorized review, use, disclosure, or distribution is prohibited. If you are not the intended recipient, please send a reply e-mail to let the sender know of the error and destroy all copies of the original message.

From:	John Charles
To:	Trans System Accounts; Naomi Inman; Karen Rue
Subject:	[External sender]Comment on proposed bond
Date:	Wednesday, April 30, 2025 4:49:47 PM

CAUTION: This email originated from an External source. Do not open links or attachments unless you know the content is safe.

Dear Metro Councilors:

I am writing to submit a brief comment on the proposed transit bond.

First, debt is not a desirable way to pay for capital projects. By borrowing against future funding, Metro will incur debt service that will cannibalize future revenue. There is no immediate crisis that requires such action. Metro and its partner agencies should learn to live within their means.

Second, most of the proposed projects are seriously flawed. Transit in general is losing market share and TriMet in particular is in a financial death spiral. There is no reason to plan for expansion when operating costs are skyrocketing and ridership is in decline.

Telecommuting is a permanent new feature of the workplace and there is no reason for transit agencies to fight it. In most respects, telecommuting is a good thing and we should encourage more of it.

In addition, the success of unsubsidized transportation network entities such as Lyft and Uber has fundamentally changed the market. Many people prefer on-demand, door-to-door service, which public transit districts do not serve. People who have become regular customers of ride-sharing companies will not be returning to TriMet regardless of how much public money you pour into shiny new projects.

Most of the projects being proposed within the bond are flawed and not worthy of public funding. For instance, the 82nd Avenue project "vision" statement on pages 18-19 of the PBOT project summary document states that "the vision maintains two travel lanes in each direction", but also includes "potential transit priority lanes."

Those two concepts are in conflict. If you have one you can't have the other. But the PBOT preference is clear from the graphic on page 18, which shows only one thru lane in each direction as the transit priority lanes force drivers to make right turns. This is clearly going to be a "bait-and-switch" that will result in massive congestion and diversion, with the transit lanes being under-utilized most of the time.

It also seems apparent that the new Burnside Bridge will result in a subtraction of lane capacity for motor vehicles in favor of a busway. The notion that we will spend close to \$1 billion to build a new bridge that actually makes congestion worse is indefensible. TriMet ridership is in decline and there is no reason to think it will come back. The new bridge should be planned for the travel patterns we have, not the ones planners dream of.

Finally, there is no reason to extend the moribund Streetcar system to Montgomery Park. The Streetcar is a low-speed, low-capacity, high-cost mode that became obsolete more than 100 years ago. Try and learn from experience and cancel any more public funding for this urban relic.

I appreciate that Metro's public involvement on this project has been far superior to that of the Portland School Board on its much larger bond proposal of \$1.83 billion. But the substance of Metro's bond concept is lacking and should not be advanced.

Sincerely,

John A. Charles, Jr. President & CEO Cascade Policy Institute



Testimony to the Joint Policy Advisory Committee on Transportation re: 2028-30 Regional Flexible Funding Allocation

April 30, 2025

Kristopher Fortin Grijalva, Transportation Program Director Oregon Environmental Council

Founded in 1968, the Oregon Environmental Council (OEC) is a nonprofit, nonpartisan, membership-based organization. We advance equitable, innovative, and collaborative solutions to Oregon's environmental challenges for today and future generations.

Re: Oregon Environmental Council Support for RFFA Funding Request for Earthquake Ready Burnside Bridge Project

Dear Co-chairs Gorsek and McLain, Vice chairs Starr and Boshart Davis, and members of the committee,

Oregon Environmental Council would like to express support for Multnomah County's Regional Flexible Funding Allocation (RFFA) funding request for the Earthquake Ready Burnside Bridge Project. This project will result in a modern bridge that advances multimodal safety and enhances one of the highest ridership bus routes in the Portland Metropolitan region. A rebuilt Burnside Bridge will be one of the only central city bridges standing post-earthquake, making this project critical in supporting community safety, response, and economic recovery after a major earthquake.

The new bridge will provide safer, modern multimodal transportation facilities, serving all modes and communities accessing the downtown core, especially adjacent neighborhoods which are located in equity focus areas. This includes building ADA-compliant sidewalks to adjacent transit stops and social service providers, safer and better-protected pedestrian and bicycle facilities on the bridge, preserving the existing bus-only lane, providing permanent bicycle/pedestrian street improvements adjacent to the bridge and preparing the bridge for a future streetcar line. This multifaceted infrastructure project addresses many urgent community needs including the safety and resiliency of the bridge, and upgrades to support the region's plans for high capacity transit.

The Burnside Bridge is used by three TriMet bus lines - Line 12, 19, and 20 - and carries nearly 15% of the total bus ridership in the region. The Line 20 has the second-highest bus ridership in the entire region. The transit improvements that this regional funding would support would allow local communities to have safer, and more accessible access to these services, and would put necessary infrastructure in place to reduce delays. In order to support our region for generations to come, the new, seismically-resilient bridge will be well-prepared for future bus rapid transit development, as well as potential streetcar expansion.

Making the Burnside Bridge seismically resilient will also improve the reliability of the nearly 19-mile Burnside St. regional emergency lifeline route, stretching from Washington County to Gresham across the heart of the metro region.

The project will support regional economic development through short and long-term job creation by providing over 6,200 job years of employment, including for apprentices, women, and people of color. A safe and resilient bridge will better support the reliable movement of goods and services in and across Portland and the region.

Transportation accounts for roughly 35 percent of Oregon's greenhouse gas emissions. One of the key strategies for Oregon to hit these targets is to reduce the miles traveled by gas powered vehicles, and a core component of this strategy is our transit system. Increasing easy and safe access to transit in this region must be a priority. We strongly support including the Earthquake Ready Burnside Bridge project as

part of this RFFA bond package, and encourage decision-makers to substantially fund the transit elements included in the project proposal. These transit improvements will make the bridge safer, more climate resilient, reliable, and accessible for communities for decades to come.

Sincerely,

Kristopher Fortin Grijalva Transportation Program Director **Oregon Environmental Council** kristopherf@oeconline.org Providence Health & Services 4400 N.E. Halsey St., Building 2 Suite 599 Portland, OR 97213 www.providence.org/oregon



April 30, 2025

Chair Juan Carlos Gonzales Vice Chair Christine Lewis Joint Policy Advisory Committee on Transportation Metro 600 NE Grand Ave. Portland, OR 97232-2736

Re: Cedar Mill Better Bus and Access to Transit Enhancements Project

Dear Councilor Gonzales, Councilor Lewis, and members of the committee,

We are writing today in support of funding for the Cedar Mill Better Bus and Access to Transit Enhancements Project. For 150 years, Providence St. Vincent Medical Center has been providing high quality, award-winning health care. The emergency department at Providence St. Vincent Medical Center is the busiest in the Portland metro area, accommodating more than 90,000 visits per year. The hospital is both the local community hospital for the west side and a destination for patients needing our specialized care in areas such as cardiovascular disease, stroke, behavioral health and pediatrics.

Anticipating the need to serve more than 100,000 patients annually, we just completed a \$45M project expanding and modernizing our Emergency Department, including additional treatment rooms and equipment, and enhanced safety and security measures. We understand these investments are necessary to provide the best care.

We believe investment in local infrastructure is an essential step towards developing sustainable urban environments. Not only will transit improvements along Cedar Mill and adjacent streets enhance mobility and accessibility for the entire community - including patients, caregivers, and emergency responders - it also aligns perfectly with Providence's commitment to environmental stewardship. Such improvements can significantly reduce traffic congestion, leading to decreased travel time and lower emissions, which benefit everyone.

Thank you for the opportunity to provide comment in support of the requested funding for this project.

Respectfully,

)6/C

Raymond Moreno, M.D. Chief Executive Providence St. Vincent Medical Center



April 30, 2025

Chair Juan Carlos Gonzales Vice Chair Christine Lewis Joint Policy Advisory Committee on Transportation Metro 600 NE Grand Ave. Portland, OR 97232-2736

Re: Sunrise Corridor

Dear Councilor Gonzales, Councilor Lewis, and members of the committee,

For more than a decade Providence has been participating in conversations with Clackamas County on the next phase of transportation improvements for Highway 212, commonly known as the Sunrise Corridor. For the past 16 months, Providence has had the opportunity to have a representative on the steering committee for the Sunrise Corridor Community Visioning process. Our director of land use and planning found this committee to be well informed, engaged with the community, and thoughtful. Providence is supportive of the planning direction that the steering committee recommended, and we are writing now in support of the \$12.5 million funding request from Metro for the next phase of the project.

Providence has a long tradition of investing in the Happy Valley community. In 2009 we opened, Providence Medical Group – Happy Valley on Sunnyside Road where we offer family medicine primary care, immediate care, diagnostic imaging, and physical therapy services. In 2024, more than 29,000 patients were served by these clinics, many multiple times.

Providence also owns land adjacent to Nelson High School at 162nd and Highway 212 for future development. Over the years we have considered a variety of options for this property. With the current and projected growth of Happy Valley, we are excited to be looking at opportunities to increase access to primary care, ambulatory surgical services, and other outpatient medical services. Future plans for the property will be finalized once decisions about the Sunrise Corridor are made and we know exactly how the parcel is impacted.

Thank you for the opportunity to provide comment in support of the requested funding. We look forward to continuing to serve the Happy Valley community.

Respectfully,

Brad Henry Chief Executive Providence Milwaukie Hospital Providence Willamette Falls Medical Center

From: Sent: To: Subject: Sharon Wood Wortman <bridgestories@icloud.com> Tuesday, April 15, 2025 10:24 PM Legislative Coordinator [External sender]Earthquake Ready Burnside Bridge

CAUTION: This email originated from an **External source**. Do not open links or attachments unless you know the content is safe.

To Whom It May Concern:

As the author of *The Portland Bridge Book*, first published in 1989 by the Oregon Historical Society Press, I have been writing and teaching about the big river bridges located across the lower Willamette River for more than three decades.

Most recently (since 2017), I have been a volunteer member of a series of citizen committees dedicated to getting at least one big river bridge designed and built to remain standing after the subduction zone earthquake that we all know is coming — not if, but when.

I urge Metro to approve the Regional Flexible Funds' bond measure that would assist in the realization of that bridge, i.e., a new and earthquake ready Burnside Bridge — the city's lone designated Lifeline Corridor bridge — and in the full amount of \$25 million as requested by Multnomah County.

I have seen the drawings for the proposed life-saving Burnside Bridge. My question is how can lives be saved if the forces of short-sightedness prevail at this critical design juncture?

Sincerely, Sharon Wood Wortman 3270 SW Fairmount Blvd. Portland, OR 97239

From:	April Atwood <hissrattlesnap@gmail.com></hissrattlesnap@gmail.com>
Sent:	Tuesday, April 8, 2025 8:07 PM
То:	Legislative Coordinator
Subject:	[External sender]Support for RFFA Funding Request for Earthquake Ready Burnside
	Bridge Project

CAUTION: This email originated from an External source. Do not open links or attachments unless you know the content is safe.

I would like to express support for Multnomah County's Regional Flexible Funding Allocation (RFFA) funding request for the Earthquake Ready Burnside Bridge Project. This project will result in a modern bridge that advances multimodal safety and enhances one of the highest ridership bus routes in our region. A rebuilt Burnside Bridge will be one of the only central city bridges standing post-earthquake, making this project critical in supporting community safety, response, and economic recovery after a major earthquake.

Making the Burnside Bridge seismically resilient will also improve the reliability of the nearly 19- mile Burnside St. regional emergency lifeline route, stretching from Washington County to Gresham across the heart of the metro region.

Increasing easy and safe access to transit in this region must be a priority, so I strongly support including the Earthquake Ready Burnside Bridge project as part of this RFFA bond package, and encourage decision-makers to substantially fund the transit elements included in the project proposal. These transit improvements will make the bridge safer, more reliable, and more accessible for communities for decades to come.

Sincerely, April Atwood

From:	Wufoo <no-reply@wufoo.com></no-reply@wufoo.com>
Sent:	Monday, April 7, 2025 11:34 AM
То:	Legislative Coordinator
Subject:	[External sender]Submit testimony to Metro Council [#314]

CAUTION: This email originated from an External source. Do not open links or attachments unless you know the content is safe.

Name *	Yvonne Cannard
Email *	ycannard54@yahoo.com
Address	70360 Columbia River Hwy Space 1, 97048 Rainier United States
Your testimony	I think this whole project should be scrapedThe streets should be first before any parksExample, NW 23rdfrom the exit street to the fremont to the 23rd street itself up past Good Sam is a path I have to drive and its running my shocksIts so bad it can't be called a street anymoreuse the money to fix this street
Is your testimony related to an item on an	No

From:	M'Lou Christ <mnortie@yahoo.com></mnortie@yahoo.com>
Sent:	Wednesday, April 9, 2025 9:02 AM
То:	Legislative Coordinator
Subject:	[External sender]Support for the earthquake-ready Burnside Bridge

CAUTION: This email originated from an **External source**. Do not open links or attachments unless you know the content is safe.

There will be a quake.

All the current bridges across the Willamette in Portland will fail.

Countless hours of study & participation by staff and public have been spent to address those 2 facts. They have found a solution.

Now is your opportunity to honorably, morally respond to their request for assistance: Fund the new Burnside Bridge.

Thank you for your attention to this urgent matter. --M'Lou Christ former Belmont Neighborhood resident

From:	Dalia <daliarenov@gmail.com></daliarenov@gmail.com>
Sent:	Wednesday, April 9, 2025 12:03 AM
То:	Legislative Coordinator
Subject:	[External sender]Burnside Bridge and Water Pipeline under the Willamette.

CAUTION: This email originated from an **External source**. Do not open links or attachments unless you know the content is safe.

I believe the most important projects to fund are:

A. The Burnside Bridge. To have 1 bridge that is seismically designed with ramps built to the same codenot cut corners.

So it can withstand earthquake and provide a safe thoroughfare - is essential. I understand the other bridges have ramps that would collapse even if their bridge stood.

B. The main water pipe, where water flows under the Willamette and delivers essential water from the Eastside to the Westside

is critical! The pipe is old , not in good shape and must be addressed right away.

First things first Oregon! Priorities.

This must be funded and construction started asap. We have the money. Let's get going.

Dalia Renov

503. 539. 1754

From:	Sam Friedenberg <samfriedenberg@yahoo.com></samfriedenberg@yahoo.com>
Sent:	Tuesday, April 8, 2025 1:13 PM
То:	Legislative Coordinator
Subject:	[External sender]Multnomah County Bond Request

CAUTION: This email originated from an External source. Do not open links or attachments unless you know the content is safe.

To whom it may concern

Multnomah County is requesting \$88 million for several projects. As a resident, I do not support the request.

Clearly an earthquake proof Burnside Bridge is a worthy project. That is a \$28 million request. The remaining projects are questionable. The most questionable is extending the streetcar to Montgomery Park. Sadly, one should not fund five when only one is worthy.

The city, county and state are in a financial downward spiral, as noted by state economists. Further, existing infrastructure is in horrible shape. The departments of transportation need to address this reality.

Thank you for the opportunity to comment.

Sam Friedenberg Portland, Oregon

Sent from my iPhone 503 502 9402

From:	Natalie Mellody <nataliefschoch@gmail.com></nataliefschoch@gmail.com>
Sent:	Tuesday, April 8, 2025 1:00 PM
То:	Legislative Coordinator
Subject:	[External sender]Support for RFFA Funding Request for Earthquake Ready Burnside
	Bridge Project

CAUTION: This email originated from an **External source**. Do not open links or attachments unless you know the content is safe.

I would like to express support for Multnomah County's Regional Flexible Funding Allocation (RFFA) funding request for the Earthquake Ready Burnside Bridge Project. This project will result in a modern bridge that advances multimodal safety and enhances one of the highest ridership bus routes in our region. A rebuilt Burnside Bridge will be one of the only central city bridges standing post-earthquake, making this project critical in supporting community safety, response, and economic recovery after a major earthquake.

- Natalie Mellody

From: Sent: To: Subject: flight_idle@frontier.com Wednesday, April 9, 2025 8:24 PM Legislative Coordinator [External sender]Burnside Bridge

CAUTION: This email originated from an **External source**. Do not open links or attachments unless you know the content is safe.

One out of 5 cars on the roads in east county, Portland and other parts of this area have no valid Registration on their vehicles, I took my daughter to the store today and I sat in my car while she was in there. There is a pot store by where she shops. There must have been 30 cars pull in to buy the drugs and only one car had valid registration.

This is supposed to be the way you get the money for the bridge; I am totally against you getting any money for these projects! So, if you want to make up for this tell the County Sheriff and Police force to get off their big butts and go after these people. Then and only then will support any thing for the City of Portland.

An East County Taxpayer

Mike

If you can afford Drugs then you can Pay for your registration!

From: Sent: To: Subject: Betty Noyes <bettynoyes@mac.com> Tuesday, April 8, 2025 12:51 PM Legislative Coordinator [External sender]Support for improving the Burnside Bridge.

CAUTION: This email originated from an **External source**. Do not open links or attachments unless you know the content is safe.

I wish to express support to improve the Burnside bridge with Earthquake safety feature..

It is vital to our cities safety...

bettynoyes@mac.com 503-914-8448 (cell)

"Anxiety's like a rocking chair. It gives you something to do, but it doesn't get you very far." Jodi Picoult

Appendix C: Comment Received by Mail & Phone

Public comments on proposed projects for Step 2 2028-30 Regional Flexible Funds.

May 2025

Appendix C: Comment Received by Mail & Phone

Public comments on proposed projects for Step 2 2028-30 Regional Flexible Funds.

May 2025

Appendix C: 2028 – 2030 Regional Flexible Fund Step 2 Public Comments Received, Mailed Letters and Telephonic Comments

During the public comment period held for the 2028-2030 Regional Flexible Fund Step 2 Public Comment, Metro received a total of zero (0) mailed in letters and zero (0) comments taken by phone or received by voice mail.

Appendix D: Public Testimony

Public testimony on proposed projects for Step 2 2028-30 Regional Flexible Funds.

May 2025

JPACT TRANSCRIPT

00:00:00.000 --> 00:00:09.000

Thanks, Ramona. All right. Good morning, everyone. Wonderful to see you. I'm going to begin our meeting by calling roll.

00:00:09.000 --> 00:00:13.000

Multnomah County Commissioner Shannon Singleton. Good morning. Washington County Commissioner Nafisa Fai.

00:00:13.000 --> 00:00:17.000

President, good morning.

00:00:17.000 --> 00:00:19.000

Present good morning.

00:00:19.000 --> 00:00:24.000

President, good morning. Let's see. Clackamas County Commissioner Paul Savas.

00:00:24.000 --> 00:00:26.000

President.

00:00:26.000 --> 00:00:33.000

City of Portland Mayor Keith Wilson. Cities of Multnomah County Mayor Travis Stovall Morning. Cities of Washington County Mayor Jeff Delane. 00:00:33.000 --> 00:00:39.000

Good morning, President.

00:00:39.000 --> 00:00:40.000

President.

00:00:40.000 --> 00:00:45.000

Cities of Clackamas County Mayor Joe Buck. Maureen. Odot, Ryan Winsheimer.

00:00:45.000 --> 00:00:51.000

Here, good morning.

00:00:51.000 --> 00:00:52.000

l'm here.

00:00:52.000 --> 00:00:56.000

Learning. Trimet, Sam D'Soux. Morning. Port of Portland, Curtis Robinhold.

00:00:56.000 --> 00:01:06.000

Good morning, President.

00:01:06.000 --> 00:01:09.000

Dq Ali Mirzakalili.

00:01:09.000 --> 00:01:10.000

President, good morning.

00:01:10.000 --> 00:01:22.000

Metro Council, Christine Lewis. Metro Council, Ashton Simpson.

00:01:22.000 --> 00:01:28.000

Good morning. Wsdot Carly Francis.

00:01:28.000 --> 00:01:31.000

This is to have them on Carly's behalf present.

00:01:31.000 --> 00:01:37.000

Oh, hi, Devin. Great to have you here. Devin is Carly's alternate.

00:01:37.000 --> 00:01:40.000

City of Vancouver, Mayor Anne McEnany Ogle. Morning. C-tran.

00:01:40.000 --> 00:01:45.000

Good morning, present.

00:01:45.000 --> 00:01:50.000

Leanne Caver.

00:01:50.000 --> 00:02:01.000

Okay, great. So, and I do want to acknowledge that Portland Councillor Angelina Murillo is here as alternate for Mayor Wilson.

00:02:01.000 --> 00:02:06.000

So welcome, Counselor. And I also got a message from Emerald Bogue.

00:02:06.000 --> 00:02:16.000

That is waiting to be let in. If staff can connect with Emerald. Okay, there she is.

00:02:16.000 --> 00:02:29.000

So before we start on public communications on the agenda, I do want to Remind folks that we have a public hearing scheduled for the regional flexible funds allocation proposals.

00:02:29.000 --> 00:02:39.000

For record keeping purposes, we're asking the public to hold their testimony on RAFA Step 1a and step two until the public hearing begins at 7.50.

00:02:39.000 --> 00:02:45.000

For all other agenda items, I'll ask Ramona to provide instructions on public communications.

00:02:45.000 --> 00:02:47.000

So Ramona, please.

00:02:47.000 --> 00:03:00.000

Thank you, Chair. If you have not done so in advance, please sign up to testify by raising the raise hand function In the reactions or more menus or dialing star nine.

00:03:00.000 --> 00:03:04.000

When it's your turn to testify, I'll call your name or phone number.

00:03:04.000 --> 00:03:09.000

For those on Zoom, click accept to be promoted to a panelist.

00:03:09.000 --> 00:03:13.000

Your Zoom window will close briefly before you rejoin as a panelist.

00:03:13.000 --> 00:03:19.000

You can turn on your camera if you like. Testimony is limited to three minutes.

00:03:19.000 --> 00:03:29.000

And the timer begins when you begin speaking. Please state your name for the record before testifying. You do not need to give your physical address.

00:03:29.000 --> 00:03:35.000

We do have some folks who have signed up to speak today.

00:03:35.000 --> 00:03:36.000

Great.

00:03:36.000 --> 00:03:38.000

And I'm going to start With...

00:03:38.000 --> 00:03:53.000

Ramona, is this for... Is this for regular testimony or for testimony regarding Rafa?

00:03:53.000 --> 00:03:54.000

Okay. Perfect.

00:03:54.000 --> 00:04:01.000

This is for just regular testimony on agenda items. And at the top of the item, the chair did specify to comment if you are speaking on RFFA items.

00:04:01.000 --> 00:04:06.000

Great. And the folks who have their hands raised are signed up to speak for RFA. So we'll just hold tight on that right now.

00:04:06.000 --> 00:04:12.000

I'm going to start with Councillor Brett Sherman, if I can find him here.

00:04:12.000 --> 00:04:16.000

Councillor Brett Sherman is speaking on behalf of Brefa. Olive.

00:04:16.000 --> 00:04:20.000

Oh, we've asked him to wait. That's right. All of those folks have waited.

00:04:20.000 --> 00:04:25.000

I'm going to start calling on the people whose hands are raised.

00:04:25.000 --> 00:04:26.000

I'm going to promote. Those are all Rafa folks.

00:04:26.000 --> 00:04:30.000

Those folks are also speaking on behalf of RAFA.

00:04:30.000 --> 00:04:46.000

Okay, go ahead and put your hands down if you're speaking, if you're here to speak on Rafa, please Leave your hand up if you're here to speak on something other than Rafa that's on the agenda today.

00:04:46.000 --> 00:04:51.000

All right. I'm promoting to panelist Amy Ferrara.

00:04:51.000 --> 00:04:56.000

Ramon, I think we also have Bob Hastings with us here.

00:04:56.000 --> 00:05:00.000

Hi, Bob. Are you here to testify or are you here as an alternate? Sorry, I'm not sure if

00:05:00.000 --> 00:05:03.000

I'm here to testify for Rafa.

00:05:03.000 --> 00:05:11.000

Okay. We're holding testimony for Rafa at 750, so apologize for the logistical mishap here.

00:05:11.000 --> 00:05:16.000

Hi, Amy. Thank you for joining us this morning.

00:05:16.000 --> 00:05:23.000

Hi, and I apologize if this is correct or not correct, but I want to testify or on behalf of the Sunrise Corridor.

00:05:23.000 --> 00:05:24.000

Is that? Sorry about that. Okay, okay.

00:05:24.000 --> 00:05:31.000

Yeah, that's held for 750. Sorry about that. That's okay. No, thank you for your patience. We'll hear you soon.

00:05:31.000 --> 00:05:37.000

All right, Chair, it doesn't look like anyone is signed up to speak on any other agenda items.

00:05:37.000 --> 00:05:51.000

Okay. Thank you. Thank you, Ramona. See no further testimony on open items. I will close this public hearing. And a reminder that we will have A hearing for RFFA at 7.50.

00:05:51.000 --> 00:06:19.000

I will ask staff, I think Ted is joining us to provide an update on safety in fatal crashes on our system since our last meeting.

00:06:19.000 --> 00:06:33.000

Wonderful. I did see Ted put his hand up.

00:06:33.000 --> 00:06:42.000

There we go. There we go. Okay. I see myself now. Good morning, everybody. Ted Liebold, Transportation Policy Director with Metro.

00:06:42.000 --> 00:06:49.000

Each month, we acknowledge the people killed in traffic crashes in Clackamas, Multnomah, and Washington County since our last meeting.

00:06:49.000 --> 00:06:56.000

We do this to remind ourselves of the impact of our work on transportation and the lives of the people in our community.

00:06:56.000 --> 00:07:05.000

Whereas we have been reading the names of people killed. That information is no longer available from the ODOT crash and analysis and reporting unit.

00:07:05.000 --> 00:07:11.000

But we will continue to share the age of the victims and the locations of the fatal crashes each month.

00:07:11.000 --> 00:07:17.000

Since our last meeting, at least 11 people have died in a traffic crash.

00:07:17.000 --> 00:07:31.000

We have a person aged 40 driving in Clackamas County. Vehicle passenger age 32 in washington county a person age 29 driving in Clackamas County.

00:07:31.000 --> 00:07:38.000

A person driving in the city of portland a person driving in Clackamas County.

00:07:38.000 --> 00:07:57.000

A person age 67 driving in Multnomah county a person age 39 motorcycling in washington county A person aged 86 walking in portland a person age 69 walking in Hillsborough.

00:07:57.000 --> 00:08:02.000

A vehicle passenger aged 45 In Clackamas County.

00:08:02.000 --> 00:08:15.000

And a vehicle passenger in the city of Gresham. Thank you, Chair. That's our report for today. Oh, sorry. We have another slide. Next slide, please.

00:08:15.000 --> 00:08:26.000

It is helpful to remember that the actions we are committed to to prevent future traffic crashes and deaths our safe streets, safe speeds.

00:08:26.000 --> 00:08:35.000

Safe people, safe vehicles, and post-crash care. Next slide, please.

00:08:35.000 --> 00:08:43.000

And Georgia or Ramona will add web links for the following information about this month's safety projects to the Zoom chat.

00:08:43.000 --> 00:08:49.000

That you can click on for further information. We're going to highlight three of those today.

00:08:49.000 --> 00:08:54.000

The Portland Bureau of Transportation has activated seven new signalized crossings.

00:08:54.000 --> 00:09:00.000

Including new full traffic signals, pedestrian hybrid beacons, and rapid flashing beacons.

00:09:00.000 --> 00:09:07.000

Most of these locations were identified through Safe Routes to Schools outreach to improve access to 12 local schools.

00:09:07.000 --> 00:09:16.000

With funding from Portland's Fixing Our Streets, system development charges. And cannabis tax revenue.

00:09:16.000 --> 00:09:28.000

The Portland Police Bureau and law enforcement partners conducted a four-day high visibility traffic enforcement mission over St. Patrick's day weekend through the Metro Area Traffic Enforcement Collaboration.

00:09:28.000 --> 00:09:37.000

Resulting in 1,200 traffic stops. 730 citations, 85th and 85 arrests, including 58 impaired drivers.

00:09:37.000 --> 00:09:44.000

This collaborative effort is part of an ongoing Vision Zero effort to eliminate traffic fatalities throughout the region.

00:09:44.000 --> 00:09:54.000

And finally today, the Oregon Department of Transportation is installing new rectangular rapid flashing beacons at three high priority locations on Southeast Boulevard in Portland.

00:09:54.000 --> 00:09:59.000

Tualatin Valley Highway in Aloha. And Hall Boulevard in Tigard.

00:09:59.000 --> 00:10:04.000

Each project includes enhanced lighting. High visibility striping.

00:10:04.000 --> 00:10:11.000

Upgraded Americans with Disability Act curb ramps and other complementary safety improvements.

00:10:11.000 --> 00:10:23.000

And construction is underway at all locations. Also in the chat, we've provided additional information for five additional safety projects focused on focused on safety.

00:10:23.000 --> 00:10:26.000

Thank you, Chair. That's our report for this month.

00:10:26.000 --> 00:10:30.000

Thanks, Ed. Commissioner Fies, your hand raised for this section. Do you have a question?

00:10:30.000 --> 00:10:41.000

Yeah, I did. Sorry, I raised earlier and then it was accident that time, but this one, I do have a question for the presenter. I was wondering.

00:10:41.000 --> 00:11:04.000

If you could go back to the first slides of the people that were killed in our roads, there was an identified person At the age of 32 that It said in a vehicle where the different categories were a passenger, driver, walking. So I wasn't sure

00:11:04.000 --> 00:11:21.000

Did you get that information from the entities that record these data or Or it's just we just don't know that the person was killed by a car or They were in the car like how do we disaggregate that piece of this just caught my attention and i appreciate

00:11:21.000 --> 00:11:36.000

Also, while this is really sad data that we present, I appreciate the the improvements we made to this process to follow up with some of the crucial safety elements that are being implemented in our roads to save lives. So I do want to recognize that piece.

00:11:36.000 --> 00:11:43.000

But just for my own edification, I was wondering if you could just elaborate what in a vehicle.

00:11:43.000 --> 00:12:08.000

Yeah, so the data comes from the Oregon Department of Transportation Analysis and Crash Unit, which combs through the police reports and reports from follow-up reports from hospitals and uh such places when it says in a vehicle, we're interpreting that to mean there was a passenger in the vehicle as opposed to the driver.

00:12:08.000 --> 00:12:14.000

And if they're a driver that is identified driving there on the slide.

00:12:14.000 --> 00:12:16.000

Is that helpful in terms of what you were asking about?

00:12:16.000 --> 00:12:23.000

Yeah, so we just don't know if they were the passenger driver they were just part of the occupancy in the vehicle.

00:12:23.000 --> 00:12:24.000

Is that how we're? Okay. Okay, thank you.

00:12:24.000 --> 00:12:28.000

Correct. Yep.

00:12:28.000 --> 00:12:31.000

Commissioner Savas?

00:12:31.000 --> 00:12:44.000

Yeah, thank you. It seems appropriate. I just want to um share with you in my tenure and even recently, which is why I'm bringing this up today, is that some of the emergency responders that I know in parts of the county

00:12:44.000 --> 00:12:50.000

That respond a number of these accidents, whether they're fatalities or whether they're just injuries.

00:12:50.000 --> 00:12:57.000

Either way, they can be life changing. So I don't want to diminish the fact that injuries are not important.

00:12:57.000 --> 00:13:16.000

But I do want to point out that you know, I want to thank ODOT for addressing and evaluating some of these accidents that happen and you know You know, Ryan, you're here with us today, but I want to point out that there are improvements being made in certain areas where accidents and fatalities have happened.

00:13:16.000 --> 00:13:33.000

And we had one corridor in South County that, you know, ODOT and the Oregon State Police helped put a safety corridor in place. However, some of these accidents are elsewhere and we are seeing urban level traffic, congestion.

00:13:33.000 --> 00:13:48.000

And frankly, a little frustration apparently he's like emergency responders say that with people trying to, when you have bumper to bumper traffic going out to a rural city, people lose their patience and they try some more aggressive moves. I don't know. I'm not saying that's the cause of these things because I'm not

00:13:48.000 --> 00:14:07.000

To the investigations. Some of these things, but I just want to let people know that we are doing everything we can with our resources in areas that have the highest incidence and we are cash constrained, but we are spending a lot of money on Stafford Road, which is mitigating diversion and spillage off the interstate.

00:14:07.000 --> 00:14:19.000

And in South County, where some of these accidents are listed today, we have unique problems where there's only one way and that's what that's a rural highway that happens to be owned by the state. And if it's our responsibility, we get behind it as well but

00:14:19.000 --> 00:14:28.000

Just want to point out that we are seeing urban level congestion and traffic and instances on our rural roads.

00:14:28.000 --> 00:14:31.000

Thank you.

00:14:31.000 --> 00:14:36.000

Thanks, Commissioner. Yeah, lots of safety needs, a lot of transportation needs for sure.

00:14:36.000 --> 00:14:48.000

I'm going to ask Allie Holmphist to join us now to present on the transit minute. Transit is also one of our major priorities here at JPACT and for the region.

00:14:48.000 --> 00:14:54.000

And we want to see how we're continuing to support the return of ridership.

00:14:54.000 --> 00:15:22.000

And those outcomes so far. So Ali, if you could join us.

00:15:22.000 --> 00:15:32.000

Thanks, Georgia.

00:15:32.000 --> 00:15:38.000

Great. Thank you very much. So today in the Transit Minute, next slide, please.

00:15:38.000 --> 00:15:45.000

In February, we had almost 5.5 million rides in the Metropolitan Statistical Area.

00:15:45.000 --> 00:15:49.000

You'll probably notice from the graph that's a little bit less than we saw last year.

00:15:49.000 --> 00:15:56.000

But last February was a leap year. So if we adjust that to be a little bit more typical, next slide, please.

00:15:56.000 --> 00:16:01.000

You get a trend line that looks more like this. Oh, sorry, previous slide.

00:16:01.000 --> 00:16:12.000

Yes, two graphs. So it's just a little bit lower that we saw this February due to that severe winter storm that caused some school closures and travel advisories.

00:16:12.000 --> 00:16:20.000

Now, next slide, please. And for transit news, I just wanted to highlight some resources available through our Better Bus program.

00:16:20.000 --> 00:16:31.000

Trimet and Metro have developed a map showing the transit route segments experiencing the most delay, which you can see are all over the region in this snapshot.

00:16:31.000 --> 00:16:38.000

And that's paired with a toolkit providing a menu of solutions for improving speed and reliability through infrastructure in the road.

00:16:38.000 --> 00:16:51.000

Washington County is a great example. They included many of these sites in their countywide transit study. And so with so many jurisdictions doing transportation system plan updates, it's a great time to be thinking about this as part of planning.

00:16:51.000 --> 00:16:55.000

So thank you very much. That is the Transit Minute.

00:16:55.000 --> 00:17:06.000

Thanks, Allie. Truly a minute. Mayor Delane and then Ryan.

00:17:06.000 --> 00:17:07.000

Yeah, yeah, I can hear you.

00:17:07.000 --> 00:17:13.000

I think I got all my mutes off. Okay, good. I can't let it pass, Ellie. You cut us off the map again.

00:17:13.000 --> 00:17:28.000

And I think East County might, if they might say the same thing because they're cut off the map with the legend so If you guys could consider that if including the west counties and these counties in

00:17:28.000 --> 00:17:30.000

Thanks, Mayor. Ryan.

00:17:30.000 --> 00:17:49.000

Thank you. Just going back to safety for a moment, and I appreciate Commissioner Fire's point in trying to understand the safety data that's presented. And it's just at such a high level. And I appreciate that the the information that you're sharing. I don't know that it's appropriate to really share at a different level.

00:17:49.000 --> 00:17:57.000

For this type of a form, but it is sometimes challenging to know a lot of the detail that happens on some of these.

00:17:57.000 --> 00:18:11.000

I know here at ODOT, I just want to share, as Commissioner Savez pointed out, in particular as it relates to pedestrian and bicycle fatalities, we have our vulnerable crash user response team that evaluates those within 30 days.

00:18:11.000 --> 00:18:22.000

I evaluate every one of those independently with them and go over the data. We talk about safety improvements. And I'm sure local jurisdictions have similar processes for what's going on on their facilities.

00:18:22.000 --> 00:18:43.000

And the responses to those. And it might be at some point something that we want to spend some time thinking about In terms of an agenda item, just to come back and share Some of the things that we have done as a result of those, some of the information we've shared, and maybe also some of the how we classify those fatalities that you're seeing up there. And I just bring up one.

00:18:43.000 --> 00:19:03.000

We had a fatality recently on I-84 that was uh coded as a fatality as a pedestrian. It was someone changing their tire that their vehicle was struck as they were changing their tire and that gets coded as a pedestrian. And so sometimes it's hard to tell exactly what's happening on these things unless you really dig into the data and understand it.

00:19:03.000 --> 00:19:12.000

I appreciate that we have this time and that we do recognize what's happening out there. But if you really want to dig in and understand that.

00:19:12.000 --> 00:19:25.000

What's happening on some of these. I do think that would be useful. One of the things that strikes me is, again, how often we're seeing alcohol speed And some of the other factors that lead into some of the safety issues that we're seeing and

00:19:25.000 --> 00:19:53.000

What steps can we take as an organization at JPAC and Metro and how we think about our safety dollars, how we're applying those for a number of programs that Metro, ODOT, the cities and counties are supporting today, and how do we make sure that we're maximizing the efficiency and effectiveness of those programs to really help tackle some of these things that are really more serious than I think any of us think about unless you're really staring at that data and you recognize how often these factors are

00:19:53.000 --> 00:19:55.000

Part of what's happening out there. Thanks for just allowing me to talk about that for a minute.

00:19:55.000 --> 00:20:07.000

That's right. Of course, thanks. And Mayor Delane, I do want to say we've had a lot of great chat already in the meeting, but please, if you could keep it brief.

00:20:07.000 --> 00:20:14.000

Yeah, first I want to thank Ryan, acknowledge his group for putting out these rapid flashing beacons.

00:20:14.000 --> 00:20:18.000

I think they do really give us an opportunity to try to make a difference.

00:20:18.000 --> 00:20:26.000

But I think also as I drive through our region and our area We need something more on education side.

00:20:26.000 --> 00:20:31.000

The number of times I approached the rapid flashing beacons in Forest Grove, Cornelius.

00:20:31.000 --> 00:20:37.000

Anywhere in Washington County. And have pedestrians crossing within half a block of them.

00:20:37.000 --> 00:20:42.000

That there's an educational element. I think it goes much to what Ryan was talking about, about bad choices.

00:20:42.000 --> 00:20:48.000

So we need to think about what we're doing about the education, help people understand the why.

00:20:48.000 --> 00:20:53.000

Why is it so important that they use these things? That's all I wanted to chime in. Thanks, Chair, for the indulgence.

00:20:53.000 --> 00:21:10.000

Of course. Right. Well, thank you to the staff for our regular presentations. I do appreciate the the level of interest in our safety and in transit and how we continue to make that better. That's the point of why we do these and why we continue to highlight them.

00:21:10.000 --> 00:21:16.000

So I think the conversation is very welcome. Some quick updates from me.

00:21:16.000 --> 00:21:29.000

First on the transportation package. As you all know, the Oregon legislature is contemplating a package In this 2025 legislative session.

00:21:29.000 --> 00:21:42.000

In preparation for the package and knowing that the region is more successful at achieving its priorities when we speak in one voice about the level of investment that we would like to see happen here in the region.

00:21:42.000 --> 00:21:53.000

You will recall that JPAC did develop a packet of regional priorities that we have been sharing in Salem.

00:21:53.000 --> 00:22:00.000

I ask that you please take a look at the memo in the packet for an update on the status of this work.

00:22:00.000 --> 00:22:07.000

Since staff has been just hard at work in Salem advancing these priorities.

00:22:07.000 --> 00:22:14.000

Another important update is We are hosting a special JPAC meeting next month.

00:22:14.000 --> 00:22:22.000

On Thursday, May 22nd. And this is going to be an online workshop.

00:22:22.000 --> 00:22:35.000

To learn more about the RFFA Step 1A projects. At our last meeting, folks had mentioned that they would really like to some presentation and discussion time.

00:22:35.000 --> 00:22:51.000

On each of the five projects that are presented in the scenario, whether that's Burnside Bridge or 82nd Avenue or Montgomery Streetcar Sunrise Corridor. So my understanding is that staff from each of those projects will have an opportunity to present and answer questions on projects.

00:22:51.000 --> 00:22:56.000

And that, again, is in response to requests from this body.

00:22:56.000 --> 00:23:04.000

And you should have received an invitation. So please make sure on your calendar that you let us know if you'd like to attend.

00:23:04.000 --> 00:23:10.000

Okay, so on to our consent agenda. We do have three items on the consent agenda.

00:23:10.000 --> 00:23:30.000

Commissioner Savas did inform me at the start of the meeting that he would like to pull one item from the consent agenda. So I want to look to Michelle and or Ted just to make sure that uh we procedurally here, we don't make any mistakes as to how I move this.

00:23:30.000 --> 00:23:34.000

Well, I could also just provide some clarification before asking Michelle about procedure.

00:23:34.000 --> 00:23:35.000

Okay.

00:23:35.000 --> 00:24:00.000

I think the issue that Commissioner Savas raised was raised by Clackamas County and smart transit agency regarding representation of transit agencies at JPACT. And that issue was raised as part of the US Department of Transportation's certification process of us as a metropolitan planning organization.

00:24:00.000 --> 00:24:20.000

And so at the time response to that was that once the USDOT reported back on our certification that we would then talk about that specific issue at JPACT, We did just receive a certification on Friday, and so Metro staff has been looking to

00:24:20.000 --> 00:24:38.000

Figure out when we could fit the report back to JPACT on that certification process into our JPACT agenda and was intending on Specifically addressing that specific issue as part of the report back so I don't know if Commissioner Savas, if you would be willing to

00:24:38.000 --> 00:24:44.000

Listen or hold off until we're actually prepared to report back on the whole certification process.

00:24:44.000 --> 00:24:49.000

And that transit representation issue that was specifically raised in that process.

00:24:49.000 --> 00:24:51.000

Commissioner Savas.

00:24:51.000 --> 00:25:05.000

Yeah, thanks, Ted. As I shared earlier with Chair Gonzalez, there was a commitment made by this group to bring this back to JPAC, us for a discussion and a resolution.

00:25:05.000 --> 00:25:24.000

So I appreciate the late information, but that does not negate the challenge that we have nor the commitment to resolve this and so You know, if I would like to pull it and follow through with our commitment to address it and not

00:25:24.000 --> 00:25:45.000

Not cause any further delay. We have a structural problem. You know, throughout not just here, but in other aspects of transit that we're trying to resolve and really frankly, it's on behalf of the citizens in the region who are paying for transit, who are not receiving service. So I think there's a

00:25:45.000 --> 00:25:55.000

Overwhelming commitment to meet the demands on behalf of those who are paying but not being served

00:25:55.000 --> 00:26:04.000

Okay, Commissioner. Looking at the Metro staff here so We do have three.

00:26:04.000 --> 00:26:10.000

Items on the consent agenda. There is a request to pull one.

00:26:10.000 --> 00:26:22.000

From the agenda for next meeting and so Looking at my agenda, we would move two items on consent which is Resolution number 25-5481.

00:26:22.000 --> 00:26:30.000

Which is a series of actions on the MTIP. And then also number two, the consideration of our meeting minutes for March.

00:26:30.000 --> 00:26:37.000

So if I could have a motion to move those two items on the consent agenda.

00:26:37.000 --> 00:26:45.000

Chair Gonzalez, I move to approve the consent agenda but withdraw item 4.2 and bring it back for further discussion.

00:26:45.000 --> 00:26:48.000

Okay, thank you. Can I get a second? Thank you, Commissioner.

00:26:48.000 --> 00:26:52.000

Second, I second.

00:26:52.000 --> 00:26:54.000

All right. All in favor, say aye.

00:26:54.000 --> 00:26:55.000

Bye.

00:26:55.000 --> 00:26:56.000

Right.

00:26:56.000 --> 00:26:57.000

I...

00:26:57.000 --> 00:26:58.000

Bye.

00:26:58.000 --> 00:27:00.000

Bye.

00:27:00.000 --> 00:27:13.000

Seeing no opposition. The motion passes unanimously. Thank you. And that item will return as a part of the presentation that Metro staff was planning to to bring at a future meeting. Thank you, Commissioner Savas.

00:27:13.000 --> 00:27:29.000

All right, now on to our discussion items, which includes uh the public hearing for the regional flexible funds public testimony hearing. Thank you to folks that have been patiently waiting for us to be able to get to this point.

00:27:29.000 --> 00:27:48.000

As folks recall. At the last JPAC meeting, we did refer a package for public comment a set of projects that could potentially be funded through through bonding a portion of our region's regional flexible fund allocation.

00:27:48.000 --> 00:28:02.000

Which we refer to as our FFA Step 1a One, the public parliament period also includes counties and cities applications for funding for projects to be funded through what is called Rafa step two.

00:28:02.000 --> 00:28:16.000

Today, we'll host a public hearing to gather input from the members of the public on projects identified And the step 1a1 bond and the local transportation products competing in the step two allocation process.

00:28:16.000 --> 00:28:28.000

Please also note that the agenda packet includes a variety of options for folks to share their thoughts on the process and the projects under consideration, including an online open house that runs through April 28th.

00:28:28.000 --> 00:28:37.000

And if you haven't looked at that open house It's really interactive and engaging on the internet. So I highly encourage folks to do that.

00:28:37.000 --> 00:28:47.000

So Grace is here to kick us off with this part of the of the presentation and agenda. Grace, I see you've joined us. I'll hand it off to you. Thank you.

00:28:47.000 --> 00:29:00.000

Thank you, Chair Gonzalez and members of JPACT for having me here this morning to introduce the 28 through 30 regional flexible fund allocation Public Testimony or public hearing opportunity.

00:29:00.000 --> 00:29:06.000

Just have a couple of short slides and then we'll hand it back over for Terry Gonzalez to open the public hearing.

00:29:06.000 --> 00:29:21.000

Next slide, please. So on March 26, Metro opened a public comment period for the 28 through 30 regional flexible fund new project bond proposal and the step two competitive allocation.

00:29:21.000 --> 00:29:32.000

The public comment period runs through April 30th, 2025. Members of the public are encouraged to participate and provide comment through the following formats.

00:29:32.000 --> 00:29:39.000

There's an online open house and survey on the regional flexible fund bond proposal, referred to as Step 1.1.

00:29:39.000 --> 00:29:44.000

An interactive map and survey on the step two applications received.

00:29:44.000 --> 00:30:00.000

Both of these surveys are also available in Spanish. Members of the public can also submit emails send us regular u.s postal service mail or pick up the phone.

00:30:00.000 --> 00:30:07.000

And lastly, there's today's public hearing. Next slide, please.

00:30:07.000 --> 00:30:22.000

So following the public comment period, Metro staff aims to compile the comments, identify the comment themes, and issue public comment reports for the bond proposal, as well as for step two in May in efforts to support the deliberations. These will be two separate reports.

00:30:22.000 --> 00:30:34.000

With the aim For JPAC and Metro Council to make a final decision on the regional flexible fund bond proposal and step two in July of this year.

00:30:34.000 --> 00:30:50.000

Next slide, please. And if there are any questions regarding the public comment or the regional flexible fund allocation in general, please feel free to reach out and contact myself. And with that, I will turn it over to Councilor Gonzalez.

00:30:50.000 --> 00:30:55.000

Thank you, Grace. So I will now open a public hearing on agenda item.

00:30:55.000 --> 00:31:04.000

2028, 2030 regional flexible fund allocation step 1a1 and step two of public testimony.

00:31:04.000 --> 00:31:09.000

Ramona, if you could please provide instruction on how the public can provide comment once again.

00:31:09.000 --> 00:31:15.000

And we'll ask folks too. Raise your hands and whatnot. Thank you.

00:31:15.000 --> 00:31:27.000

You chair. If you have not done so in advance, please sign up to testify by using the raise hand function in the reactions or more menus or by dialing star 9.

00:31:27.000 --> 00:31:32.000

When it's your turn to testify, I'll call your name or phone number.

00:31:32.000 --> 00:31:37.000

For those on Zoom, click accept to be promoted to a panelist.

00:31:37.000 --> 00:31:41.000

Your Zoom window will close briefly before you rejoin as a panelist.

00:31:41.000 --> 00:31:47.000

You can turn on your camera if you like. Testimony is limited to three minutes.

00:31:47.000 --> 00:31:57.000

And the timer begins when you begin speaking. Please state your name for the record before testifying. You do not need to give your physical address.

00:31:57.000 --> 00:32:06.000

If you know what projects you're specifically speaking about today. Please say that at the beginning of your testimony.

00:32:06.000 --> 00:32:12.000

I believe we have Councillor Brett Sherman. He's our first person to sign up today.

00:32:12.000 --> 00:32:14.000

Go right ahead.

00:32:14.000 --> 00:32:26.000

Thank you very much. And I'm actually pretty excited about having the full three minutes today. I really shortened it up kind of given where we've been in the past. So I maybe have an extra minute to chat with you guys. So I do appreciate that.

00:32:26.000 --> 00:32:32.000

Good morning, everyone. Char Gonzalez, committee members. Thank you for this opportunity to speak to you today.

00:32:32.000 --> 00:32:38.000

My name is Brett Sherman. I'm a Happy Valley City Councilor. I hold a number of committee responsibilities, including as an alternate for JPACT.

00:32:38.000 --> 00:32:44.000

And I'm here to testify in favor of funding the Step 1A Sunrise Quarter project at the full \$12.5 million.

00:32:44.000 --> 00:32:52.000

And to advocate for the associated Step 2 Highway 212, 224 Sunrise Bike Ped Facilities and interchange improvements.

00:32:52.000 --> 00:33:07.000

There are a number of solid projects that are under consideration, and it is imperative that we structure our public asks in a way that validates we are spending public money wisely. None of my comments today are meant to disparage any of the other projects in the region.

00:33:07.000 --> 00:33:19.000

It is critical that we receive the full \$12.5 million for Sunrise so that we can build on the momentum from the recently completed visioning and move this key corridor forward towards shovel-ready status.

00:33:19.000 --> 00:33:28.000

This project has been a regional priority for over 40 years, and an investment in this project demonstrates our commitment to making the region safer and more livable.

00:33:28.000 --> 00:33:35.000

Notably, they're related to 212, 224 interchange improvements will help to mitigate the risks of moving through what has been deemed a high injury corridor.

00:33:35.000 --> 00:33:56.000

In addition, it provides access to over 650 acres of buildable industrial and commercial lands And it lacks substantial affordable home building opportunities. It also benefits those who travel to and from the East, including commuters from Estacada and Sandy. So with that, I really do urge you to move these projects forward, and I appreciate today's time and consideration

00:33:56.000 --> 00:34:01.000

Thank you for allowing me to present.

00:34:01.000 --> 00:34:04.000

Thanks, Councillor Sherman, for coming.

00:34:04.000 --> 00:34:24.000

Next, we have Bob Hastings, and I'll be promoting him as a panelist.

00:34:24.000 --> 00:34:25.000

Hey, Bob, thanks for your patience.

00:34:25.000 --> 00:34:33.000

Good morning, JPAC committee, and thank you for the opportunity. I'm Bob Hastings.

00:34:33.000 --> 00:34:53.000

I am a member of the Citizens Advisory Design Group Serving for many years on serving earthquake ready Burnside Bridge project. And I just want to give you my endorsement of Multnomah County's request for funding through the funding for flexible funding process.

00:34:53.000 --> 00:35:00.000

The thing I wanted to emphasize for the committee is how engaged Multnomah County has been through this process.

00:35:00.000 --> 00:35:07.000

They um over 30 years of working on public works projects, mostly through trimet.

00:35:07.000 --> 00:35:13.000

They've learned a lot of lessons. From others bringing projects forward.

00:35:13.000 --> 00:35:18.000

It's an important project. It has had a lot of vetting.

00:35:18.000 --> 00:35:31.000

Both from citizens of all stripes and background areas. So I've been very impressed with the inclusiveness of Multnomah County on this process They've taken very seriously this opportunity.

00:35:31.000 --> 00:35:42.000

It's going to be a project that will be for an earthquake ready bridge not just serving the city of Portland, but the whole region from Gresham Providing traffic and transit.

00:35:42.000 --> 00:35:50.000

It also will provide a multimodal connections as well as good ADA connections for folks across the whole bridge.

00:35:50.000 --> 00:35:58.000

It's a project that's also going to provide a lot of economic development opportunities for folks in the city and the region.

00:35:58.000 --> 00:36:14.000

And in that case, those dollars that JPAC can provide will have a multiplier effect throughout the region. So with that, I'm not going to delve into the details But just an overall endorsement of their request. And thank you for the opportunity.

00:36:14.000 --> 00:36:24.000

Of course. Thank you, Bob.

00:36:24.000 --> 00:36:41.000

Okay, next we have Jill Rundle. Jill, I'm promoting you as a panelist.

00:36:41.000 --> 00:36:49.000

Good morning, panel. Thank you for allowing me to speak this morning. My name is Jill Rundle and I live, work, and spend meaningful time in the Sunrise Corridor.

00:36:49.000 --> 00:36:55.000

This is my community. It's where I raised my family, run my business, and invest my time and energy.

00:36:55.000 --> 00:37:01.000

I'm here today to express my strong and unwavering support for the Sunrise Gateway Corridor and the Highway 212 project.

00:37:01.000 --> 00:37:10.000

This is not just a transportation upgrade. This is a once-in-a-generation opportunity to transform a region that's waited far too long for a real investment.

00:37:10.000 --> 00:37:22.000

For decades, the people of Clackamas County have called for safer roads, better access, and more reliable infrastructure. The Sunrise Corridor Community Visioning Project captures that collective voice and this project is the tangible next step.

00:37:22.000 --> 00:37:33.000

This isn't just about getting from point A to point B. It's about unlocking access to jobs, reducing daily traffic headaches, and giving working families the safe, affordable, and efficient transportation options they deserve.

00:37:33.000 --> 00:37:38.000

It's about making sure our region grows in a way that's sustainable and inclusive.

00:37:38.000 --> 00:37:42.000

The Sunrise Corridor is brimming with potential. It's a vital hub for future economic development.

00:37:42.000 --> 00:37:46.000

But that potential won't be realized without the infrastructure that supports it.

00:37:46.000 --> 00:37:55.000

Right now, we're holding back opportunity. With this project, we can open the door to growth that benefits everyone, families, workers, developers, and local businesses.

00:37:55.000 --> 00:38:06.000

This is a win-win for our community and for Oregon, and I urge you to support the Sunrise Gateway Corridor Project. Let's invest in a future that's safer, stronger, and more connected for everyone who calls this place home.

00:38:06.000 --> 00:38:11.000

Thank you.

00:38:11.000 --> 00:38:12.000

Thank you. The next person who has signed up to speak is Gary Woods.

00:38:12.000 --> 00:38:15.000

Thank you so much, Jill.

00:38:15.000 --> 00:38:42.000

Gary, I'm promoting you as a panelist.

00:38:42.000 --> 00:38:51.000

Showing up here.

00:38:51.000 --> 00:38:52.000

There it is. I think Gary, Gary's here now.

00:38:52.000 --> 00:38:56.000

Okay, I'm going to move on to the next person. Michael. There we go.

00:38:56.000 --> 00:38:58.000

Great.

00:38:58.000 --> 00:39:07.000

Gary, you should be able to come off mute.

00:39:07.000 --> 00:39:08.000

Good morning. My name is Gary Woods. Can you hear me now?

00:39:08.000 --> 00:39:12.000 Hi. Yep.

00:39:12.000 --> 00:39:21.000

Okay. My name is Gary Woods and I would like to comment on the step two application that King City submitted.

00:39:21.000 --> 00:39:31.000

Or the west side trail segment one project I've submitted a lengthy written document, so I'll just summarize my main points.

00:39:31.000 --> 00:39:42.000

Number one, the project asks for building three roads All of these roads will be stubbed until an indefinite time sometime in the future, likely several years.

00:39:42.000 --> 00:39:49.000

For one of these roads at least, it will be many, many years. This is not a responsible use of the grant funds.

00:39:49.000 --> 00:39:58.000

Number two, the owners of 30% of the property covered by this grant are not a minimal to selling the property to King City for this project.

00:39:58.000 --> 00:40:05.000

I live in the Edgewater HOA and I've talked with my neighbors And this is a very controversial project.

00:40:05.000 --> 00:40:12.000

Which has a high possibility of requiring eminent domain to acquire the property.

00:40:12.000 --> 00:40:23.000

Number three, the Westside Trail, as originally planned can be built without additional property being purchased.

00:40:23.000 --> 00:40:45.000

Number four, the roads and trails are not tier one projects as the grant application states they are tier two application they're tier two And number five, the incorrect version of the west side trail layout was submitted with the grant application.

00:40:45.000 --> 00:40:55.000

Thank you for looking at the documents that I sent in. I think 22 pages and for allowing me to speak this morning.

00:40:55.000 --> 00:40:57.000

Thank you.

00:40:57.000 --> 00:41:22.000

Our next testifier is Michael Walter, and I'm promoting michael as a panelist.

00:41:22.000 --> 00:41:28.000

Good morning. My name is Michael Walter. From the city happy valley's Economic and Community Development Director.

00:41:28.000 --> 00:41:34.000

I'd like to echo everything that Councillor Sherman said, and I'm speaking to the same projects on the Sunrise Corridor.

00:41:34.000 --> 00:41:51.000

I served on the project management team and at times the technical advisory committee And I'd like to break my testimony down into kind of two sections. One is first wearing my hat as my position, the Economic and Community Development Director, and advocate for the

00:41:51.000 --> 00:41:58.000

Projects and projects focused mostly on what Councillor Sherman spoke to about the industrial area.

00:41:58.000 --> 00:42:15.000

This is called the Rock Creek Employment Center in the City of Happy Valley's plans it's been planned and studied extensively for nearly 20 years. It would benefit quite a bit from the corridor no matter what parts of the corridor might be funded.

00:42:15.000 --> 00:42:21.000

It will eventually see benefits to economic development in that area.

00:42:21.000 --> 00:42:28.000

Strongly advocate for that. Then I'm going to put my other hat on which is resident.

00:42:28.000 --> 00:42:38.000

Near the corridor living just off of 142nd avenue And also for my mother who lives in Chatterbrook.

00:42:38.000 --> 00:42:49.000

Manufactured home community, which is also in the corridor. And here I'd like to focus on local residents observations about safety.

00:42:49.000 --> 00:43:04.000

As many people know, the corridor has high maybe not fatalities, but high accidents, as Councilor Sherman spoke to And we've witnessed several of them.

00:43:04.000 --> 00:43:23.000

Even just recently. And as the committee explored at the very beginning with the ODOT data on crashes and et cetera, a lot of times The reason that we have crashes and accidents is because of driver behavior or error.

00:43:23.000 --> 00:43:29.000

And sometimes It's also the road design.

00:43:29.000 --> 00:43:35.000

As it interacts with other roads and signals. And this is the case, I believe.

00:43:35.000 --> 00:43:48.000

With the existing Highway 212-224. And so only some of these infrastructure related improvements will really lead to increased safety.

00:43:48.000 --> 00:43:57.000

I'd like to strongly advocate for that as well. And thank you very much for your time.

00:43:57.000 --> 00:44:11.000

Next person is Zachary Luridson. Zachary, I'm promoting you as a panelist.

00:44:11.000 --> 00:44:25.000

Good morning, folks. Can you see me hear me? There we go. Awesome. Good morning. Hello, Zachary Lawretsen. I'm from Oregon Walks. We're a pedestrian advocacy organization. We also host the 82nd Avenue Coalition. It's nice to see so many of you friendly faces.

00:44:25.000 --> 00:44:39.000

As you finalize your RAFA funding priorities, I really want to lift up 82nd Avenue specifically. I know many of you know 82nd Avenue well, and I want to highlight just a couple of reasons why that is deserved.

00:44:39.000 --> 00:44:46.000

82nd Halves has decades of challenges. It's a high crash corridor. It's had decades of paving. So there's intense heat islands effects.

00:44:46.000 --> 00:44:57.000

The sidewalk network is incomplete, often inaccessible. Bus line 72 has, as you know from your packet and information, some of the highest delay of any line in the entire system.

00:44:57.000 --> 00:45:06.000

And yet, and this is what's so important and yet In the face of these challenges, Line 72 has the highest ridership of any line in the entire state.

00:45:06.000 --> 00:45:23.000

And our constituents along 82nd Avenue are voting with their feet that transit is critical, even in the face of these challenges, it's incredibly critical. So if there's ever a chance and ever a place to prioritize transit and investment in transit. It would be here on 82nd Avenue and

00:45:23.000 --> 00:45:32.000

There's momentum on 82nd Avenue. Your dollars from RAFA will be matched from other transportation agencies and other projects.

00:45:32.000 --> 00:45:41.000

The 82nd Avenue Coalition is working with jurisdictions all around the corridor, around workforce, around housing, around tree canopy, around depaving, childcare.

00:45:41.000 --> 00:45:45.000

Things that make 82nd Avenue robust and really investing in folks.

00:45:45.000 --> 00:45:53.000

I know you get more asks than there are dollars. But please, please, please prioritize 82nd Avenue as you go through that prioritization process.

00:45:53.000 --> 00:45:55.000

Thank you.

00:45:55.000 --> 00:45:57.000

Exactly.

00:45:57.000 --> 00:46:03.000

Next is Dick Davis. I'm promoting you as a panelist.

00:46:03.000 --> 00:46:13.000

Thanks. And also, I do want to acknowledge folks, you'll see that we've updated the timer to 90 seconds. We have about, I think, close to 20 more people scheduled.

00:46:13.000 --> 00:46:19.000

And to help guide us through the agenda, we do have items on the other side of this.

00:46:19.000 --> 00:46:26.000

That we need to complete by 930. Thank you in advance for understanding that we're shifting the time block to 90 seconds. Thank you.

00:46:26.000 --> 00:46:28.000

Dick.

00:46:28.000 --> 00:46:52.000

Thank you. I am the chair of Portland Streetcar. I am here today to testify in support of bond funding for Excuse me, for the Montgomery park streetcar extension Which brings with it tremendous economic development potential and private sector support.

00:46:52.000 --> 00:47:00.000

This project presents an opportunity to replicate past streetcar successes to build thousands of units of new housing.

00:47:00.000 --> 00:47:06.000

And create a vibrant, walkable neighborhood close to the central city.

00:47:06.000 --> 00:47:24.000

The Montgomery Park Streetcar Extension is currently in the federal project development phase, which means in the two years The next two years, it will be ready to request federal funding to start construction.

00:47:24.000 --> 00:47:41.000

Applying the RFA bond funding to the funding plan uh will uh fill a crucial gap in local match and ensure the project is a competitive candidate for federal construction.

00:47:41.000 --> 00:47:48.000

Funds and leverages nearly 30 million in private sector support for the project.

00:47:48.000 --> 00:48:01.000

I hope you will consider the climate smart transit connection and broad community benefits This regional support for this project will provide.

00:48:01.000 --> 00:48:03.000

Thank you.

00:48:03.000 --> 00:48:06.000

Thank you. Right on time.

00:48:06.000 --> 00:48:36.000

Foreign bowling is next. Lauren, I'm promoting you as a panelist.

00:48:39.000 --> 00:48:44.000

Lauren, you should be able to speak now. No, we cannot hear you.

00:48:44.000 --> 00:48:50.000

No.

00:48:50.000 --> 00:48:51.000

Sorry.

00:48:51.000 --> 00:49:00.000

I'm going to move to the next person. Lauren, you work on your your speaker there on your end and we'll get back to you.

00:49:00.000 --> 00:49:08.000

The next person. After Lorne is... Tyler Smith.

00:49:08.000 --> 00:49:22.000

Tyler, I'm promoting you as a panelist.

00:49:22.000 --> 00:49:49.000

All right. Good morning. Morning, commissioners, mayors, counselors uh I'm Tyler Smith. I'm the vice president of ironworkers Local 29 and the chair of our political action committee I'm... Wanted to talk to you today just to galvanized support for the earthquake ready Burnside bridge

00:49:49.000 --> 00:50:11.000

Um this I personally, this project is kind of personal to me because I worked on the burnside bridge as like a new journeyman right after finishing or apprenticeship in, I believe it was 2005 Possibly 2004 but It was pretty cool. We were doing like some uh

00:50:11.000 --> 00:50:28.000

Seismic upgrade projects and working kind of in the guts of the piers burnside bridge and we found old rivets from when the project was first built you know a hundred years ago ish And... It's an amazing... It's an amazing bridge.

00:50:28.000 --> 00:50:34.000

But we need a new one. We know that we're not going to have these bridges.

00:50:34.000 --> 00:50:49.000

Aren't built to last when the big one hits. By building a new bridge, we'd really uh it would invest a lot in the next generation. We have a robust apprenticeship program.

00:50:49.000 --> 00:51:03.000

That you know we're trying to bring in lots of Young folks, women young folks people from the BIPOC communities, veterans. Anyhow, I guess I'm out of time, but I'm just saying, please support this project in the future.

00:51:03.000 --> 00:51:06.000

And thank you for your time.

00:51:06.000 --> 00:51:11.000

I'm trying to get folks on here a little bit faster.

00:51:11.000 --> 00:51:16.000

Diana Helm, I tried to, there you are, Diana Helm you're next.

00:51:16.000 --> 00:51:27.000

Thank you. Good morning, Chair Gonzalez and the rest of the JPAC committee. I appreciate your time this morning. My name is Diana Helm and I have lived, worked, played, shopped, eaten.

00:51:27.000 --> 00:51:42.000

And lived my life here for 30 years now in the Sunrise Corridor. I'm the former mayor of Damascus, and I'm here today to strongly support the Sunrise Gateway corridor, Highway

212 project, not just as a transportation project, but as a means for economic development.

00:51:42.000 --> 00:51:48.000

Clackamas County is growing, but economic opportunity isn't reaching every part of the region equally.

00:51:48.000 --> 00:51:54.000

The Sunrise Corridor is poised for growth, but we need the right infrastructure in place to make that happen.

00:51:54.000 --> 00:52:08.000

We have waited decades, right, Paul? Decades. For real investment in safety and transportation, and this project reflects the voices of residents, youth, small businesses, and underrepresented communities.

00:52:08.000 --> 00:52:16.000

This project will open the door for more housing development by improving access and reducing barriers for builders.

00:52:16.000 --> 00:52:30.000

It will create better mobility for our local workforce, especially those without cars, and it will support existing residents by reducing congestion and improving access to major job centers in the Clackamas industrial area.

00:52:30.000 --> 00:52:38.000

Many of our residents work in retail, healthcare, logistics, and education, and they need safe, reliable routes to get to their jobs.

00:52:38.000 --> 00:52:49.000

This project expands bike, pedestrian, and transit access while easing traffic for others. This project will create improvements that will benefit people every day.

00:52:49.000 --> 00:52:59.000

And I urge you to support this whole project. I've been involved for many, many years and would love to see the funding go through on this. Thank you for your time.

00:52:59.000 --> 00:53:04.000

Promise no. You're next.

00:53:04.000 --> 00:53:13.000

Good morning, Chair Gonzalez and JPAC members. My name is Thomas Ngo. I'm here to urge full funding for the 82nd Avenue Transit Project.

00:53:13.000 --> 00:53:36.000

I live just a block away from 82nd Avenue in Montevilla and serve on both TriMet's 82nd Avenue Community Advisory Committee and PBOT's Building a Better 82nd Avenue Community Advisory Group I grew up a few blocks away and I experienced the corridor's challenges daily. 82nd Avenue runs from the airport to Clackamas Town Center, serving some of Portland's most diverse and historically underserved neighborhoods.

00:53:36.000 --> 00:53:45.000

And it's one of the city's most dangerous streets. It's part of more than a dozen vulnerable road users have been killed here in the last decade.

00:53:45.000 --> 00:54:00.000

Now, PBOT's done an inventory of all the specific issues along 82nd Avenue that need to be addressed. And there's a lot of work that needs to be done to make 82nd Avenue

00:54:00.000 --> 00:54:06.000

Thanks, Thomas. I think you dropped off.

00:54:06.000 --> 00:54:08.000

Okay, I think Thomas dropped off. Yeah, but thank you, Thomas.

00:54:08.000 --> 00:54:13.000

I think for him if he comes back.

00:54:13.000 --> 00:54:18.000

So we have jay jones

00:54:18.000 --> 00:54:19.000

Hey, Thomas. Sorry, I think you dropped off for a little bit.

00:54:19.000 --> 00:54:22.000

Thomas is right here.

00:54:22.000 --> 00:54:29.000

Do you want to wrap up? You're on mute. Sorry.

00:54:29.000 --> 00:54:30.000

Do we want to...

00:54:30.000 --> 00:54:36.000

Sorry. Yeah, I'll submit written testimony as well, but I urge you to fully fund the 82nd Avenue Transit project request.

00:54:36.000 --> 00:54:44.000

It's shovel ready. It aligns directly with RTP's goals for equity, safety, and mobility. And thank you for your consideration and leadership.

00:54:44.000 --> 00:54:48.000

Thank you, Thomas.

00:54:48.000 --> 00:54:53.000

I think Jasmine should be here. Jasmine, you're next.

00:54:53.000 --> 00:55:02.000

Hi, good morning. Thank you for having me. My name is Jasmine Ko and I'll also be speaking on the support of 82nd Avenue.

00:55:02.000 --> 00:55:11.000

I am the community programs manager. Verde has been serving communities, building environmental wealth for around 20 years.

00:55:11.000 --> 00:55:19.000

And we are currently a part of the 82nd Avenue Coalition along with Oregon Walks, Pano and Unite Oregon.

00:55:19.000 --> 00:55:40.000

We're very excited that the 82nd Avenue corridor is being considered to be a recipient of these funds. It is such an essential transportation hub for many of our community

members getting to school and to work and As Zachary mentioned, line 72 has the highest ridership of any route and we have heard firsthand from

00:55:40.000 --> 00:55:47.000

Youth and families that they are waiting for buses because they're full, especially during peak hours.

00:55:47.000 --> 00:55:58.000

Many of our community members don't have access to personal vehicles. So it is uh yeah a very critical project to invest in excellent transit.

00:55:58.000 --> 00:56:12.000

And we are also investing in housing being developed in Coley. And so this would be augmented and further support our greenhouse gas emission goals by connecting housing, jobs, and transit.

00:56:12.000 --> 00:56:28.000

Anyways, I understand that there are limited funds and a lot of competing projects, and so we are very grateful for your consideration in 82nd Avenue and not just for our community, but for the greater region that 82nd Avenue serves.

00:56:28.000 --> 00:56:31.000

All right. Thanks so much.

00:56:31.000 --> 00:56:37.000

All right, Chair, we're going to try Lauren Bowling again and see if they were able to get their tech working.

00:56:37.000 --> 00:56:38.000

Can you hear me? Okay, sorry about that.

00:56:38.000 --> 00:56:39.000

Ah, yeah.

00:56:39.000 --> 00:56:41.000

Yes. Horn.

00:56:41.000 --> 00:56:56.000

Chair Gonzalez and JPAC members. For the record, my name is Lauren Bulling. The Ironworkers Local 29 would like to express our continued strong support for Multnomah County's regional flexible funding allocation request for the earthquake Ready Burnside Bridge project.

00:56:56.000 --> 00:57:12.000

Funding this project will create a modern bridge that advances both multimodal transit and safety while also creating family wage jobs for our region. As a local, we represent more than 1,300 journey level workers and 250 registered apprentices across Oregon and Southwest Washington.

00:57:12.000 --> 00:57:28.000

And we are proud of our partnerships with community groups like Constructing Hope and Portland Youth Builders to open opportunities for historically disadvantaged Oregonians. And I would just add on to that, more than 30% of our registered apprentices are people of color, women, veterans, or some combination of these groups.

00:57:28.000 --> 00:57:39.000

On the multimodal component, the Burnside Bridge is used by three TriMet bus lines, line 12, 19, and 20, and this accounts for nearly 15% of the total bus ridership in the region.

00:57:39.000 --> 00:57:47.000

On a side note, we are also running Senable 7-Eleven in the Oregon State Legislature right now, which is looking to update statute.

00:57:47.000 --> 00:58:07.000

And allow the use of automated traffic cameras and highway work zones when workers are present. So traffic fatalities and safety on the roads is incredibly important to our membership. Again, we just asked for the consideration and support of the earthquake Ready Burnside Bridge, RFFA request, and thank you for your time.

00:58:07.000 --> 00:58:11.000

Mark Lineman, you're next.

00:58:11.000 --> 00:58:18.000

Thank you. My name is Mark Linehan. I'm a resident of Portland. I'm here in support of the Prescott Project.

00:58:18.000 --> 00:58:33.000

Which will build bicycling and pedestrian improvements on Prescott in Northeast Portland from Route 72nd Street to across the I-205 area.

00:58:33.000 --> 00:58:42.000

And the reason I support this is I am a bicyclist. I cycled that route fairly often. And the reason I cycle it is it's one of the few ways to get across I-205.

00:58:42.000 --> 00:58:56.000

In that part of Portland, the best alternative option or the only really alternative option is kink Killingsworth and that's just way so busy then it's not at all a good route.

00:58:56.000 --> 00:59:05.000

This Prescott connection connects two main high poverty areas in the city, Cully and Park Rose.

00:59:05.000 --> 00:59:20.000

So it's a way to address providing transportation by bicycle for populations that may not be able to afford cars. It also has complementary function with respect to the 82nd Street project.

00:59:20.000 --> 00:59:31.000

Because it connects to 82nd in both directions from east and west and provides a way for people in those areas to get to the proposed improved bus lines on 82nd.

00:59:31.000 --> 00:59:44.000

The other alternative that RFA funds is considering is one on Gleason street But Gleason Street has two alternatives. One is Burnside, which is just south of it.

00:59:44.000 --> 00:59:52.000

And the other is Halsey, which is a little messy but still there. Whereas Killingsworth is, I'm sorry, Prescott is the only one further north.

00:59:52.000 --> 00:59:56.000

So that's why I think it should be funded. Thank you.

00:59:56.000 --> 01:00:00.000

Jay Jones, you're next.

01:00:00.000 --> 01:00:07.000

Okay, good morning. My name is Jay Jones. I'm the president and CEO of the North Clackamas Chamber of Commerce.

01:00:07.000 --> 01:00:23.000

I'm here today as support for the Sunrise Corridor and the 212 project I represent the regional chamber of Commerce that supports businesses in Oregon City, Happy Valley, Gladstone, Milwaukee, and unincorporated Clackamas.

01:00:23.000 --> 01:00:29.000

I also live, work, play, spend time in the Sunrise Corridor, like Diana Helms does.

01:00:29.000 --> 01:00:34.000

Why does this matter? It matters because this is one of the busiest freight routes in the state.

01:00:34.000 --> 01:00:38.000

And one of the highest concentration areas for jobs in our region.

01:00:38.000 --> 01:00:52.000

We must invest now to support the intended growth of the surrounding areas to support a bright future of our regional economy And so that people in this part of the region have alternatives to driving by improving access to transit.

01:00:52.000 --> 01:00:56.000

Another note is happy valley It's the fastest growing.

01:00:56.000 --> 01:01:02.000

Large city in the state. The infrastructure to get people moving in that area.

01:01:02.000 --> 01:01:10.000

This funding would increase safety equity, access to jobs schools, services, economic development.

01:01:10.000 --> 01:01:21.000

Youth and education in parks and open spaces. Please fully fund the \$12.5 million in funding for the Sunrise Corridor and the Sunrise Gateway.

01:01:21.000 --> 01:01:29.000

In the Highway 212 project So our community can move our community can move forward with investments we've been waiting for for decades.

01:01:29.000 --> 01:01:39.000

I rest back. Look, I made it. That's fantastic

01:01:39.000 --> 01:01:55.000

Amy Ferrara, you're next.

01:01:55.000 --> 01:02:17.000

Sorry about that. My name is Amy Ferrara and I'm here to support the sunrise 212 corridor. From 2006 to 2016, I worked along Highway 212 at Haven Spa and experienced what it was like for our vehicles and our hot tubs and things leaving and traveling along Highway 212.

01:02:17.000 --> 01:02:22.000

And since then, now I'm a mom of five. I have kids within the school district.

01:02:22.000 --> 01:02:50.000

They attend Taekwondo. One of my daughters works in the industrial park down on 212. And we've seen a significant change in the flow of traffic and how long it takes to get from one end to the other. I'm now in the real estate industry and see a full flood of folks moving into Happy Valley and Damascus areas and know that this project will be such an impact and very important on the growth of our local community. So I ask that you fully fund the

01:02:50.000 --> 01:02:55.000

Sunrise Corridor and Highway 212 project. Thank you.

01:02:55.000 --> 01:02:59.000

Thank you. And Todd?

01:02:59.000 --> 01:03:07.000

Hello, my name is Ian Todd. I am the vice chair of East Multnomah County Transportation Committee, as well as the City Councilor in the city of Fairview.

01:03:07.000 --> 01:03:12.000

And I'm here to offer support for the 223rd Avenue proposal.

01:03:12.000 --> 01:03:18.000

This actually dovetails and provides some synergy with already funded projects.

01:03:18.000 --> 01:03:22.000

That are happening that connect to it on Sandy Boulevard by Multnomah County.

01:03:22.000 --> 01:03:26.000

The project on Marine Drive and the main streets on Halsey project.

01:03:26.000 --> 01:03:36.000

There is a complete disconnect in bike lanes and sidewalks running from Halsey up north on 23rd.

01:03:36.000 --> 01:03:46.000

There is a fully funded safe routes to School project on the On the west side of that, that this would dovetail with and provide synergy.

01:03:46.000 --> 01:03:52.000

Blue Lake Park, which is a regional park at the north end of Fairview.

01:03:52.000 --> 01:04:00.000

Currently, there is no safe way to bicycle there. It is a high transit category.

01:04:00.000 --> 01:04:11.000

Corridor, it is also... an equity focus corridor And a lot of students need to be able to get down to Halsey and it is not safe.

01:04:11.000 --> 01:04:22.000

On either side. There is also issues with... a bottleneck where there is a undercrossing at the railroad that is being worked on.

01:04:22.000 --> 01:04:35.000

So we get a lot of bang for our buck regionally with this is how it fits with everything else we're doing. And I strongly urge funding for the 223rd project it will tie together and provide safety.

01:04:35.000 --> 01:04:37.000

Thank you.

01:04:37.000 --> 01:04:40.000

Thank you. Randall Friesen, are you here? Welcome.

01:04:40.000 --> 01:04:53.000

I am. Good morning, everybody. Good morning, Chair Gonzalez and JPAC members. Thank you for all you do to make improvements to our different counties throughout the Portland Metro and Southwest Washington area.

01:04:53.000 --> 01:04:59.000

My name is Randall Friesen. I'm from the Columbia Pacific Building Trades Council, and I'm here to speak about earthquake ready Burnside bridge projects.

01:04:59.000 --> 01:05:08.000

The Columbia Pacific Building Trades Council proudly represents over 20,000 skilled and construction trades professionals in the Portland metropolitan and Southwest Washington area.

01:05:08.000 --> 01:05:17.000

I'm here to express our full and enthusiastic support of EQRB's request of 25 million to find the optimal version of this vital project.

01:05:17.000 --> 01:05:30.000

The version that delivers the greatest public value. We are particularly proud that this project will be constructed using a project labor agreement, which will ensure the highest quality of work on time completion And adherence to the budget.

01:05:30.000 --> 01:05:39.000

This new bridge is far more than just a structure. It represents a significant investment in safer and more modern multimodal transportation facilities.

01:05:39.000 --> 01:05:49.000

It will serve all modes of transportation and crucially, enhance accessibility to the downtown core for all communities Especially those in traditionally underserved and disadvantaged.

01:05:49.000 --> 01:05:54.000

This includes essential improvements such as building ADA compliant sidewalks to connect with nearby transit stops.

01:05:54.000 --> 01:06:12.000

And social service providers, creating safer and better protected pedestrian and bicycle facilities directly on the bridge, preserving the existing dedicated bus lane, implementing permanent bicycle and pedestrian street improvements adjacent to the bridge, and strategically preparing the bridge for a future streetcar line.

01:06:12.000 --> 01:06:20.000

This multifaceted infrastructure project directly addresses several urgent community needs. And thank you for your time and consideration. Appreciate it.

01:06:20.000 --> 01:06:22.000

Thank you.

01:06:22.000 --> 01:06:35.000

I just want to quickly say Juan Pedro Moreno Almeida I have you signed up to testify and I see your hand is up. I've tried to promote you a couple of times and you've declined.

01:06:35.000 --> 01:06:43.000

I'm going to call up Sarah on her own. But one, Pedro, we'd love to try to get back to you. So we'll try one more time.

01:06:43.000 --> 01:06:46.000

Until then, it's Sarah's turn.

01:06:46.000 --> 01:06:54.000

Hi, good morning, folks. Thanks for the opportunity to weigh in here. I've been before you a couple of times as a TPAC member.

01:06:54.000 --> 01:07:03.000

And I just want to reiterate that I wish I had the luxury of parochialism right now, but I'm quite worried, honestly.

01:07:03.000 --> 01:07:15.000

We're looking at a statewide transportation package where I'm being told there isn't money for safety in part because we haven't been able to stand up regional tolling to pay for some major projects in the Portland metro region.

01:07:15.000 --> 01:07:22.000

I'm being told there isn't funding guaranteed for the safety programs that we're supposed to deliver next year because of the federal government.

01:07:22.000 --> 01:07:38.000

And I'm worried that we aren't able to operate with one voice as a region to set our priorities, be concise and be clear with the federal government that has no interest in supporting our proven solutions like capital transit projects.

01:07:38.000 --> 01:07:55.000

82nd Avenue, TV Highway. Portland Streetcar, which we know deliver catalytic returns on investment for people walking, biking, rolling who also depend on transit for housing delivery for jobs delivery, workforce development.

01:07:55.000 --> 01:08:03.000

I just want to say that I hope that we can remember why we have Metro beyond an MPO, why we invested in regional government.

01:08:03.000 --> 01:08:21.000

To think about projects that advance the interests of the whole beyond jurisdictional boundaries and really think carefully about leveraging every critical opportunity right now as we are faced with a challenging situation in the capital as we're faced with a challenging situation in DC,

01:08:21.000 --> 01:08:32.000

And really speak with one voice with clarity around our priorities now and to get us through the next couple of years. Thank you very much and I appreciate the opportunity to speak with you today.

01:08:32.000 --> 01:08:33.000

Thanks, Sarah.

01:08:33.000 --> 01:08:42.000

All right, Juan Pedro Moreno Almeida is here. And I believe the last one, if you are here to speak today, please raise your hand.

01:08:42.000 --> 01:08:43.000

Go right ahead.

01:08:43.000 --> 01:08:51.000

Good morning, Chair Gonzalez and members of the committee. My name is Juan Pedro Moreno, and I'm a lifelong resident of Hillsboro, Oregon.

01:08:51.000 --> 01:09:02.000

I'm here today to voice my strong support for funding the TV Highway Transit and Safety Project, which is currently being considered for 28 million in regional funds, which is just short of TriMet's 30 million request.

01:09:02.000 --> 01:09:24.000

Our \$30 million request for almost the last three years, I have been directly involved in efforts to develop and promote the TV Highway Equito Development Strategy, working alongside passionate community members and community-based organizations to ensure that the future development reflects the needs and the voices of those who live work, play and travel along this corridor, particularly those who have been historically

01:09:24.000 --> 01:09:36.000

Excluded from infrastructure planning and decision-making spaces. The TV highway corridor is home to many immigrants, families who are financially burdened, and essential workers who rely on public transportation every day.

01:09:36.000 --> 01:09:42.000

This project represents more than just infrastructure. It's about safety, dignity, and access.

01:09:42.000 --> 01:09:47.000

It's about making sure that transit is fast, reliable, and safe for people walking, biking, or riding the bus.

01:09:47.000 --> 01:09:56.000

By fully funding this project, you're helping ensure that improvements to the corridor are equitable, community driven, and responsive to the lived experience of those who know it best.

01:09:56.000 --> 01:10:10.000

Continued investment in TV Highway is an investment in our people, our neighborhoods, and our shared future. I urge you to allocate the full \$30 million requested. Let's not fall short of a transformational opportunity for our corridor and our community.

01:10:10.000 --> 01:10:31.000

Thank you so much for your time today. And I also did want to mention, I think there are a few other people that are looking to do testimony for specific transit and safety project. I'm not sure if they've gotten to raise their hands, but Maria Dolores, Maria Rodriguez, and Pee Wee Roginda, if you're here, please raise your hands. And thank you so much for being here as well.

01:10:31.000 --> 01:10:38.000

They see PoE and they will be next after, I think Mayor Lube, your hand is raised.

01:10:38.000 --> 01:10:40.000

Yeah. Hi, Mayor Lube. Thank you.

01:10:40.000 --> 01:10:46.000

Hi, everyone. Thank you so much. Good morning. My name is Heidi Lube. I am mayor of Tigard and also a JPAC alternate.

01:10:46.000 --> 01:10:59.000

I wanted to talk today and just express my appreciation for the RFFA process that has provided my community an opportunity to advocate for the critical connections that our service and for our residents and businesses.

01:10:59.000 --> 01:11:05.000

Our project, the North Dakota Street, which is also a Fano Creek Bridge Replacement Project.

01:11:05.000 --> 01:11:12.000

It's important as it's a key multimodal connector between neighborhoods and a response route for our first responders.

01:11:12.000 --> 01:11:22.000

The fact is this bridge is failing. If investment is not made by replacing the structure, it will be weight restricting, limiting its function for our emergency response route.

01:11:22.000 --> 01:11:32.000

The replacement bridge will be elevated to minimize flooding and reduce the environmental impact. It'll be constructed to current seismic standards, making it more resilient to shaking.

01:11:32.000 --> 01:11:39.000

The sidewalks and bike lanes on both sides of the bridge will facilitate safe movement for people walking and traveling by bicycle.

01:11:39.000 --> 01:11:44.000

And the new bridge will provide a multimodal link. Having trouble with that word today.

01:11:44.000 --> 01:11:52.000

Between residents and the regional trail system are Fano Creek Trail and the Washington Square Regional Center.

01:11:52.000 --> 01:11:57.000

We've been prioritizing this project for years and have been successful in securing a portion of the funding needed.

01:11:57.000 --> 01:12:10.000

But the \$8 million request will allow the project to be successfully constructed.

01:12:10.000 --> 01:12:12.000

Mayor.

01:12:12.000 --> 01:12:17.000

Poa, you're next.

```
01:12:17.000 --> 01:12:18.000
```

Morning.

01:12:18.000 --> 01:12:27.000

Good morning. Good morning, Sharon, members of the committee. My name is PUnjinda and I work with unite oregon.

01:12:27.000 --> 01:12:32.000

We serve as the convener of the TB Highway Coalition, Equity Coalition.

01:12:32.000 --> 01:12:38.000

And for the past three years, I have supported his work in an administrative role.

01:12:38.000 --> 01:12:46.000

I'm also a regular transit writer who depends on the Tualatin Valley Highway corridor to get where I need to go.

01:12:46.000 --> 01:13:02.000

The TBA Highway Transit and Safety Project is one of five candidate projects Being considered for regional flexible funding TriMet has requested 30 million for the project and the current allocation proposal is for 28 million.

01:13:02.000 --> 01:13:15.000

This investment would improve transit access and safety, enhance the rider experience, and help make service faster and more reliable, something our communities truly need.

01:13:15.000 --> 01:13:22.000

I want to acknowledge that a project of this scale is complex, but over these past few years.

01:13:22.000 --> 01:13:28.000

I have witnessed a strong commitment from everyone involved, metro staff.

01:13:28.000 --> 01:13:43.000

Trimet, CAUTI teams, elected leaders, community-based organizations, and especially community members who've all come to the table with the shared goal of making these corridors safer and more accessible.

01:13:43.000 --> 01:14:04.000

So this is not just about infrastructure. It's about supporting the people who rely on this corridor every day. Immigrants, essential workers, low income families, and so many others So thank you so much for your time and for the continued leadership in supporting this work.

01:14:04.000 --> 01:14:06.000

Thank you.

01:14:06.000 --> 01:14:27.000

Next, we have Maria. Maria Rodriguez Kwamazi.

01:14:27.000 --> 01:14:48.000

Iciones de infrextructura. Muchas personas y nuestra comorida especialment integrationos ingresos y personas mayores.

01:14:48.000 --> 01:15:04.000

Dependent, they'll transport the publicual largo de esta cartera este proyecto no solo mejor a la accesual transitos y no temiles seguridad experiencia de los suario el a confiabilidad del servicio. Cetra de tener hacer a seguras.

01:15:04.000 --> 01:15:17.000

Todo nosotros. La propuesta segula.

01:15:17.000 --> 01:15:26.000

Universión completa para que este trabajo tengan mayor impacto posible pi verdoamente reflex necesidades de nuestras comunidades.

01:15:26.000 --> 01:15:40.000

Gracias por suit considerar este inversión tan importante paler bien estar queen es vivimos y transitamos por esta reggión.

01:15:40.000 --> 01:15:46.000

Okay, Maria Dolores Torres, I believe, is our last one. Please raise your hands if I have missed you.

01:15:46.000 --> 01:15:49.000

Go ahead, Maria.

01:15:49.000 --> 01:16:06.000

Buenos dias presidente gonzales y miembros del comiten. Pollo en que nos brinden el pre supuesto completo para las mejoras a nuestro tibijawei.

01:16:06.000 --> 01:16:15.000

Que abarca el condado de Washington. Esto nosaría mayor seguridad en inclusividad para todos.

01:16:15.000 --> 01:16:29.000

Redución de congregion y mejora del fujo vehicular. Superficiabial.

01:16:29.000 --> 01:16:37.000

Expansion de haceras mejor seña alamiento. Y connectividad de rutas desarroll urbanos tenible.

01:16:37.000 --> 01:16:43.000

Estos mejores son fundamentales para construir una comunidad más segura accessible resiliente.

01:16:43.000 --> 01:16:49.000

Gracias por su tiempo y prosidar esta solicitud I put this on English on the chat.

01:16:49.000 --> 01:16:50.000

Thank you.

01:16:50.000 --> 01:16:53.000

Gracias maniadolores.

01:16:53.000 --> 01:16:57.000

Mr. Chair, we have no one else signed up to testify.

01:16:57.000 --> 01:17:03.000

Thanks. I did see Christina Delgado had raised their hand and then they were here, but maybe they left.

01:17:03.000 --> 01:17:09.000

Ask them in both the panelists and attendees column. I'm not sure.

01:17:09.000 --> 01:17:10.000

But I don't see them. If you're here Please do raise your hand.

01:17:10.000 --> 01:17:14.000

Okay.

01:17:14.000 --> 01:17:19.000

Or if you're in the panelists, go ahead and speak up.

01:17:19.000 --> 01:17:20.000

It's okay. Okay, great. Thank you.

01:17:20.000 --> 01:17:23.000

I don't think they're here.

01:17:23.000 --> 01:17:33.000

Seeing no further testimony, I will close this public hearing. Thank you to all that made the time this morning to share your thoughts with JPACT.

01:17:33.000 --> 01:17:46.000

We sincerely appreciate that. You weighing in on these projects that can have such a big impact on our region and our communities and our neighborhoods. So it's sincerely appreciated.

01:17:46.000 --> 01:17:53.000

You have until the end of the month. To provide more input if you did not have the ability to testify today.

01:17:53.000 --> 01:18:02.000

And the agenda packet and a quick Google search We'll show you how you can give us more feedback.

01:18:02.000 --> 01:18:13.000

We're going to move on to our agenda. Because we had our public hearing and we had a long list of people waiting to engage with us.

01:18:13.000 --> 01:18:24.000

I want to bring back the the UPWP element, TED I think that you have something to share about that.

01:18:24.000 --> 01:18:41.000

Yes, thank you, Chair. So yeah, so we've pulled the UPWP item off consent agenda. So I wanted to just do a brief explanation of the UPWP and then have a community discussion before requesting action today.

01:18:41.000 --> 01:18:48.000

I think many of you are familiar with the UPWP is for the Unified Planning Work Program.

01:18:48.000 --> 01:19:04.000

What this document is, is description of our transportation planning activities across the region And it's purpose, it's federally required and its purpose is to be able to describe all the planning activities for the upcoming year.

01:19:04.000 --> 01:19:14.000

And make sure that we are coordinating across those activities as best as possible for efficiency and good communication and good planning.

01:19:14.000 --> 01:19:24.000

It is something that we need to submit to the Federal Highway Administration and Federal Transit Administration for their review and approval.

01:19:24.000 --> 01:19:42.000

We have been requested by them to submit that document earlier this year to give them time, a little additional time Given the staff cutbacks that they are facing in their offices and the potential additional review time.

01:19:42.000 --> 01:19:56.000

That may be. Required from the new administration and the new planning directives coming out of the new administration. So we're trying to comply with that request and get this document submitted to them.

01:19:56.000 --> 01:20:07.000

So it has been submitted for your approval today. Again, it is not a budget document. It does not allocate any new funds. It is really just a planning coordination document.

01:20:07.000 --> 01:20:16.000

So with that, maybe I'll just open it up to committee questions and discussion, and then we can Move on.

01:20:16.000 --> 01:20:20.000

Thanks, Paul. Thanks, Ted. Sorry. Commissioner Savas.

01:20:20.000 --> 01:20:38.000

Yeah, well, Ted, I appreciate your explanation. It does not change actually the issue before us. And even when it came back before this exact matter. It was basically shelved So I don't know how many years has gone by.

01:20:38.000 --> 01:20:51.000

Where this particular issue about transit representation has been I delayed, kicked, not really addressed. And I really believe, and I will go back to the minutes.

01:20:51.000 --> 01:20:59.000

If I need to, I don't think I have to. I think a number of us recall that this would come back for discussion, for resolution.

01:20:59.000 --> 01:21:05.000

And I don't set the agenda and I'm not being critical of the chair here.

01:21:05.000 --> 01:21:28.000

But if that was missed, then that's not That does not change the issue. The issue is really important for, you know, if you just listen to the public testimony, it's very clear that transit is a big component For a number of reasons, whether it's safety, it's climate, it's our goals as an MPO. And that to me is the relevant piece.

01:21:28.000 --> 01:21:37.000

So I respectfully request that we honor what we committed to do and follow through.

01:21:37.000 --> 01:21:43.000

Yeah, so again, I think I I think I tried to explain this earlier, Commissioner. I'll try it one more time.

01:21:43.000 --> 01:21:51.000

That issue was raised during the certification of the Metropolitan Planning Organization process.

01:21:51.000 --> 01:22:04.000

Which is a separate process from the look and review of the annual Unified Planning Work Program. So it has always been our intent as staff. We said that we would commit to bringing the issue back.

01:22:04.000 --> 01:22:14.000

When we reported back on the federal certification process. As I mentioned, we did just receive the report, the federal certification report on Friday last.

01:22:14.000 --> 01:22:23.000

And since receiving that, we have been in internal discussions about how to fit that report back into the JPAC report or JPAC work program.

01:22:23.000 --> 01:22:28.000

Since we now have that report in hand. And it is our intent to bring that issue up.

01:22:28.000 --> 01:22:36.000

When we report back on the certification process, which again is not the same thing as the unified planning work program.

01:22:36.000 --> 01:22:47.000

Ted, what is the the urgency for needing to approve the plan today. What happens if we're not able to approve the plan?

01:22:47.000 --> 01:23:05.000

Yeah, so the approval of the plan that we submit to USDOT or to Federal Highway Administration and Federal Transit Administration is that they must then review it and approve it before we are then eligible to receive our planning funds, transportation planning funds back to the region.

01:23:05.000 --> 01:23:20.000

And they, as I mentioned, requested a little more time this year for that approval process. If they don't approve it in time, then we can't enter into an agreement with Oregon Department of Transportation.

01:23:20.000 --> 01:23:33.000

And Federal Highway Administration to receive our transportation planning funds. And so we typically wrap that up and get approval of that IgA before the start of the fiscal year, which begins July 1st.

01:23:33.000 --> 01:23:37.000

And so if we delay and don't give them enough time to review and approve it.

01:23:37.000 --> 01:23:43.000

We could have a delay in actually having our transportation planning funds available to us.

01:23:43.000 --> 01:23:47.000

For the next fiscal year's work program.

01:23:47.000 --> 01:24:04.000

Thanks, Ted. So I think, Commissioner i think there's Do you recall the conversation that we had about having this conversation um what I'm hearing from staff is that we are having that conversation. That conversation will be had as a part of this

01:24:04.000 --> 01:24:21.000

Certification report and certification report part of our broader work plan and also part of how we are actively governing, I think, through this RAFA process as well. I think that's a an example of those lessons learned.

01:24:21.000 --> 01:24:43.000

And I think trying to think use the UPWP as a vehicle for that conversation i think there might be a misconnection, I think is what I'm seeing and so I would... hearing from the staff and the importance to have that plan approved, but also having a conversation that we will have

01:24:43.000 --> 01:24:46.000

I think that we can treat them as two separate items.

01:24:46.000 --> 01:25:00.000

But recognizing the importance to improve this. And get it to federal highways. But anyway, do you see you have your hand up and they would like to see if we could get this moving because we do have two more items.

01:25:00.000 --> 01:25:12.000

Well, Chair, respectfully, I just want to just bring us all back to And I don't have the exact dates, but I can easily provide that. But if you recall.

01:25:12.000 --> 01:25:30.000

When you sent, Chair, when you sent out that email to everyone with your issue that we should go through JPACT, before we signal anything or send a message to The UPWP, the FHWA, all the agencies involved here. On a matter like this.

01:25:30.000 --> 01:25:52.000

Basically, we were criticized for doing what a email from jpac staff weeks prior said an invitation to send in directly to UPWP to the fhwa That's submission so we followed Staff's advice and sent that that communication to them.

01:25:52.000 --> 01:26:00.000

Later, you send an email critical of us for doing that now And then we agreed to bring this back.

01:26:00.000 --> 01:26:16.000

Now we're told we're not going to bring it back. We're just going to submit it and approve it. So I'm sorry but there's a procedural issue here and we're not being consistent with what the messages from JPAC or Metro. I don't know which staffer

01:26:16.000 --> 01:26:21.000

Who's representing JPAC and who's representing Metro here, but I'm getting conflicting messages here.

01:26:21.000 --> 01:26:30.000

Commissioner, the matter that we discussed a few months ago was related to the MPO certification process.

01:26:30.000 --> 01:26:46.000

Not the UPWP. So those are different things. And what I'm trying to land and connect here. And I understand and i understand the process that we talked about and that we are going to see through at jpac here i see them as two separate things.

01:26:46.000 --> 01:26:54.000

The MPO certification process, as Ted has shared We are talking about it. It is coming to us.

01:26:54.000 --> 01:27:12.000

I'm sharing it, staff is sharing it. But the UPWP is not the MPO certification conversation that we talked about, which is also the nexus for for representation and how we make decisions around that.

01:27:12.000 --> 01:27:20.000

So I hope that you can get there with me right now on that.

01:27:20.000 --> 01:27:35.000

Chair, as I read the agenda there, exhibit b It says Metro 2025 self-certification for UPWP legislation i mean I, you know, I I'm struggling here.

01:27:35.000 --> 01:27:39.000

Okay. Councillor Lewis.

01:27:39.000 --> 01:27:50.000

Sure, thank you. I do believe that the connection here is that in order to have a UPWP And a body must be recognized.

01:27:50.000 --> 01:28:00.000

We are recognized now as an MPO thanks to the letter that came last week. Would this conversation be any different if we hadn't received that letter last week?

01:28:00.000 --> 01:28:18.000

That's... probably not the case because we would be going off of our previous recognition of status. So I think it is appropriate to move forward with UPWP But I do think that Commissioner Savas is bringing up that there is no scheduled

01:28:18.000 --> 01:28:35.000

Process for JPAC membership evaluation. So that's something that I commit to bringing forward to our agenda setting meetings and work with you, Chair, to make sure that I'm helping bridge the gap of that expectation because I think it will be a larger conversation.

01:28:35.000 --> 01:28:48.000

The question I have is UPWP was talked about at TPAC, and I'm curious if we could get a little bit more texture about TPAC did this connection to status come up at TPAC?

01:28:48.000 --> 01:28:56.000

And also I see Mayor McInery Ogle has a line item in the chat.

01:28:56.000 --> 01:29:03.000

So questioning if that edit had come up before and was dropped or if this is a new edit.

01:29:03.000 --> 01:29:09.000

I'm curious just how deep TPAC got into this discussion.

01:29:09.000 --> 01:29:10.000

Yeah, so... Oh, sorry, you want me to respond?

01:29:10.000 --> 01:29:14.000

Thanks, Councillor. Please go ahead, Tabia.

01:29:14.000 --> 01:29:32.000

Yeah, so some great points by counselor lewis um TPAC did recommend the UPWP as proposed, and it does include references to our coordination with the Southwest Regional Transportation Council.

01:29:32.000 --> 01:29:44.000

So it is relevant to the comments that Mayor McIner has put into chat, and I can get to those in just a moment.

01:29:44.000 --> 01:29:53.000

And it is, but as it is TPAC took this issue up.

01:29:53.000 --> 01:30:01.000

The UPWP, we had not received our certification yet. We don't know when the exact dates when we're going to get the certification.

01:30:01.000 --> 01:30:10.000

Back from USDOT, which is why we wait to actually schedule the follow-up conversation until we know we have it in hand and then we schedule up that conversation and report back on that.

01:30:10.000 --> 01:30:22.000

And the issues raised in that certification process. There is in the UPWP a section that talks about how we have responded to previous certification reports.

01:30:22.000 --> 01:30:29.000

In terms of how the planning work program has followed up on the recommendations in those reports.

01:30:29.000 --> 01:30:41.000

But this year's UPWP has not had the opportunity to respond yet to the new one, to the new certification, which is why there's no discussion in there at this point.

01:30:41.000 --> 01:30:53.000

So TPAC, again, approved recommendation of this document as is. Reporting back on our future planning activities, but also on the prior certification.

01:30:53.000 --> 01:31:06.000

But it is the normal process for us to when we get a new certification is to review that, review it with TPAC and jpac and address the issues brought up in it.

01:31:06.000 --> 01:31:21.000

And one of those issues will be this issue brought up by Clackamas County and Clackamount County agencies on transit representation. And so that will be scheduled that discussion will be scheduled as we report back this summer.

01:31:21.000 --> 01:31:40.000

Just one more item is that if we don't get approval of the UPWP, These are transportation planning funds not only for Metro, but for any agency that's receiving federal transportation funds in the region. So it would restrict our ability to actually get that

01:31:40.000 --> 01:31:47.000

Reporting back done and have those future conversations if we don't approve this year's UPWP.

01:31:47.000 --> 01:31:54.000

Thanks, Ted. So the I understand we've had a conversation on this.

01:31:54.000 --> 01:32:20.000

What I see is a very important need for us to approve the UPWP We're going to schedule a continued conversation certification, which is part of the plan And including the elements that Commissioner Savas has brought up and that also JPAC talked about, I believe, in December, if I remember correctly, or January.

01:32:20.000 --> 01:32:27.000

I do see hands up, Commissioner Savas and then Mayor Delane. And then I will ask for a motion.

01:32:27.000 --> 01:32:32.000

For us to approve the item that was pulled from consent. So Commissioner Savas.

01:32:32.000 --> 01:32:46.000

Yeah, I just want to point out that the recording of this meeting back then will show that staff And the chair made an obligation to bring this back this time this particular time of the year.

01:32:46.000 --> 01:32:53.000

You know, April, May. And here we are, and it had not come back.

01:32:53.000 --> 01:33:07.000

So the timing, now we're in conflict again. So the timing is not consistent with what we were told when this item was I'm committed to bringing back. So there's a lot of inconsistency here. I will be voting no.

01:33:07.000 --> 01:33:11.000

And I will take every step I can to elevate this.

01:33:11.000 --> 01:33:14.000

Thank you.

01:33:14.000 --> 01:33:18.000

Okay, thanks, Commissioner. Mayor Delane.

01:33:18.000 --> 01:33:43.000

Maybe you can share Commissioner Lewis mentioned the letter. Has there been some change in our status or question of our status of how our MPO is configured the necessity of the basically the jackpack Metro Council to come into concurrence for agreements on such items as the MPO?

01:33:43.000 --> 01:33:47.000

Thanks for the question, Mayor. Going to look to Tad for this.

01:33:47.000 --> 01:33:50.000

I'm sorry, Mayor, could you repeat the question one more time?

01:33:50.000 --> 01:34:14.000

Commissioner Lewis mentioned the letter. Has there been some change in our status My understanding is to form the MPO agreement, we have to have JPAC agree and Metro agree concurrently, right? It's kind of like a house and senate kind of thing. Is our status somehow changed on that? Is there something from this letter? I'm not aware of the letter, so I'm trying to understand if our

01:34:14.000 --> 01:34:15.000

Our duality relationship has changed. So can you expand on that at all?

01:34:15.000 --> 01:34:19.000

Yeah. Sure.

01:34:19.000 --> 01:34:26.000

So yes, the recommendation letter that did come in certifying our MPO process.

01:34:26.000 --> 01:34:38.000

And... And again, like I said, we received that on Friday. We're still digesting all of the recommendations and corrective actions that are included in it. And we'll be reporting back to you on those.

01:34:38.000 --> 01:34:46.000

But it has not fundamentally changed our MPO process or our JPAC Metro Council relationship in terms of that decision making.

01:34:46.000 --> 01:34:54.000

Okay, so we can proceed. Previously, it sounds like there's some It's spicy when you bring up the words corrective actions. So hopefully we can be brought into the loop as the JPAC reps to help understand this. Thank you. 01:34:54.000 --> 01:35:00.000

Yes.

01:35:00.000 --> 01:35:03.000

Yep. And that is our intent, yes.

01:35:03.000 --> 01:35:13.000

Yeah, of course. Thanks, Mayor. And I understand that there's there's this energy for this conversation around representation.

01:35:13.000 --> 01:35:25.000

Which I recall that conversation i don't i don't feel like I am in contradicting myself from what I've said in the past and if i am I would like to know that.

01:35:25.000 --> 01:35:33.000

But I do see the UPWP and this broader conversation around representation and the MPO certification process.

01:35:33.000 --> 01:35:36.000

As a much longer arc of a discussion that we're having.

01:35:36.000 --> 01:35:54.000

At JPACT. Using the UPWP per se in this kind of technical approval does not feel like the right area for me to to necessarily hold that up. And so I am hearing direction from my staff that this is important to approve today.

01:35:54.000 --> 01:36:01.000

And so I would entertain a motion from JPAC. And hope that we can get it moving forward on approval.

01:36:01.000 --> 01:36:14.000

And with a sequence of conversations following up to address the items that Commissioner Savas has raised on behalf of of his constituents.

01:36:14.000 --> 01:36:33.000

So I would entertain a motion. For resolution number 25 5466 for the purpose of adopting The fiscal year 2526 unified planning work plan and certifying that the metro area is in compliance with the federal transportation planning requirements.

01:36:33.000 --> 01:36:35.000

Stovemove, Stovall.

01:36:35.000 --> 01:36:36.000

Second, something.

01:36:36.000 --> 01:36:42.000

Thanks, Mayor. Thank you. Moved by Mayor Stovall and seconded by Councillor Simpson.

01:36:42.000 --> 01:36:49.000 Michelle, do we need to call roll here?

01:36:49.000 --> 01:36:51.000

Yes, that would be best. Thanks.

01:36:51.000 --> 01:36:55.000

Okay, great. I'm going to ask Ramona or Georgia to please call roll.

01:36:55.000 --> 01:37:03.000

I'll be happy to do that. Commissioner Singleton, are you still with us?

01:37:03.000 --> 01:37:04.000

Okay. I?

01:37:04.000 --> 01:37:08.000

l am I.

01:37:08.000 --> 01:37:09.000

Commissioner Fai. Commissioner Savas.

01:37:09.000 --> 01:37:13.000

Yes.

01:37:13.000 --> 01:37:15.000

No.

01:37:15.000 --> 01:37:24.000

Is Commissioner angelina marina with us still I think we've lost her.

01:37:24.000 --> 01:37:26.000

I'm sorry. Hi.

01:37:26.000 --> 01:37:27.000

Right. Mayor Stovall. Mayor DeLean.

01:37:27.000 --> 01:37:29.000

Thanks, Council.

01:37:29.000 --> 01:37:33.000

Bye.

01:37:33.000 --> 01:37:34.000

Mayor Bott. Ryan Winsheimer.

01:37:34.000 --> 01:37:35.000

Bye.

01:37:35.000 --> 01:37:43.000 Hi.

01:37:43.000 --> 01:37:44.000

Might have lost Ryan.

01:37:44.000 --> 01:37:47.000

Sam Basu.

01:37:47.000 --> 01:37:49.000

I...

01:37:49.000 --> 01:37:56.000

Emerald Abogue. Ali M Ezra. Oh, he's not here. Ali's not here, is he?

01:37:56.000 --> 01:37:57.000

Okay. Okay, yes. Thank you. I thought you'd dropped off.

01:37:57.000 --> 01:38:01.000

Amy.

01:38:01.000 --> 01:38:04.000

Councillor Lewis. Councillor Simpson.

01:38:04.000 --> 01:38:07.000

Hi.

01:38:07.000 --> 01:38:08.000 Hi.

01:38:08.000 --> 01:38:14.000 Levin Ruck.

01:38:14.000 --> 01:38:20.000

Devin, are you still with us? I see that in there.

01:38:20.000 --> 01:38:22.000

Okay. Mayor McInerney Ogle. Scott Patterson.

01:38:22.000 --> 01:38:28.000

Hi.

01:38:28.000 --> 01:38:29.000

Aye.

01:38:29.000 --> 01:38:35.000

Right. I believe that's everyone. And it passes.

01:38:35.000 --> 01:38:53.000

Thanks, Ramona. And thanks, everyone, for the conversation. Regionalism is something that we need to work on every single day and Those are the values that we commit to by showing up to jpac then That means that having hard conversations is an important part of that.

01:38:53.000 --> 01:39:09.000

And so I appreciate that. Commissioner Savas for continuing to voice what's important to you. And I think that we share that same level of interest in addressing those those items and for everyone for leaning into discussion.

01:39:09.000 --> 01:39:31.000

We will now move on to our Next item, which is federal surface transportation bill reauthorization Which will cover some of the initial regional priorities Betsy Emery is going to make a presentation Betsy was supposed to start around 835 and so

01:39:31.000 --> 01:39:46.000

It's likely that this conversation will be shortened. And we also had a TV highway lpa update which I think is probably being bumped as well, but it depends as to how this conversation goes. So anyway.

01:39:46.000 --> 01:39:58.000

Thank you, everyone. Yeah, I'll try to cut this down a bit in terms of my talking points. So we might just flow through a couple of slides.

01:39:58.000 --> 01:40:05.000

Georgia, I think, has the slide deck. It might be up. Oh, it is up already. I just have too many screens. Okay.

01:40:05.000 --> 01:40:29.000

Let's get started. So good morning, JPAC members. I'm Betsy Emery, Metro's Federal Affairs Advisor. I'm here today to present a draft set of regional priorities for the Federal Surface Transportation Reauthorization bill There's been some unexpected movement on this topic on the Hill, and that's really causing us to move much more quickly in creating these priorities. The House Transportation Committee opened their portal

01:40:29.000 --> 01:40:35.000

For organizations to submit proposals for their consideration for this bill.

01:40:35.000 --> 01:40:40.000

And they're working on a really fast timeline. The deadline that they've announced is April 30th.

01:40:40.000 --> 01:40:47.000

So that's really causing us to shift the original timeline that we had presented up quite a bit.

01:40:47.000 --> 01:40:57.000

And so to accommodate this accelerated timeline, I've worked closely with staff from the many different jurisdictions that are represented at this table.

01:40:57.000 --> 01:41:00.000

To co-create a draft set of priorities that I'm going to present today.

01:41:00.000 --> 01:41:09.000

And so I'm looking for a robust discussion, looking forward to that so that we can make sure that JPEG's priorities are well represented in that submission.

01:41:09.000 --> 01:41:15.000

Next slide. The surface transportation, next slide.

01:41:15.000 --> 01:41:24.000

Okay, here we are. The Service Transportation Reauthorization bill is the legislation that renews the Federal Surface Transportation Programs.

01:41:24.000 --> 01:41:32.000

This legislation sets all policies, priorities, and funding levels for all USDOT programs for multiple years.

01:41:32.000 --> 01:41:43.000

It extends, removes, or creates the vast majority of our federal transport programs directs how the money will be divided up and regulates how agencies are allowed to spend it.

01:41:43.000 --> 01:41:54.000

The reauthorization typically occurs every four to six years. The current bill, which is the bipartisan infrastructure law, expires in September 2026.

01:41:54.000 --> 01:42:06.000

And given the very large scope of the bill, short-term extensions are very common. Many experts are anticipating that this reauthorization will be delayed as well.

01:42:06.000 --> 01:42:15.000

And that's because the bipartisan infrastructure law expires basically right before a high stakes midterm election.

01:42:15.000 --> 01:42:22.000

Even though it might be delayed, I think it's really important that we prepare a set of priorities because hearings are underway and the portal is already opened.

01:42:22.000 --> 01:42:30.000

And this is going to be a year-long process. So we should start to get things on paper. So we have guidance in terms of how we talk to our congressionals.

01:42:30.000 --> 01:42:40.000

Next slide. The surface transportation bill is directly negotiated in two committees, and we are lucky to have Oregon representation on both.

01:42:40.000 --> 01:42:48.000

The House Transportation Committee, which Rep Hoyle serves on, has broad oversight over a majority of the bill.

01:42:48.000 --> 01:42:55.000

The Senate Environment and Public Works Committee, which Senator Merkley serves on, has authority over the highway components.

01:42:55.000 --> 01:42:59.000

Oregon and our region have benefited from having long tenured leadership.

01:42:59.000 --> 01:43:21.000

On both of on the House Transportation Committee, especially, having Rep DeFazio as chair coupled with Rep Blumenauer's dedication to transit gave Oregon a very powerful voice in the bipartisan infrastructure law. And while Oregon continues to have good committee representation, those retirements mean that we're no longer represented in committee leadership.

01:43:21.000 --> 01:43:32.000

Next slide. The transportation bill tends to be very large, so negotiations take time. With Republicans holding majorities in Congress and the White House.

01:43:32.000 --> 01:43:37.000

The bill is likely, it will largely reflect those policy priorities.

01:43:37.000 --> 01:43:41.000

There is an overall sense that top line funding levels will decrease.

01:43:41.000 --> 01:43:48.000

We are anticipating possible reductions in discretionary grant programs, especially those that focus on climate.

01:43:48.000 --> 01:43:57.000

Conversations on the Hill are already underway. The House and Senate committees have begun holding hearings on this topic and a few themes are starting to emerge.

01:43:57.000 --> 01:44:02.000

First, there's alignment that the next bill needs to emphasize safety and reliability.

01:44:02.000 --> 01:44:13.000

In the transportation network. Members of Congress on both sides have a lot of frustration about how long it has taken to get bipartisan infrastructure law dollars out the door.

01:44:13.000 --> 01:44:19.000

There's consensus that the rollout has been too slow and inflation has eroded its historic purchasing power.

01:44:19.000 --> 01:44:25.000

And so both sides want to find ways to get money to the projects faster.

01:44:25.000 --> 01:44:40.000

The bipartisan infrastructure law more than doubled the number of discretionary grant programs at USDOT, which some consider as one of the reasons for the slow funding rollout. And so some members are considering either removing or consolidating USDOT programs.

01:44:40.000 --> 01:44:51.000

So that the funding is more streamlined. Some members are interested in redirecting transit and active transportation funding back to traditional road and bridge infrastructure.

01:44:51.000 --> 01:44:58.000

Some are calling to redirect. Some grant funding programs back to state formula programs.

01:44:58.000 --> 01:45:08.000

And adjusting those formulas to account for inflation. There are also conversations about giving states more flexibility in administering their federal formula funding.

01:45:08.000 --> 01:45:15.000

There's also a lot of interest among the majority party to reform permitting regulations and processes.

01:45:15.000 --> 01:45:28.000

Especially those that are related to NEPA. And of course, they have to find a way to pay for the reauthorization. And those conversations often center around the insolvency of the Highway Trust Fund.

01:45:28.000 --> 01:45:33.000

Similar to the state, the federal gas tax, which hasn't been increased since the 90s.

01:45:33.000 --> 01:45:41.000

Does not generate enough revenue to fund the transportation bill. Next slide.

01:45:41.000 --> 01:45:46.000

I'm going to skip this actually to save some time. Next slide.

01:45:46.000 --> 01:45:58.000

So JPAC's draft priorities are um informed by all this federal context, the priorities that were adopted for the state transportation package.

01:45:58.000 --> 01:46:03.000

And the goals that were identified in the regional transportation plan, as well as staff conversations.

01:46:03.000 --> 01:46:10.000

These draft priorities are very high level because JPACT has a different level of influence in the federal arena than at the state.

01:46:10.000 --> 01:46:22.000

And instead of identifying specific tweaks and providing bill text. These priorities focus on stating our position on the bigger policy positions that are up for negotiation.

01:46:22.000 --> 01:46:43.000

First, as I mentioned, the administration is very focused on reducing overall government spending, so it is unlikely that the bipartisan infrastructure law will be renewed in its entirety or at its historic funding level. This draft priority emphasizes the importance of maintaining level funding for key discretionary and formula programs.

01:46:43.000 --> 01:46:58.000

There is a special call out to maintain BIL funding for the capital investment grant program. And this is because there are multiple high priority regionally significant projects that are in the pipeline for that program right now.

01:46:58.000 --> 01:47:10.000

Along those lines, another draft is to call on Congress to continue the practice of making advanced appropriations for the entire bill window. This provides certainty about the future funding amounts.

01:47:10.000 --> 01:47:18.000

And application windows for discretionary programs, something that's really important when preparing financing stacks for large scale programs.

01:47:18.000 --> 01:47:28.000

Or projects, rather. Another draft priority is supporting innovative transportation funding mechanisms that ensure long-term solvency of the Highway Trust Fund.

01:47:28.000 --> 01:47:39.000

Chair Graves is considering implementing a \$150 year annual fee on EVs as an example of trying to bolster that fund.

01:47:39.000 --> 01:47:47.000

And he's a Republican. Another key priority is to emphasize safety for all users in all funding and policy provisions of the bill.

01:47:47.000 --> 01:47:58.000

This includes advancing existing complete streets and Vision Zero policies and reappropriating funding for programs like the Safe Streets and Roads for All program.

01:47:58.000 --> 01:48:08.000

It also feels important to identify some examples of small scale high impact projects that could be deployed more easily if federal permitting requirements were streamlined.

01:48:08.000 --> 01:48:20.000

Relatively straightforward projects like installing curb ramps, sheltered bus stops, and traffic signals should not take months or even years to complete the various hurdles before they can be implemented.

01:48:20.000 --> 01:48:32.000

Given conversations about redirecting transportation funding to traditional infrastructure, it feels important to emphasize JPAC's support for integrated multimodal systems that are well coordinated and connected.

01:48:32.000 --> 01:48:40.000

This includes transportation options at all scales, including microtransit all the way up to high capacity transit.

01:48:40.000 --> 01:48:46.000

This also includes support for technologies that enhance the reliability and interconnectedness of the system.

01:48:46.000 --> 01:48:59.000

Lastly, given the budget shortfalls that many agencies are experiencing, there is a draft priority to increase the flexibility so some federal funding programs can more easily be used on large scale maintenance projects.

01:48:59.000 --> 01:49:09.000

Next slide. As I mentioned at the beginning of this presentation, the House Transportation Committee's application window is causing us to fast track this process.

01:49:09.000 --> 01:49:21.000

Staff is trying to ensure that JPAC can participate in the negotiations about this bill And is recommending that we submit draft priorities into their portal to give us a foot in the door.

01:49:21.000 --> 01:49:29.000

I know that we don't normally do it this way and that you prefer to submit priorities to external partners only when they've been vetted and agreed upon by JPAC.

01:49:29.000 --> 01:49:45.000

But based on the unexpected and expedited timeline, staff thinks the best way to thread the needle of running good process and reflecting shared priorities is to incorporate your feedback and discussion into an updated version of these priorities and submit that to the committee.

01:49:45.000 --> 01:49:51.000

While this doesn't constitute an official sign-off from GAPACT, which I'll be coming back in May for.

01:49:51.000 --> 01:50:01.000

It will ensure that our submission to the committee reflects JPAC's interests, and we will be clear in that submission that these are draft.

01:50:01.000 --> 01:50:16.000

I'll go to the next slide. Actually. So with that, I really look forward to hearing your thoughts about these priorities. I know we're very very little time to do that, but I do look forward to hearing that. And so I will open it up for discussion.

01:50:16.000 --> 01:50:22.000

Thank you.

01:50:22.000 --> 01:50:23.000

Thank you.

01:50:23.000 --> 01:50:34.000

Thank you, Betsy. Record time presentation. Folks, if you have any comments or feedback on this or the questions on the screen, it'd be great if we could keep those on to help guide conversation.

01:50:34.000 --> 01:50:45.000

Absolutely welcome it.

01:50:45.000 --> 01:50:47.000

Mayor Delane.

01:50:47.000 --> 01:50:54.000

I feel like I'd be remiss if I didn't chime in my usual comment. Lump sum, large lump sum.

01:50:54.000 --> 01:51:04.000

Allotments against allotments those were economically challenged makes it even more difficult for them to consider moving to hybrids or EVs.

01:51:04.000 --> 01:51:16.000

So I think that would be my challenge, right? If you're talking to even \$150 I mean, we're talking about the registration right now is almost untenable at the level it is at our state level.

01:51:16.000 --> 01:51:23.000

And to think about paying more federal level It's just, so we got to think about how that can be doled out in small bites.

01:51:23.000 --> 01:51:39.000

Instead of a lump sum request. That would be my quick and short feedback and quick feedback on ways that they're actually going to discourage people moving to hybrids or EVs.

01:51:39.000 --> 01:51:50.000

Thanks, Mayor. Betsy, I'm going to just get all of the comments and then you can respond and kind of the package format here. Commissioner Fai.

01:51:50.000 --> 01:52:00.000

Thank you, Chair Gonzalez. Betsy, great job. Great presentation. I think you did a really Good job of presenting complex topic in a succinct way.

01:52:00.000 --> 01:52:01.000

Thank you.

01:52:01.000 --> 01:52:07.000

My comment, it's sort of a bit of a question as well, but you can take back.

01:52:07.000 --> 01:52:14.000

It's to see if you're working with Brian Worley with the Association of Oregon Counties as well.

01:52:14.000 --> 01:52:21.000

To sort of get what he's hearing from counties throughout Oregon.

01:52:21.000 --> 01:52:31.000

So that you could just tell her to our federal sort of a complete story, not just our region But this is also shared.

01:52:31.000 --> 01:52:55.000

Stress and shared considerations for when it comes to the reauthorization service bill. And I mentioned Brian's name because him and I attended a NACO conference as one of the vice chairs on the transportation committee him and I co-led a sort of a subgroup

01:52:55.000 --> 01:53:07.000

To actually talk about this particular topic with many people throughout the nation and He heard a lot of great feedback. I did see a lot of the what we've heard presented here.

01:53:07.000 --> 01:53:17.000

And we'll continue to share with the county staff if there are more missing but connect with him since this is a federal bill.

01:53:17.000 --> 01:53:29.000

So that we have a complete Oregon story. That sort of helps our story as well.

01:53:29.000 --> 01:53:33.000

Thanks, Commissioner Sam.

01:53:33.000 --> 01:53:39.000

Thanks, Betsy. Great, great presentation. I really think that the framing of this document makes sense.

01:53:39.000 --> 01:53:47.000

And I appreciate the call out on the CIG program And it's funding level as well.

01:53:47.000 --> 01:53:57.000

The transit formula funded increases in the ija It's had a huge impact for transit, especially TriMet.

01:53:57.000 --> 01:54:03.000

And we want to continue to help tell that story on how this funding has been critical for our region.

01:54:03.000 --> 01:54:13.000

I also think that the section on streamlining and efficiency improvements makes sense to include when our projects receive federal funding.

01:54:13.000 --> 01:54:26.000

That funding brings new requirements and we're working through ideas. Of ways to really improve the process and to really speed up the federal project delivery.

01:54:26.000 --> 01:54:31.000

Thank you. Great, great presentation here.

01:54:31.000 --> 01:54:34.000

Thanks, Sam. Commissioner Savas.

01:54:34.000 --> 01:54:56.000

Yeah, Chair, considering the circumstance how this meeting is flowed today, I'm going to reserve my comment for today um and ask that maybe we either ask bring this back or at least be able to submit comment in writing I have a few concerns.

01:54:56.000 --> 01:55:03.000

However, I don't think we have the time actually to actually vet this in a responsible way today.

01:55:03.000 --> 01:55:13.000

Okay. Thanks, Commissioner. I'll make sure that we um that our staff gives a clear timeline of what is doable here.

01:55:13.000 --> 01:55:15.000

Ali?

01:55:15.000 --> 01:55:36.000

Yeah, thanks. It is hard to um formulate this strategy here that's such a short order but i appreciate the high level um points that you raise here. Given the administration's priority to expand fossil fuel energy infrastructure, I think that's kind of a theme

01:55:36.000 --> 01:55:50.000

It doesn't quite align with our ambitions around. Decarbonization and reducing greenhouse gas emissions here throughout transportation So I think, you know.

01:55:50.000 --> 01:55:55.000

Is there the opportunity to How?

01:55:55.000 --> 01:56:17.000

To ask for flexibility. I think leaning into the funding that's made available be not earmarked and be flexible and allow the local allow the state to decide how to invest where it's needed. I think probably that's the theme that you were aiming to. And I think that's probably your smart move.

01:56:17.000 --> 01:56:20.000

Thank you.

01:56:20.000 --> 01:56:26.000

Thanks, Holly. Okay, Betsy, if you could try and address all we've heard.

01:56:26.000 --> 01:56:34.000

Yeah, absolutely. I think these are all really good feedback, like good comments, and I appreciate that.

01:56:34.000 --> 01:56:48.000

Commissioner Savas, I'm happy to connect with you and your staff, either Trent or Jamie. Both of them have been involved in the creation of this document, but I'm happy to sit down and have a more detailed conversation with you about your concerns.

01:56:48.000 --> 01:56:53.000

In terms of timing, just to speak a little bit to that quickly.

01:56:53.000 --> 01:57:13.000

So we have this meeting today. April 30th is when the House Transportation Committee portal closes. And that is really how you get your foot in the door for negotiation. We can always go back and provide an updated list to them or the confirmed list once we have it finalized and adopted.

01:57:13.000 --> 01:57:21.000

But it's really important to at least get our name in there so we have something to reference back to once we're trying to create an amended version with the committee.

01:57:21.000 --> 01:57:29.000

And so that committee portal closes April 30th, May 22nd, next JPACT, I will be back.

01:57:29.000 --> 01:57:41.000

With a more refined version for adoption. And then that can really guide our outreach over the summer and the preparation of our agenda and talking points for the JPAC trip.

01:57:41.000 --> 01:58:01.000

Recognizing the world is changing very quickly in the space of federal funding. And so we may need to revisit this again over the summer before we go for JPEACT. And so right now it's very much an initial priorities that I'm trying to map out for the committee and then recognizing that there is time left in the process.

01:58:01.000 --> 01:58:08.000

Of the bill writing and the negotiations in which we can still weigh in.

01:58:08.000 --> 01:58:17.000

Thank you, Betsy, for sharing the timeline and um And how we can make sure that we get our priorities in there.

01:58:17.000 --> 01:58:33.000

All right, folks. I know that we did a lot in this meeting here today, and we are going to have to bump the TV highway locally preferred alternative update to our our main meeting.

01:58:33.000 --> 01:58:42.000

I don't see any further comments, but If anyone is still here that provided testimony, we appreciate that.

01:58:42.000 --> 01:59:04.000

The regional flexible fund is one of the major investment opportunities that we get to enact as JPAC. And so I'm really excited about that process and how it's going and that there's so much community feedback and support into five great projects in the step 1a

01:59:04.000 --> 01:59:29.000

And then many other projects in the step two process. And also there is also there is a very clear need for JPAC to continue to have conversation around this certification question that has been underlying uh for a few months. And so I will make sure Councillor Lewis has also expressed

01:59:29.000 --> 01:59:48.000

That we will schedule these. And our plan was always to ensure that the certification process was a part of that and so I will now move to a journal meeting. Our next meeting will be in person on May 15th. And again, thank you all for

01:59:48.000 --> 01:59:57.000

Your engagement. Have a great day.

From:	Trans System Accounts
Sent:	Monday, April 14, 2025 1:00 PM
То:	Summer Blackhorse; Georgia Langer
Subject:	FW: [External sender]Support for the Sunrise Gateway Corridor funding

Hi Summer and Georgia!

This comment came into our general transportation in-box.

Thanks, Jess

Jessica Martin Administrative Supervisor Planning and Development

Metro | oregonmetro.gov 600 NE Grand Ave. Portland, OR 97232-2736 503-797-1918

From: Michael Eddy <mikeeddy1@gmail.com>
Sent: Monday, April 14, 2025 12:57 PM
To: Trans System Accounts <transportation@oregonmetro.gov>
Subject: [External sender]Support for the Sunrise Gateway Corridor funding

CAUTION: This email originated from an External source. Do not open links or attachments unless you know the content is safe.

JPACT and Metro Transportation,

I am submitting this in support of the Sunrise Corridor Gateway project, as it increases multimodal transportation options, helps create more jobs in the area, and protects and enhances the existing neighborhoods in the region.

As a former long-time resident of Clackamas County (just above the corridor), I saw firsthand how the area grew, yet struggled to improve as financial inputs were always constrained. It was always disappointing that there were

no easy access points to the Clackamas River, very few parks and greenspaces and serious congestion. I am heartened to think that this funding may be the jumping off point to some great improvements for the region.

I hope that this is just the first investment to improve the region.

Thank you for your consideration.

Mike Eddy



WASHINGTON COUNTY OREGON

April 15, 2025

Chair Juan Carlos Gonzalez Metro Joint Policy Advisory Committee on Transportation Metro Regional Center 600 NE Grand Avenue Portland, OR 97232-2736

RE: Comments on Metro's 2028-30 Regional Flexible Fund Step 1A.1 Draft Bond Allocation

Dear Chair Gonzalez and JPACT members:

Thank you for the opportunity to provide feedback on the proposed 2028-30 Regional Flexible Fund Step 1A.1 Draft Bond Allocation. We appreciate the support that JPACT has shown the TV Highway Transit and Safety Project by including it in the draft bonding scenario. We understand and appreciate JPACT's position to distribute RFFA bond funds around the region to the five proposed projects. All the projects are important and worthy of consideration.

As you know, the TV Highway Transit and Safety Project is at a critical juncture in compiling the local funding package to enable the project to move forward with the federal Capital Investment Grant process. Every local dollar counts for this multijurisdictional project. While we appreciate the initial JPACT proposal of \$28 million in RFFA Step 1A.1 bond funds, we must take this opportunity to request that JPACT reconsider and allocate the full requested amount of \$30 million to the TV Highway Transit and Safety Project.

These funds are a critical piece of the local, regional, state and federal funding strategy for this high-capacity transit project that will serve multiple westside communities. TriMet, Metro, Washington County and the cities of Beaverton, Hillsboro, Cornelius and Forest Grove are all committing funds to this project. The more certainty we can collectively provide for this project by committing this regional funding, the higher its chances of successful implementation.

We know that together we can make the TV Highway Transit and Safety Project a reality to

provide more frequent and efficient transit service and provide safe access to transit for our communities. Thank you for your consideration of our comments.

Sincerely,

Chair Kathryn Harrington

Cc: Board of County Commissioners Stephen Roberts, Director of Land Use & Transportation

Washington County



Community Participation Organization #7 (CPO 7) Sunset West/Rock Creek/Bethany Box 173, 4804 Bethany Blvd, Suite I-2 Portland, OR 97229

April 15, 2025

METRO 600 NW Grand Avenue Portland, OR 97232 Attn: Joint Policy Advisory Committee on Transportation

RE: Support for Bridge Crossing of Highway 26 by the Westside Trail

Dear JPACT members,

CPO 7 represents Washington County communities including Bethany, Rock Creek, Oak Hills and neighborhoods south to Baseline Road. Although a portion of our members live in the City of Hillsboro, the City of Beaverton or outside the UGB, the majority of our membership lives in the urban unincorporated area between Hillsboro and Beaverton.

Our CPO community is divided by Highway 26. The only Highway 26 crossings available to us are the incredibly busy and bike and pedestrian unfriendly freeway exits on Murray Blvd, Cornell Road/Bethany Blvd, NW 185th Avenue, and Cornelius Pass Road. These crossings are more than a mile apart, and they are unsafe for all but the bravest pedestrians and bicyclists.

Construction of the Regional Westside Trail crossing at Highway 26 would provide an extension of the Westside Trail, significantly increasing accessibility and use of this regional trail. The Highway 26 crossing would also provide pedestrians and cyclists a safe way to cross Highway 26 mid-point between Cornell Road and Murray Blvd. This crossing would provide pedestrians and cyclists improved access to schools, recreation and shopping and would also encourage walking and biking to work at businesses located on NW Science Park Drive, in the Greenbrier Industrial Park, and on the Nike World Campus.

This important trail link would encourage and support historically marginalized communities as well as those just seeking to minimize their carbon footprint by walking or biking to work, school, recreation or shopping.

Our CPO membership supports allocation of Regional Flexible Funding to the Bridge Crossing of Highway 26 by the Westside Trail.

Sincerely,

Nancy Hazebet

Nancy Hazelett CPO 7 Chair

CC: Washington County Board of County Commissioners

Letter approved April 14, 2025 by CPO 7 membership vote: <u>5</u> Aye <u>0</u> Nay <u>0</u> Abstain

Washington County Community Participation Organization (CPO) Program www.co.washington.or.us/cao/cpo/



Washington County

Community Participation Organization #7 (CPO 7)

Sunset West/Rock Creek/Bethany

Box 173, 4804 Bethany Blvd, Suite I-2

Portland, OR 97229

April 15, 2025

METRO 600 NW Grand Avenue Portland, OR 97232 Attn: Joint Policy Advisory Committee on Transportation

RE: Support for the SMART SW 185th Avenue ITS and Better Bus Project

Dear JPACT members,

CPO 7 represents the Washington County communities straddling 185th Avenue from W. Baseline Road on the south and the Multhomah/Washington County line on the north. Although a portion of our members live in the City of Hillsboro, the City of Beaverton or outside the UGB, the majority of our membership lives in the urban unincorporated area between Hillsboro and Beaverton.

Since the opening of the MAX Red line to Hillsboro, the increase in the number of MAX trains per hour has created significant traffic congestion on adjacent roads causing unacceptable delays for all modes of transportation. Not only is the MAX crossing at SW 185th an issue, but the nearby W. Baseline Road and NW 185th intersection, the Willow Creek MAX station, the Portland Community College Campus at Willow Creek, and the frequent bus service on 185th Avenue are all heavily impacted by traffic delays and routine congestion at these locations.

Although this project will not be the ultimate solution for resolving the delays to the traveling public, the proposed improvement will provide needed relief until funding can be found for the costly grade-separated crossing for the MAX line at SW 185th Avenue. Our CPO membership supports allocation of Regional Flexible Funding to the SMART SW 185th Avenue ITS and Better Bus Project.

Sincerely,

Mancy Hazelett

Nancy Hazelett CPO 7 Chair

CC: Washington County Board of County Commissioners

Letter approved April 14, 2025 by CPO 7 membership vote: <u>5</u> Aye <u>0</u> Nay <u>0</u> Abstain

Washington County Community Participation Organization (CPO) Program www.co.washington.or.us/cao/cpo/ April 20, 2025

Subject: Support for RFFA Funding Request for Earthquake Ready Burnside Bridge Project

JPACT Committee Members:

I would like to express support for Multnomah County's Regional Flexible Funding Allocation (RFFA) funding request for the Earthquake Ready Burnside Bridge Project. This project will result in a modern bridge that advances multimodal safety and enhances one of the highest ridership bus routes in our region. A rebuilt Burnside Bridge will be one of the only central city bridges standing post-earthquake, making this project critical in supporting community safety, response, and economic recovery after a major earthquake.

The new bridge will provide safer, modern multimodal transportation facilities, serving all modes and communities accessing the downtown core, especially adjacent neighborhoods which are located in equity focus areas. This includes building ADA-compliant sidewalks to adjacent transit stops and social service providers, safer and better-protected pedestrian and bicycle facilities on the bridge, preserving the existing bus-only lane, providing permanent bicycle/pedestrian street improvements adjacent to the bridge and preparing the bridge for a future streetcar line. This multifaceted infrastructure project addresses many urgent community needs including the safety and resiliency of the bridge, and upgrades to support the region's plans for high capacity transit.

The Burnside Bridge is used by three TriMet bus lines - Line 12, 19, and 20 - and carries nearly 15% of the total bus ridership in the region. The Line 20 has the second-highest bus ridership in the entire region. The transit improvements that this regional funding would support would allow our communities' to have safer, and more accessible access to these services, and would put necessary infrastructure in place to reduce delays. In order to support our region for generations to come, the new, seismically-resilient bridge will be well-prepared for future bus rapid transit development, as well as potential streetcar expansion.

Making the Burnside Bridge seismically resilient will also improve the reliability of the nearly 19mile Burnside St. regional emergency lifeline route, stretching from Washington County to Gresham across the heart of the metro region.

The project will support regional economic development through short and long-term job creation by providing over 6,200 job years of employment, including for apprentices, women, and people of color. A safe and resilient bridge will better support the reliable movement of goods and services in and across Portland and the region.

Increasing easy and safe access to transit in this region must be a priority, so we strongly support including the Earthquake Ready Burnside Bridge project as part of this RFFA bond package, and encourage decision-makers to substantially fund the transit elements included in the project proposal. These transit improvements will make the bridge safer, more reliable, and more accessible for communities for decades to come.

Sincerely,

Cassie Davis (local small business owner and DBE certified)



April 16, 2025

Support for Trails Projects in RFFA for 2028-30

Dear Chair Gonzalez and Members of the Committee,

We are writing today to share our support for the trails projects competing for funding in the 2028-30 RFFA.

- More than 80% of Oregonians report using local trails or off-street paths, and there is broad public support for investing in trails.
- Off-street paths provide the safest alternatives to walking or riding on high-speed and high-traffic roadways. Closing the gaps in our regional trail network is critical to addressing the epidemic of traffic fatalities and serious injuries on our roadways.
- In addition to saving lives and healthcare system costs, off-street paths are extremely valuable visitor amenities and support the Metro region's outdoor recreation and tourism economy, connect Metro residents to nature, and support the economic vitality of Oregon communities.
- With Oregon's restriction on gas tax to the road right of way, RFFA is a critical source of funding for trails investments.

Thank you for your consideration and leadership,

Stephonice Mill

Stephanie Noll, Director, Oregon Trails Coalition

Washington County



Community Participation Organization #7 (CPO 7) Sunset West/Rock Creek/Bethany Box 173, 4804 Bethany Blvd, Suite I-2 Portland, OR 97229

April 15, 2025

METRO 600 NW Grand Avenue Portland, OR 97232 Attn: Joint Policy Advisory Committee on Transportation

RE: Support for Bridge Crossing of Highway 26 by the Westside Trail

Dear JPACT members,

CPO 7 represents Washington County communities including Bethany, Rock Creek, Oak Hills and neighborhoods south to Baseline Road. Although a portion of our members live in the City of Hillsboro, the City of Beaverton or outside the UGB, the majority of our membership lives in the urban unincorporated area between Hillsboro and Beaverton.

Our CPO community is divided by Highway 26. The only Highway 26 crossings available to us are the incredibly busy and bike and pedestrian unfriendly freeway exits on Murray Blvd, Cornell Road/Bethany Blvd, NW 185th Avenue, and Cornelius Pass Road. These crossings are more than a mile apart, and they are unsafe for all but the bravest pedestrians and bicyclists.

Construction of the Regional Westside Trail crossing at Highway 26 would provide an extension of the Westside Trail, significantly increasing accessibility and use of this regional trail. The Highway 26 crossing would also provide pedestrians and cyclists a safe way to cross Highway 26 mid-point between Cornell Road and Murray Blvd. This crossing would provide pedestrians and cyclists improved access to schools, recreation and shopping and would also encourage walking and biking to work at businesses located on NW Science Park Drive, in the Greenbrier Industrial Park, and on the Nike World Campus.

This important trail link would encourage and support historically marginalized communities as well as those just seeking to minimize their carbon footprint by walking or biking to work, school, recreation or shopping.

Our CPO membership supports allocation of Regional Flexible Funding to the Bridge Crossing of Highway 26 by the Westside Trail.

Sincerely,

Nancy Hazebet

Nancy Hazelett CPO 7 Chair

CC: Washington County Board of County Commissioners

Letter approved April 14, 2025 by CPO 7 membership vote: <u>5</u> Aye <u>0</u> Nay <u>0</u> Abstain

Washington County Community Participation Organization (CPO) Program www.co.washington.or.us/cao/cpo/



Washington County

Community Participation Organization #7 (CPO 7)

Sunset West/Rock Creek/Bethany

Box 173, 4804 Bethany Blvd, Suite I-2

Portland, OR 97229

April 15, 2025

METRO 600 NW Grand Avenue Portland, OR 97232 Attn: Joint Policy Advisory Committee on Transportation

RE: Support for the SMART SW 185th Avenue ITS and Better Bus Project

Dear JPACT members,

CPO 7 represents the Washington County communities straddling 185th Avenue from W. Baseline Road on the south and the Multhomah/Washington County line on the north. Although a portion of our members live in the City of Hillsboro, the City of Beaverton or outside the UGB, the majority of our membership lives in the urban unincorporated area between Hillsboro and Beaverton.

Since the opening of the MAX Red line to Hillsboro, the increase in the number of MAX trains per hour has created significant traffic congestion on adjacent roads causing unacceptable delays for all modes of transportation. Not only is the MAX crossing at SW 185th an issue, but the nearby W. Baseline Road and NW 185th intersection, the Willow Creek MAX station, the Portland Community College Campus at Willow Creek, and the frequent bus service on 185th Avenue are all heavily impacted by traffic delays and routine congestion at these locations.

Although this project will not be the ultimate solution for resolving the delays to the traveling public, the proposed improvement will provide needed relief until funding can be found for the costly grade-separated crossing for the MAX line at SW 185th Avenue. Our CPO membership supports allocation of Regional Flexible Funding to the SMART SW 185th Avenue ITS and Better Bus Project.

Sincerely,

Mancy Hazelett

Nancy Hazelett CPO 7 Chair

CC: Washington County Board of County Commissioners

Letter approved April 14, 2025 by CPO 7 membership vote: <u>5</u> Aye <u>0</u> Nay <u>0</u> Abstain

Washington County Community Participation Organization (CPO) Program www.co.washington.or.us/cao/cpo/

Testimony to Metro JPACT on April 17, 2025 in Support of Full Funding for the 82nd Avenue Transit Project

Good morning, Chair Gonzalez and JPACT members.

My name is Thomas Ngo. I'm a community member serving on both TriMet's 82nd Avenue Community Advisory Committee and PBOT's Building a Better 82nd Avenue Community Advisory Group. I live just a block from 82nd Avenue in Montavilla and regularly experience its challenges firsthand.

Projects being considered for funding through the Regional Flexible Funding Allocation are essential projects toward our shared goals. I'm here today to urge you to fully fund one project in particular: the 82nd Avenue Transit Project. TriMet submitted this project under the Capital Investment Grant priority because it leverages federal grants and is a shovel-ready project.

But this isn't just about capital investment. 82nd Avenue Transit directly advances the core goals of Metro's 2023 Regional Transportation Plan—equity, safety, mobility, climate, and the economy. The RTP calls for investments that reduce transportation disparities, eliminate serious crashes, and improve access and reliability for everyone in the region.

I grew up near 82nd Avenue, which serves some of Portland's most diverse and historically underserved communities. It's also one of Portland's most dangerous streets. More than a dozen vulnerable road users have been killed on 82nd Avenue in the past ten years. The RTP identifies 82nd Avenue as being in the top tier of serious injury corridors, it's part of Portland Vision Zero's High Crash Network, and it has six of the top 30 high crash intersections from Fremont to Flavel.

Through my work on PBOT's Building a Better 82nd Avenue Community Advisory Group, it's clear that PBOT's work is just a starting point to address these safety issues. 82nd Avenue Transit doesn't just mean better transit service — it's an investment that will make 82nd Avenue safer for the thousands of transit riders and pedestrians who use it every day.

Line 72 carries more people than the MAX Orange and Yellow lines. But as a rider of TriMet's Line 72, I regularly encounter delayed buses and frustrating bus stacking, where overcrowded buses skip stops and leave passengers waiting on narrow sidewalks. Evening trips on Line 72 can take 21 minutes longer than morning trips — a delay that hits working families hardest.

The 82nd Avenue Transit project stretches from NE Portland to Clackamas Town Center, a corridor that is home to 4% of the region's population and 6% of its jobs. The dedicated transit lanes and station upgrades won't just significantly enhance service reliability and rider

experience, it's a regional investment in both equity and economic opportunity. I urge you to fully fund the 82nd Avenue Transit Project request through the RFFA Step 1A bond — it will be a critical investment that directly advances the region's Regional Flexible Funding priorities.

Thank you for your consideration and leadership.

Testimony to Metro JPACT on April 17, 2025 in Support of Full Funding for the 82nd Avenue Transit Project

Good morning, Chair Gonzalez and JPACT members.

My name is Thomas Ngo. I'm a community member serving on both TriMet's 82nd Avenue Community Advisory Committee and PBOT's Building a Better 82nd Avenue Community Advisory Group. I live just a block from 82nd Avenue in Montavilla and regularly experience its challenges firsthand.

Projects being considered for funding through the Regional Flexible Funding Allocation are essential projects toward our shared goals. I'm here today to urge you to fully fund one project in particular: the 82nd Avenue Transit Project. TriMet submitted this project under the Capital Investment Grant priority because it leverages federal grants and is a shovel-ready project.

But this isn't just about capital investment. 82nd Avenue Transit directly advances the core goals of Metro's 2023 Regional Transportation Plan—equity, safety, mobility, climate, and the economy. The RTP calls for investments that reduce transportation disparities, eliminate serious crashes, and improve access and reliability for everyone in the region.

I grew up near 82nd Avenue, which serves some of Portland's most diverse and historically underserved communities. It's also one of Portland's most dangerous streets. More than a dozen vulnerable road users have been killed on 82nd Avenue in the past ten years. The RTP identifies 82nd Avenue as being in the top tier of serious injury corridors, it's part of Portland Vision Zero's High Crash Network, and it has six of the top 30 high crash intersections from Fremont to Flavel.

Through my work on PBOT's Building a Better 82nd Avenue Community Advisory Group, it's clear that PBOT's work is just a starting point to address these safety issues. 82nd Avenue Transit doesn't just mean better transit service — it's an investment that will make 82nd Avenue safer for the thousands of transit riders and pedestrians who use it every day.

Line 72 carries more people than the MAX Orange and Yellow lines. But as a rider of TriMet's Line 72, I regularly encounter delayed buses and frustrating bus stacking, where overcrowded buses skip stops and leave passengers waiting on narrow sidewalks. Evening trips on Line 72 can take 21 minutes longer than morning trips — a delay that hits working families hardest.

The 82nd Avenue Transit project stretches from NE Portland to Clackamas Town Center, a corridor that is home to 4% of the region's population and 6% of its jobs. The dedicated transit lanes and station upgrades won't just significantly enhance service reliability and rider

experience, it's a regional investment in both equity and economic opportunity. I urge you to fully fund the 82nd Avenue Transit Project request through the RFFA Step 1A bond — it will be a critical investment that directly advances the region's Regional Flexible Funding priorities.

Thank you for your consideration and leadership.

From:	Ed Wortman <ed.wortman@comcast.net></ed.wortman@comcast.net>
Sent:	Wednesday, April 16, 2025 2:21 PM
То:	Legislative Coordinator
Subject:	[External sender]RFFA Funding Request for Burnside Bridge

CAUTION: This email originated from an External source. Do not open links or attachments unless you know the content is safe.

JPACT Committee Members:

The Portland metropolitan region has many transit-oriented funding needs but none greater than the need for a new earthquake-resistant Burnside Bridge. Once the expected subduction earthquake happens, there will be NO transit routes available across the Willamette River in or near downtown Portland, the region's core — no bus lines, no light rail, no trolley lines, no pedestrian or bicycle routes — unless the proposed new Burnside Bridge is available.

My wife and I are now moving from our 30-year home in Southwest Portland to an apartment in the Northeast sector of the city. One reason for our move is the fear of being trapped on the west side of the Willamette after the big earthquake with only limited access to necessities such as drinking water, electricity, gas, food, medical services, etc. The 200,000 or so SW Portland residents and workers won't be the only folks in this predicament. The 600,000 residents of Washington County will be in the same situation.

THE LACK OF A DEPENDABLE WAY TO CROSS THE WILLAMETTE IN PORTLAND AFTER A MAJOR EARTHQUAKE IS TRULY A REGIONAL ISSUE, NOT JUST A MULTNOMAH COUNTY CONCERN. THE NEED FOR A NEW BURNSIDE BRIDGE IS CRITICAL SINCE NEARLY A QUARTER OF THE STATE'S POPULATION AND A MAJOR PART OF THE STATE'S ECONOMIC ENGINE WILL BE IMPACTED IF THE BRIDGE IS NOT BUILT BEFORE THE BIG QUAKE HITS.

Providing funding for the Earthquake Ready Burnside Bridge project through the RFFA program will benefit everyone in the Metro region in two related ways:

1. Help ensure that the 19-mile Burnside Street emergency lifeline route will still be functioning from end-to-end after a major earthquake.

2. Help Multnomah County produce a new bridge that will offer much-improved facilities for TriMet bus riders, pedestrians and bicyclists (as well as for possible future MAX or Portland Streetcar riders).

Sincerely, Edward (Ed) Wortman

1317 NW 24th Ave., Portland, Oregon 97210

April 16, 2025

Testimony: Support for RFFA Funding Request for Earthquake Ready Burnside Bridge Project

To: JPACT Committee Members:

By way of introduction, I am and architect and urban designer who has worked in Portland for over 40 years. I was the founding chair of the Willamette Light Brigade, which is gradually lighting our river bridges; I co-founded the Portland Winter Festival which held its tenth event this year with over a quarter of a million Downtown attendees; and I have been engaged on EQRB as an advisor from the outset.

Burnside will be the only major arterial capable of crossing the Willamette after a major earthquake. Burnside Street has few overhead structures through the city, so can be restored quickly to full service. After 'the big one', Burnside will become the most important transportation corridor in the region.

I visited Christchurch, New Zealand six years after their earthquake. The remains of as many unreinforced masonry buildings as Portland had, six years later, been cleared and the lots seeded with grass or brought back to commercial use using modified freight containers.

The first days and weeks following a major subduction event, medical and other emergencies will rely entirely on the Burnside Bridge. It will be essential to Metro and other local services. Please support funding to this critical infrastructure.

Sincerely,

Paddy Tillett RIBA, FRTPI, FAICP, FAIA (emeritus)

From: Sent: To: Subject: Sharon Wood Wortman <bridgestories@icloud.com> Tuesday, April 15, 2025 10:24 PM Legislative Coordinator [External sender]Earthquake Ready Burnside Bridge

CAUTION: This email originated from an **External source**. Do not open links or attachments unless you know the content is safe.

To Whom It May Concern:

As the author of *The Portland Bridge Book*, first published in 1989 by the Oregon Historical Society Press, I have been writing and teaching about the big river bridges located across the lower Willamette River for more than three decades.

Most recently (since 2017), I have been a volunteer member of a series of citizen committees dedicated to getting at least one big river bridge designed and built to remain standing after the subduction zone earthquake that we all know is coming — not if, but when.

I urge Metro to approve the Regional Flexible Funds' bond measure that would assist in the realization of that bridge, i.e., a new and earthquake ready Burnside Bridge — the city's lone designated Lifeline Corridor bridge — and in the full amount of \$25 million as requested by Multnomah County.

I have seen the drawings for the proposed life-saving Burnside Bridge. My question is how can lives be saved if the forces of short-sightedness prevail at this critical design juncture?

Sincerely, Sharon Wood Wortman 3270 SW Fairmount Blvd. Portland, OR 97239 April 15, 2025

Subject: Support for RFFA Funding Request for Earthquake Ready Burnside Bridge Project

JPACT Committee Members:

As a Multnomah County citizen, homeowner and CDAG member, I would like to express support for Multnomah County's Regional Flexible Funding Allocation (RFFA) funding request for the Earthquake Ready Burnside Bridge Project. This project will result in a modern bridge that advances multimodal safety and enhances one of the highest ridership bus routes in our region. A rebuilt Burnside Bridge will be one of the only central city bridges standing post-earthquake, making this project critical in supporting community safety, response, and economic recovery after a major earthquake.

The new bridge will provide safer, modern multimodal transportation facilities, serving all modes and communities accessing the downtown core, especially adjacent neighborhoods which are located in equity focus areas. This includes building ADA-compliant sidewalks to adjacent transit stops and social service providers, safer and better-protected pedestrian and bicycle facilities on the bridge, preserving the existing bus-only lane, providing permanent bicycle/pedestrian street improvements adjacent to the bridge and preparing the bridge for a future streetcar line. This multifaceted infrastructure project addresses many urgent community needs including the safety and resiliency of the bridge, and upgrades to support the region's plans for high capacity transit.

The Burnside Bridge is used by three TriMet bus lines - Line 12, 19, and 20 - and carries nearly 15% of the total bus ridership in the region. The Line 20 has the second-highest bus ridership in the entire region. The transit improvements that this regional funding would support would allow our communities' to have safer, and more accessible access to these services, and would put necessary infrastructure in place to reduce delays. In order to support our region for generations to come, the new, seismically-resilient bridge will be well-prepared for future bus rapid transit development, as well as potential streetcar expansion.

Making the Burnside Bridge seismically resilient will also improve the reliability of the nearly 19mile Burnside St. regional emergency lifeline route, stretching from Washington County to Gresham across the heart of the metro region.

The project will support regional economic development through short and long-term job creation by providing over 6,200 job years of employment, including for apprentices, women, and people of color. A safe and resilient bridge will better support the reliable movement of goods and services in and across Portland and the region.

Increasing easy and safe access to transit in this region must be a priority, so we strongly support including the Earthquake Ready Burnside Bridge project as part of this RFFA bond package, and encourage decision-makers to substantially fund the transit elements included in the project proposal. These transit improvements will make the bridge safer, more reliable, and more accessible for communities for decades to come.

Sincerely,

Jackie Tate 6169 NE Milton Street Portland, OR 97213



WASHINGTON COUNTY OREGON

April 15, 2025

Chair Juan Carlos Gonzalez Metro Joint Policy Advisory Committee on Transportation Metro Regional Center 600 NE Grand Avenue Portland, OR 97232-2736

RE: Comments on Metro's 2028-30 Regional Flexible Fund Step 1A.1 Draft Bond Allocation

Dear Chair Gonzalez and JPACT members:

Thank you for the opportunity to provide feedback on the proposed 2028-30 Regional Flexible Fund Step 1A.1 Draft Bond Allocation. We appreciate the support that JPACT has shown the TV Highway Transit and Safety Project by including it in the draft bonding scenario. We understand and appreciate JPACT's position to distribute RFFA bond funds around the region to the five proposed projects. All the projects are important and worthy of consideration.

As you know, the TV Highway Transit and Safety Project is at a critical juncture in compiling the local funding package to enable the project to move forward with the federal Capital Investment Grant process. Every local dollar counts for this multijurisdictional project. While we appreciate the initial JPACT proposal of \$28 million in RFFA Step 1A.1 bond funds, we must take this opportunity to request that JPACT reconsider and allocate the full requested amount of \$30 million to the TV Highway Transit and Safety Project.

These funds are a critical piece of the local, regional, state and federal funding strategy for this high-capacity transit project that will serve multiple westside communities. TriMet, Metro, Washington County and the cities of Beaverton, Hillsboro, Cornelius and Forest Grove are all committing funds to this project. The more certainty we can collectively provide for this project by committing this regional funding, the higher its chances of successful implementation.

We know that together we can make the TV Highway Transit and Safety Project a reality to

provide more frequent and efficient transit service and provide safe access to transit for our communities. Thank you for your consideration of our comments.

Sincerely,

Chair Kathryn Harrington

Cc: Board of County Commissioners Stephen Roberts, Director of Land Use & Transportation

From:Trans System AccountsSent:Monday, April 14, 2025 1:00 PMTo:Summer Blackhorse; Georgia LangerSubject:FW: [External sender]Support for the Sunrise Gateway Corridor funding

From: Michael Eddy <mikeeddy1@gmail.com>
Sent: Monday, April 14, 2025 12:57 PM
To: Trans System Accounts <transportation@oregonmetro.gov>
Subject: [External sender]Support for the Sunrise Gateway Corridor funding

CAUTION: This email originated from an External source. Do not open links or attachments unless you know the content is safe.

JPACT and Metro Transportation,

I am submitting this in support of the Sunrise Corridor Gateway project, as it increases multimodal transportation options, helps create more jobs in the area, and protects and enhances the existing neighborhoods in the region.

As a former long-time resident of Clackamas County (just above the corridor), I saw firsthand how the area grew, yet struggled to improve as financial inputs were always constrained. It was always disappointing that there were

no easy access points to the Clackamas River, very few parks and greenspaces and serious congestion. I am heartened to think that this funding may be the jumping off point to some great improvements for the region.

I hope that this is just the first investment to improve the region.

Thank you for your consideration.

Mike Eddy

From:	kmshanley@comcast.net
Sent:	Friday, April 11, 2025 1:59 PM
То:	Legislative Coordinator
Cc:	Megan Neill; district1@multco.us; mult.chair@multco.us
Subject:	[External sender]EQRB: Burnside Bridge Replacement Testimony
Attachments:	Burnside Earthquake Ready Fixed Span Bridge 25 01 22.pdf

CAUTION: This email originated from an External source. Do not open links or attachments unless you know the content is safe.

Dear Joint Policy Advisory Committee Members,

This letter of testimony is in strong support of funding the Earthquake Ready Burnside Bridge replacement project, but with <u>two clear caveats</u>: please INSIST that the bridge be designed as a fixed-span bridge (rather than as an operating bascule type drawbridge) and that the design INCLUDE one or two water transmission pipelines to provide Portland west of the Willamette River with its only dedicated source of water that would be available after the Cascadia earthquake.

This is vital and absolutely important public service because all the other water line crossings of the river are projected to fail during the earthquake.

A bit of background: Multnomah County hired an engineering firm to prepare a Navigation Study for the EQRB. In the end the report recommended a drawbridge type of structure, even through the engineers could not identify any river navigation that needed a span higher than the Tilikum Crossing bridge just a short distance upstream from the Burnside Bridge. The County just needs to submit an amendment to the Coast Guard bridge permit, which will need to be extended in any case, noting that matching the clearance of the Tilikum Crossing structure is all that is needed for river navigation purposes. <u>https://www.ecfr.gov/current/title-33/chapter-l/subchapter-J/part-115</u>

A fixed-span bridge would be far less expensive than a drawbridge, and would result in far smaller annual operating expenses for the County. In this day and age of limited infrastructure funding there is no reason to be building an un-necessary drawbridge! And suspending a pipeline right below the bridge deck would be far, far less expensive than boring a dedicated waterline tunnel under the river, as the Portland Water Bureau has earlier proposed to do.

I am attaching a one-page summary of this recommendation along with two diagrams illustrating the point.

Respectfully yours,

Kevin Shanley

Kevin Shanley, FASLA 836 S Curry St., #1700 Portland, OR 97239 541-650-2628

Burnside Earthquake Ready Fixed Span Bridge

"It's never too late to NOT build the wrong project!"

Why is the proposed Burnside EQRB an expensive operating bascule bridge when the Tilikum Crossing Bridge, a short distance upstream, is a fixed span bridge that limits the river's vertical navigational clearances?

There is no longer any commercial or recreational need for higher navigational clearance between the Burnside and Tilikum bridges. The once-a-year visiting navy ships are the only maritime craft in this reach of the river that need higher clearances than the Tilikum Bridge provides; the taller Navy ships already moor between the Burnside and Steel bridges, with the smaller ships mooring upstream of the Burnside bridge.

A fixed span bridge would be considerably less expensive to construct and would result in substantial long-term savings in operational and maintenance costs. The cost savings would result from only having one bridge foundation in the water, from eliminating the bascule machinery and supporting structures, from eliminating the operational personnel and the maintenance of the bascule machinery. A fixed span bridge would also provide much wider navigation clearance under the bridge than the current EQRB provides.

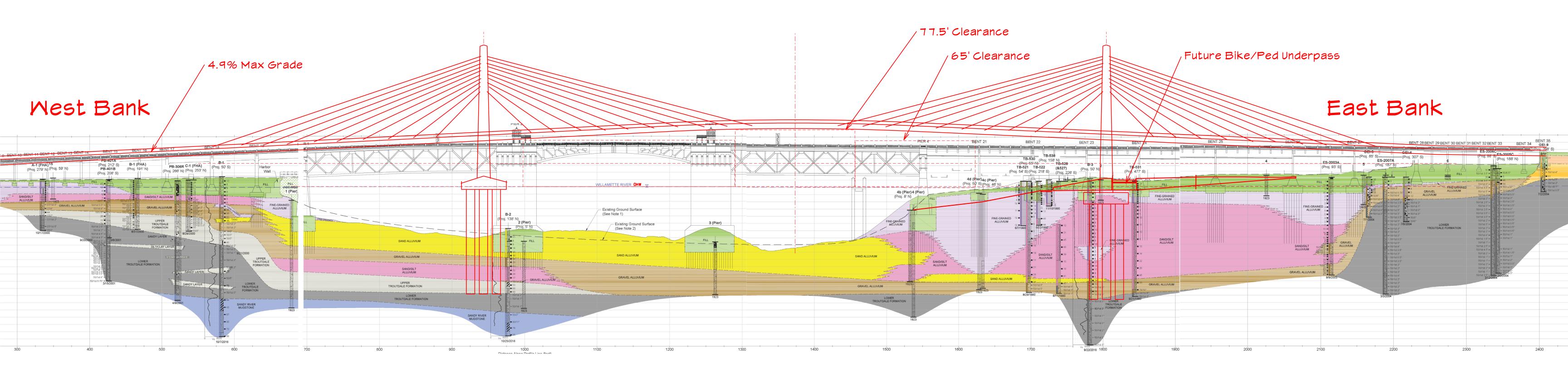
<u>Very importantly</u>, a fixed span would allow the bridge to carry beneath its deck earthquake resistant water lines to supply Western Portland with water after a Cascadia earthquake event. This would be much less expensive and less technically challenging than the water line currently proposed to be tunneled under the river. A pair of water lines designed into and hanging below the deck would provide for operational and safety redundancy.

The attached diagram shows a Tilikum-like bridge structure superimposed on the existing Burnside Bridge geologic cross section and shows the matching navigational clearances. A new fixed span bridge certainly need not copy the Tilikum Bridge, but there might be some aesthetic symmetry to a similar, sister-bridge, type of span, perhaps with the inverted "Y" bridge spires currently proposed in the cable-stayed portion of the bridge.

Additionally, the current EQRB fails to connect the Eastside neighborhoods to the eastside river esplanade; a simpler, less expensive bridge must, given the scale of this public investment, include this vital on-grade connection to serve the current and future residents and visitors in the Eastside communities, especially as it grows in population and density.

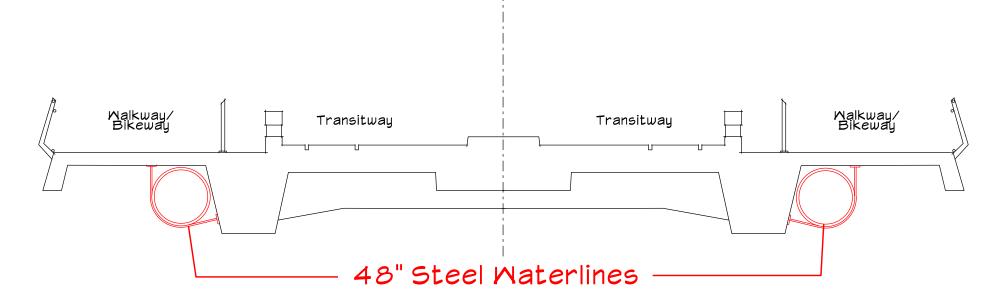
A fixed span bridge need not require the interruption of the Eastside Esplanade and its floating segments, except for the briefest periods of time, especially if the floating esplanade is fitted with a temporary construction safety roof right under the bridge.

Multnomah County has hired a first-class bridge design team including one of the premier bridge design firms in the world; let them go back and design a beautiful, affordable fixed-span bridge that meets our transportation needs, along with our earthquake-resilient water supply needs and community connectivity needs!

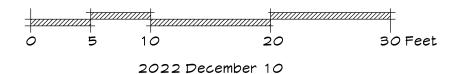


Two Tower Fixed Span Burnside EQRB Alternative

2024 December 24



Tilikum Bridge Waterline Crossing Outer Alternate



From:	Frank Faillace <frank.faillace@gmail.com></frank.faillace@gmail.com>
Sent:	Thursday, April 10, 2025 10:23 PM
То:	Legislative Coordinator
Subject:	[External sender]RFFA Funding Request for Earthquake Ready Burnside Bridge Project
	JPACT Committee Members:

CAUTION: This email originated from an External source. Do not open links or attachments unless you know the content is safe.

April 10, 2025

JPACT Committee Members:

We have five businesses along lower West Burnside... Dante's on 3rd and Burnside for 25 years... Star Theater on 6th just off Burnside for 14 years... Burnside Suites on 4th and Burnside... The building at 503 West Burnside... and the Kit Kat Club for 12 years just off Burnside in Ankeny Alley... Your current plan is to close the Burnside bridge for five years. That is a death sentence for every already-desperate business on lower West Burnside that have already been punished by 5 years of covid and awful city/county policies for downtown. Unless you get a better plan to keep the bridge partially open while rebuilding (like every other bridge project the last 30 years) or some major economic help to businesses affected, we are 100% AGAINST your plan.

Sincerely,

Frank Faillace

Dante's / Star Theater / Kit Kat Club / X Lounge / Burnside Suites / 503 W Burnside Building / Rialto / Jockey Club / Jack London Revue

From:	Alenna Sebben <alennamariesandy@gmail.com></alennamariesandy@gmail.com>
Sent:	Friday, April 11, 2025 10:39 AM
То:	Legislative Coordinator
Subject:	[External sender]Support for RFFA Funding Request for Earthquake Ready Burnside
	Bridge Project

CAUTION: This email originated from an External source. Do not open links or attachments unless you know the content is safe.

JPACT Committee Members:

As a resident of Portland who lives and works on opposite sides of the Willamette River, I would like to express support for Multnomah County's Regional Flexible Funding Allocation (RFFA) funding request for the Earthquake Ready Burnside Bridge Project.

The most important thing about this project (though certainly not the only) is that a rebuilt Burnside Bridge will be one of the only central city bridges standing post-earthquake, allowing effective connectivity at critical times. This is essential to the City in order to have continual accessibility for immediate, emergency response, linking both sides of the river, and allowing for critical transportation during an earthquake – a major earthquake or even a moderate one where other bridges cannot be relied upon. It is critical to execute this plan, ensuring increased resilience if and when disaster strikes.

Other reasons to support this project include a multi-faceted bridge supporting multiple modes of transport that feel safe and effective and link neighborhoods, thoughtfully serving communities who will be accessing downtown or even simply need to pass through downtown in a variety of ways. Since this project will include building ADA-compliant sidewalks, better-protected pedestrian and bicycle facilities on the bridge, a retained bus-only lane, permanent bicycle/pedestrian street improvements adjacent to the bridge and preparations for a future streetcar line, this project is netting multiple safety and connectivity features for people of all types and all modes of transport.

It will also support the region's plans for high capacity transit. The Burnside Bridge is used by three TriMet bus lines - Line 12, 19, and 20 - and carries nearly 15% of the total bus ridership in the region. That's a lot of riders! The Line 20 has the second-highest bus ridership in the *entire region*. In order to support our region for the future, the new and seismically-resilient bridge will be well-prepared for future bus rapid transit development (and potential streetcar expansion).

Making the Burnside Bridge seismically resilient will also improve the reliability of the nearly 19-mile Burnside St. regional emergency lifeline route, stretching from Washington County to Gresham across the heart of the metro region. And of course, a project this size will come with economic opportunity for denizens of our lovely city and surrounds - regional economic development through short and long-term job creation for the many facets of building and maintaining this infrastructure.

I strongly support including the Earthquake Ready Burnside Bridge project as part of this RFFA bond package, and encourage decision-makers to substantially fund the transit elements included in the project proposal. Help fund safety, reliability, accessibility and connectivity in this critical area.

Sincerely,

Alenna Sebben

From:	April Atwood <hissrattlesnap@gmail.com></hissrattlesnap@gmail.com>
Sent:	Tuesday, April 8, 2025 8:07 PM
То:	Legislative Coordinator
Subject:	[External sender]Support for RFFA Funding Request for Earthquake Ready Burnside
	Bridge Project

CAUTION: This email originated from an External source. Do not open links or attachments unless you know the content is safe.

I would like to express support for Multnomah County's Regional Flexible Funding Allocation (RFFA) funding request for the Earthquake Ready Burnside Bridge Project. This project will result in a modern bridge that advances multimodal safety and enhances one of the highest ridership bus routes in our region. A rebuilt Burnside Bridge will be one of the only central city bridges standing post-earthquake, making this project critical in supporting community safety, response, and economic recovery after a major earthquake.

Making the Burnside Bridge seismically resilient will also improve the reliability of the nearly 19- mile Burnside St. regional emergency lifeline route, stretching from Washington County to Gresham across the heart of the metro region.

Increasing easy and safe access to transit in this region must be a priority, so I strongly support including the Earthquake Ready Burnside Bridge project as part of this RFFA bond package, and encourage decision-makers to substantially fund the transit elements included in the project proposal. These transit improvements will make the bridge safer, more reliable, and more accessible for communities for decades to come.

Sincerely, April Atwood

From:	CHARLES ROSSMAN < cwrossman@comcast.net >
Sent:	Wednesday, April 9, 2025 9:51 AM
То:	Legislative Coordinator
Subject:	[External sender]Support for RFFA Funding Request for Earthquake Ready Burnside
	Bridge Project

CAUTION: This email originated from an External source. Do not open links or attachments unless you know the content is safe.

April 9, 2025

Subject: Support for RFFA Funding Request for Earthquake Ready Burnside Bridge Project

Dear JPACT Committee Members,

I support supports Multnomah County's RFFA funding request for the Earthquake Ready Burnside Bridge Project, and also hope you'll add you're support. This project will create a seismically resilient, modern bridge that enhances multimodal safety, supports high bus ridership, and serves as a critical lifeline post-earthquake for community safety, response, and economic recovery.

Key benefits include:

- ADA-compliant sidewalks, improved pedestrian/bicycle facilities, and preserved bus-only lanes.
- Transit upgrades for TriMet Lines 12, 19, and 20, which carry 15% of regional bus ridership.
- Preparedness for future bus rapid transit and streetcar expansion.
- Enhanced reliability of the 19-mile Burnside St. emergency lifeline route.
- Economic development through 6,200 job years of employment, including opportunities for apprentices, women, and people of color.

We urge decision-makers to prioritize and fund the transit elements of this project to ensure safer, more reliable, and accessible transportation for generations to come.

Sincerely, Charles Rossman

From:Jenny Dimsho <jennydimsho@gmail.com>Sent:Tuesday, April 8, 2025 12:38 PMTo:Legislative CoordinatorSubject:[External sender]Let's make sure the Burnside Bridge is ready when we need it most.

CAUTION: This email originated from an **External source**. Do not open links or attachments unless you know the content is safe.

JPACT Committee Members:

I would like to express support for Multnomah County's Regional Flexible Funding Allocation (RFFA) funding request for the Earthquake Ready Burnside Bridge Project. This project will result in a modern bridge that advances multimodal safety and enhances the resilience of a critical transportation corridor. A rebuilt Burnside Bridge will be one of the only central city bridges standing post-earthquake, making this project vital for supporting community safety, response, and economic recovery following a major earthquake.

As someone who crosses the river daily for my commute, I understand firsthand the importance of reliable transportation. Every day, I rely on the Burnside Bridge to get to and from work, and I often worry about my ability to get home safely in the event of an earthquake. If a major earthquake were to strike, I need to be able to quickly and safely access my family to ensure their well-being. An Earthquake Ready Burnside Bridge is a critical route for me, as it connects me to my family and to essential services. The thought of being unable to reach them because of a damaged or inaccessible bridge is a significant concern.

The new bridge will provide safer, modern multimodal transportation facilities, serving all modes and communities accessing the downtown core, particularly adjacent neighborhoods located in equity focus areas. This includes building ADA-compliant sidewalks to adjacent social service providers, as well as safer, better-protected pedestrian and bicycle facilities on the bridge. The project also includes permanent bicycle/pedestrian street improvements adjacent to the bridge and prepares the bridge for future transportation developments.

This multifaceted infrastructure project addresses many urgent community needs, including the safety and resiliency of the bridge, as well as upgrades to support the region's plans for high-capacity transit. Making the Burnside Bridge seismically resilient will improve the reliability of the nearly 19-mile Burnside St. regional emergency lifeline route, stretching from Washington County to Gresham across the heart of the metro region.

The project will support regional economic development through both short- and long-term job creation, providing over 6,200 job years of employment, including opportunities for apprentices, women, and people of color. A safe and resilient bridge will better support the reliable movement of goods and services in and across Portland and the region.

Increasing easy and safe access to transportation in this region must be a priority. We strongly support including the Earthquake Ready Burnside Bridge project as part of this RFFA bond package and encourage decision-makers to substantially fund the transit elements included in the project proposal. These improvements will make the bridge safer, more reliable, and more accessible for communities for decades to come.

Thank you,

Jennifer Dimsho

North Portland Resident (14 years)



March 20, 2025

Chair Juan Carlos González Joint Policy Advisory Committee on Transportation Metro Regional Center 600 NE Grand Ave, Portland, OR 97232

Re: Bond Proposal Development

Dear Chair González and members of JPACT,

Thank you for the opportunity to comment on the development of a regional transportation bond as a component of the 2028-2030 Regional Flexible Fund Allocation decision. Our comments represent a unified voice from the Clackamas County Coordinating Committee (C4), which is comprised of the County, its cities, community representatives, and special districts, including but not limited to urban and rural transit providers. On behalf of C4, we urge JPACT to prioritize meaningful investment in the Sunrise Gateway Corridor as part of any proposed bond scenario.

The Sunrise Gateway Corridor is a vital economic and residential area that continues to experience rapid growth, yet remains one of the most unsafe transportation corridors in the region. Adjacent to some of the fastest growing cities in the state, the corridor is expected to support the creation of 14,000 jobs and over 17,000 new homes in coming years but lacks access to transit and basic safety features to be able to support this growth.

Over the last year, thousands of community members have collaborated with Clackamas County, TriMet, Metro, Happy Valley, and ODOT to co-create a vision for this corridor, emphasizing transit accessibility, multimodal infrastructure, and climate resilience. We ask that JPACT seize this opportunity to support that vision through strategic investment in a diverse and growing community.

For over forty years, local jurisdictions have advocated for regional investment in the Sunrise Corridor. However, substantial transit gaps, congestion, and inadequate infrastructure for pedestrians and cyclists remain in the corridor. The resulting safety concerns, frequent crashes, and transportation inefficiencies pose significant challenges to sustainable growth. Addressing these deficits will not only enhance mobility and economic development but also align with the region's climate goals by reducing reliance on single-occupancy vehicles. Additionally, investing in the Sunrise Gateway Corridor supports critical climate resilience measures. The area experiences extreme heat island effects due to limited tree canopy and expansive impervious surfaces. Strategic investment in green infrastructure, shade structures, and transit-supportive development will help to mitigate these environmental challenges while improving public health outcomes. Furthermore, this corridor serves as a primary evacuation route for the wildfire-prone areas of east Clackamas County. Strengthening road capacity and transit accessibility here is a matter of public safety and climate adaptation.

JPACT has made access to transit a central focus of the bond criteria. As we collectively prepare for future growth, we must ensure that investment keeps pace with the needs of our region. The bond proposal presents a unique opportunity to correct historical underinvestment and provide the infrastructure necessary to support housing production, job access, and economic mobility. Prioritizing the Sunrise Gateway Corridor in this funding package aligns with regional and state transportation goals and will significantly enhance the livability and sustainability of our communities.

Thank you for your leadership and commitment to equitable regional investment. We look forward to continuing our partnership with JPACT to support transportation improvements that benefit the entire Metro area.

Sincerely,

Paul Savas, Commissioner Clackamas County C4 Co-Chair

Brian Hodson, Mayor City of Canby C4 Co-Chair

From:	Dalia <daliarenov@gmail.com></daliarenov@gmail.com>
Sent:	Wednesday, April 9, 2025 12:03 AM
То:	Legislative Coordinator
Subject:	[External sender]Burnside Bridge and Water Pipeline under the Willamette.

CAUTION: This email originated from an **External source**. Do not open links or attachments unless you know the content is safe.

I believe the most important projects to fund are:

A. The Burnside Bridge. To have 1 bridge that is seismically designed with ramps built to the same codenot cut corners.

So it can withstand earthquake and provide a safe thoroughfare - is essential. I understand the other bridges have ramps that would collapse even if their bridge stood.

B. The main water pipe, where water flows under the Willamette and delivers essential water from the Eastside to the Westside

is critical! The pipe is old , not in good shape and must be addressed right away.

First things first Oregon! Priorities.

This must be funded and construction started asap. We have the money. Let's get going.

Dalia Renov

503. 539. 1754

From:	M'Lou Christ <mnortie@yahoo.com></mnortie@yahoo.com>
Sent:	Wednesday, April 9, 2025 9:02 AM
То:	Legislative Coordinator
Subject:	[External sender]Support for the earthquake-ready Burnside Bridge

CAUTION: This email originated from an **External source**. Do not open links or attachments unless you know the content is safe.

There will be a quake.

All the current bridges across the Willamette in Portland will fail.

Countless hours of study & participation by staff and public have been spent to address those 2 facts. They have found a solution.

Now is your opportunity to honorably, morally respond to their request for assistance: Fund the new Burnside Bridge.

Thank you for your attention to this urgent matter. --M'Lou Christ former Belmont Neighborhood resident

From:	Sam Friedenberg <samfriedenberg@yahoo.com></samfriedenberg@yahoo.com>
Sent:	Tuesday, April 8, 2025 1:13 PM
То:	Legislative Coordinator
Subject:	[External sender]Multnomah County Bond Request

CAUTION: This email originated from an External source. Do not open links or attachments unless you know the content is safe.

To whom it may concern

Multnomah County is requesting \$88 million for several projects. As a resident, I do not support the request.

Clearly an earthquake proof Burnside Bridge is a worthy project. That is a \$28 million request. The remaining projects are questionable. The most questionable is extending the streetcar to Montgomery Park. Sadly, one should not fund five when only one is worthy.

The city, county and state are in a financial downward spiral, as noted by state economists. Further, existing infrastructure is in horrible shape. The departments of transportation need to address this reality.

Thank you for the opportunity to comment.

Sam Friedenberg Portland, Oregon

Sent from my iPhone 503 502 9402

Darren and Allison Lueking 1850 SE Sherrett St. Portland, OR 97202

April 8, 2025

Subject: Support for RFFA Funding Request for Earthquake Ready Burnside Bridge Project

JPACT Committee Members:

My wife and I would like to express support for Multnomah County's Regional Flexible Funding Allocation (RFFA) funding request for the Earthquake Ready Burnside Bridge Project. We feel that the EQRB project is a much-needed project to update the 100 year old bridge and to provide a means for the city to recover when the big earthquake occurs.

With the number of bus lines that pass over the bridge, the updating of the bridge is a necessity, not to mention all the pedestrians and bicycles as well.

Please make the funding of this project a priority both through this funding as well as supporting of the County in securing additional funding so that it can be completed.

Thank you for your consideration.

Darren and Allison Lueking

From:	Natalie Mellody <nataliefschoch@gmail.com></nataliefschoch@gmail.com>
Sent:	Tuesday, April 8, 2025 1:00 PM
То:	Legislative Coordinator
Subject:	[External sender]Support for RFFA Funding Request for Earthquake Ready Burnside
	Bridge Project

CAUTION: This email originated from an **External source**. Do not open links or attachments unless you know the content is safe.

I would like to express support for Multnomah County's Regional Flexible Funding Allocation (RFFA) funding request for the Earthquake Ready Burnside Bridge Project. This project will result in a modern bridge that advances multimodal safety and enhances one of the highest ridership bus routes in our region. A rebuilt Burnside Bridge will be one of the only central city bridges standing post-earthquake, making this project critical in supporting community safety, response, and economic recovery after a major earthquake.

- Natalie Mellody

From: Sent: To: Subject: flight_idle@frontier.com Wednesday, April 9, 2025 8:24 PM Legislative Coordinator [External sender]Burnside Bridge

CAUTION: This email originated from an **External source**. Do not open links or attachments unless you know the content is safe.

One out of 5 cars on the roads in east county, Portland and other parts of this area have no valid Registration on their vehicles, I took my daughter to the store today and I sat in my car while she was in there. There is a pot store by where she shops. There must have been 30 cars pull in to buy the drugs and only one car had valid registration.

This is supposed to be the way you get the money for the bridge; I am totally against you getting any money for these projects! So, if you want to make up for this tell the County Sheriff and Police force to get off their big butts and go after these people. Then and only then will support any thing for the City of Portland.

An East County Taxpayer

Mike

If you can afford Drugs then you can Pay for your registration!

From: Sent: To: Subject: Betty Noyes <bettynoyes@mac.com> Tuesday, April 8, 2025 12:51 PM Legislative Coordinator [External sender]Support for improving the Burnside Bridge.

CAUTION: This email originated from an **External source**. Do not open links or attachments unless you know the content is safe.

I wish to express support to improve the Burnside bridge with Earthquake safety feature..

It is vital to our cities safety...

bettynoyes@mac.com 503-914-8448 (cell)

"Anxiety's like a rocking chair. It gives you something to do, but it doesn't get you very far." Jodi Picoult



April 15, 2025

Joint Policy Advisory Committee Members 600 NE Grand Ave. Portland, OR 97232-2736

Dear Chair and Esteemed Members of JPACT:

On behalf of the City of Tigard, I wanted to express my appreciation for the Regional Flexible Funding Allocation (RFFA) process that provides our communities opportunity to advocate for the critical connections that service our residents and businesses. The North Dakota Street (Fanno Creek) Bridge Replacement project is important to Tigard as a key multimodal connector between neighborhoods and response route for our first responders. This bridge is failing. If investment is not made to replacing this structure, it will be weight-restricting, limiting its function as an emergency response route.

The replacement bridge proposed in this location will be elevated, to minimize flooding and reduce the environmental impact, and be constructed to current seismic standards, making it more resilient to shaking. The sidewalks and bike lanes on both sides of the bridge will facilitate safe movement for people walking and traveling by bicycle. This new bridge will provide a multimodal link between residents to the regional trail system, the Fanno Creek Trail, and the Washington Square Regional Center. The City of Tigard has been prioritizing this project for years and has been successful in securing a portion of the funding needed to construct the project. However, the requested funds in this RFFA application of \$8 million will allow this project to be successfully constructed to ensure that this facility is safe, open and functional for all modes well into the future.

Thank you for your consideration.

Sincerely,

Leidi Luns

Mayor Heidi Lueb

Testimony to Metro JPACT on April 17, 2025 in Support of Full Funding for the 82nd Avenue Transit Project

Good morning, Chair Gonzalez and JPACT members.

My name is Thomas Ngo. I'm a community member serving on both TriMet's 82nd Avenue Community Advisory Committee and PBOT's Building a Better 82nd Avenue Community Advisory Group. I live just a block from 82nd Avenue in Montavilla and regularly experience its challenges firsthand.

Projects being considered for funding through the Regional Flexible Funding Allocation are essential projects toward our shared goals. I'm here today to urge you to fully fund one project in particular: the 82nd Avenue Transit Project. TriMet submitted this project under the Capital Investment Grant priority because it leverages federal grants and is a shovel-ready project.

But this isn't just about capital investment. 82nd Avenue Transit directly advances the core goals of Metro's 2023 Regional Transportation Plan—equity, safety, mobility, climate, and the economy. The RTP calls for investments that reduce transportation disparities, eliminate serious crashes, and improve access and reliability for everyone in the region.

I grew up near 82nd Avenue, which serves some of Portland's most diverse and historically underserved communities. It's also one of Portland's most dangerous streets. More than a dozen vulnerable road users have been killed on 82nd Avenue in the past ten years. The RTP identifies 82nd Avenue as being in the top tier of serious injury corridors, it's part of Portland Vision Zero's High Crash Network, and it has six of the top 30 high crash intersections from Fremont to Flavel.

Through my work on PBOT's Building a Better 82nd Avenue Community Advisory Group, it's clear that PBOT's work is just a starting point to address these safety issues. 82nd Avenue Transit doesn't just mean better transit service — it's an investment that will make 82nd Avenue safer for the thousands of transit riders and pedestrians who use it every day.

Line 72 carries more people than the MAX Orange and Yellow lines. But as a rider of TriMet's Line 72, I regularly encounter delayed buses and frustrating bus stacking, where overcrowded buses skip stops and leave passengers waiting on narrow sidewalks. Evening trips on Line 72 can take 21 minutes longer than morning trips — a delay that hits working families hardest.

The 82nd Avenue Transit project stretches from NE Portland to Clackamas Town Center, a corridor that is home to 4% of the region's population and 6% of its jobs. The dedicated transit lanes and station upgrades won't just significantly enhance service reliability and rider

experience, it's a regional investment in both equity and economic opportunity. I urge you to fully fund the 82nd Avenue Transit Project request through the RFFA Step 1A bond — it will be a critical investment that directly advances the region's Regional Flexible Funding priorities.

Thank you for your consideration and leadership.

April 15, 2025

Subject: Support for RFFA Funding Request for Earthquake Ready Burnside Bridge Project

JPACT Committee Members:

As a Multnomah County citizen, homeowner and CDAG member, I would like to express support for Multnomah County's Regional Flexible Funding Allocation (RFFA) funding request for the Earthquake Ready Burnside Bridge Project. This project will result in a modern bridge that advances multimodal safety and enhances one of the highest ridership bus routes in our region. A rebuilt Burnside Bridge will be one of the only central city bridges standing post-earthquake, making this project critical in supporting community safety, response, and economic recovery after a major earthquake.

The new bridge will provide safer, modern multimodal transportation facilities, serving all modes and communities accessing the downtown core, especially adjacent neighborhoods which are located in equity focus areas. This includes building ADA-compliant sidewalks to adjacent transit stops and social service providers, safer and better-protected pedestrian and bicycle facilities on the bridge, preserving the existing bus-only lane, providing permanent bicycle/pedestrian street improvements adjacent to the bridge and preparing the bridge for a future streetcar line. This multifaceted infrastructure project addresses many urgent community needs including the safety and resiliency of the bridge, and upgrades to support the region's plans for high capacity transit.

The Burnside Bridge is used by three TriMet bus lines - Line 12, 19, and 20 - and carries nearly 15% of the total bus ridership in the region. The Line 20 has the second-highest bus ridership in the entire region. The transit improvements that this regional funding would support would allow our communities' to have safer, and more accessible access to these services, and would put necessary infrastructure in place to reduce delays. In order to support our region for generations to come, the new, seismically-resilient bridge will be well-prepared for future bus rapid transit development, as well as potential streetcar expansion.

Making the Burnside Bridge seismically resilient will also improve the reliability of the nearly 19mile Burnside St. regional emergency lifeline route, stretching from Washington County to Gresham across the heart of the metro region.

The project will support regional economic development through short and long-term job creation by providing over 6,200 job years of employment, including for apprentices, women, and people of color. A safe and resilient bridge will better support the reliable movement of goods and services in and across Portland and the region.

Increasing easy and safe access to transit in this region must be a priority, so we strongly support including the Earthquake Ready Burnside Bridge project as part of this RFFA bond package, and encourage decision-makers to substantially fund the transit elements included in the project proposal. These transit improvements will make the bridge safer, more reliable, and more accessible for communities for decades to come.

Sincerely,

Jackie Tate 6169 NE Milton Street Portland, OR 97213

1317 NW 24th Ave., Portland, Oregon 97210

April 16, 2025

Testimony: Support for RFFA Funding Request for Earthquake Ready Burnside Bridge Project

To: JPACT Committee Members:

By way of introduction, I am and architect and urban designer who has worked in Portland for over 40 years. I was the founding chair of the Willamette Light Brigade, which is gradually lighting our river bridges; I co-founded the Portland Winter Festival which held its tenth event this year with over a quarter of a million Downtown attendees; and I have been engaged on EQRB as an advisor from the outset.

Burnside will be the only major arterial capable of crossing the Willamette after a major earthquake. Burnside Street has few overhead structures through the city, so can be restored quickly to full service. After 'the big one', Burnside will become the most important transportation corridor in the region.

I visited Christchurch, New Zealand six years after their earthquake. The remains of as many unreinforced masonry buildings as Portland had, six years later, been cleared and the lots seeded with grass or brought back to commercial use using modified freight containers.

The first days and weeks following a major subduction event, medical and other emergencies will rely entirely on the Burnside Bridge. It will be essential to Metro and other local services. Please support funding to this critical infrastructure.

Sincerely,

Paddy Tillett RIBA, FRTPI, FAICP, FAIA (emeritus)

From:	Ed Wortman <ed.wortman@comcast.net></ed.wortman@comcast.net>
Sent:	Wednesday, April 16, 2025 2:21 PM
То:	Legislative Coordinator
Subject:	[External sender]RFFA Funding Request for Burnside Bridge

CAUTION: This email originated from an External source. Do not open links or attachments unless you know the content is safe.

JPACT Committee Members:

The Portland metropolitan region has many transit-oriented funding needs but none greater than the need for a new earthquake-resistant Burnside Bridge. Once the expected subduction earthquake happens, there will be NO transit routes available across the Willamette River in or near downtown Portland, the region's core — no bus lines, no light rail, no trolley lines, no pedestrian or bicycle routes — unless the proposed new Burnside Bridge is available.

My wife and I are now moving from our 30-year home in Southwest Portland to an apartment in the Northeast sector of the city. One reason for our move is the fear of being trapped on the west side of the Willamette after the big earthquake with only limited access to necessities such as drinking water, electricity, gas, food, medical services, etc. The 200,000 or so SW Portland residents and workers won't be the only folks in this predicament. The 600,000 residents of Washington County will be in the same situation.

THE LACK OF A DEPENDABLE WAY TO CROSS THE WILLAMETTE IN PORTLAND AFTER A MAJOR EARTHQUAKE IS TRULY A REGIONAL ISSUE, NOT JUST A MULTNOMAH COUNTY CONCERN. THE NEED FOR A NEW BURNSIDE BRIDGE IS CRITICAL SINCE NEARLY A QUARTER OF THE STATE'S POPULATION AND A MAJOR PART OF THE STATE'S ECONOMIC ENGINE WILL BE IMPACTED IF THE BRIDGE IS NOT BUILT BEFORE THE BIG QUAKE HITS.

Providing funding for the Earthquake Ready Burnside Bridge project through the RFFA program will benefit everyone in the Metro region in two related ways:

1. Help ensure that the 19-mile Burnside Street emergency lifeline route will still be functioning from end-to-end after a major earthquake.

2. Help Multnomah County produce a new bridge that will offer much-improved facilities for TriMet bus riders, pedestrians and bicyclists (as well as for possible future MAX or Portland Streetcar riders).

Sincerely, Edward (Ed) Wortman

From: Sent: To: Subject: Sharon Wood Wortman <bridgestories@icloud.com> Tuesday, April 15, 2025 10:24 PM Legislative Coordinator [External sender]Earthquake Ready Burnside Bridge

CAUTION: This email originated from an **External source**. Do not open links or attachments unless you know the content is safe.

To Whom It May Concern:

As the author of *The Portland Bridge Book*, first published in 1989 by the Oregon Historical Society Press, I have been writing and teaching about the big river bridges located across the lower Willamette River for more than three decades.

Most recently (since 2017), I have been a volunteer member of a series of citizen committees dedicated to getting at least one big river bridge designed and built to remain standing after the subduction zone earthquake that we all know is coming — not if, but when.

I urge Metro to approve the Regional Flexible Funds' bond measure that would assist in the realization of that bridge, i.e., a new and earthquake ready Burnside Bridge — the city's lone designated Lifeline Corridor bridge — and in the full amount of \$25 million as requested by Multnomah County.

I have seen the drawings for the proposed life-saving Burnside Bridge. My question is how can lives be saved if the forces of short-sightedness prevail at this critical design juncture?

Sincerely, Sharon Wood Wortman 3270 SW Fairmount Blvd. Portland, OR 97239

Appendix E: Online Survey Written Comment Received

Public comments on proposed projects for Step 2 2028-30 Regional Flexible Funds.

May 2025

Appendix E: Online Survey Written Comment Received

Public comments on proposed projects for Step 2 2028-30 Regional Flexible Funds.

May 2025

Project Name	Applicant	Support Rating	Comment
Clackamas Industrial Area Improvements: SE Jennifer Street Multi-use Path	Clackamas County	1	Doesn't connect to any notable existing infrastructure, so I don't imagine this creates any new riders
Clackamas Industrial Area Improvements: SE Jennifer Street Multi-use Path	Clackamas County	1	Why has there been so much focus on 'Sunrise Corridor' area the last few years? The county should focus its transportation funding on existing population centers, such as cities and urbar resources toward unincorporated areas that encourage further sprawl. Prioritizing urban infrastructure ber Additionally, this particular project appears to disproportionately benefit a single wealthy landowner, Terry use of public funds.
Clackamas Industrial Area Improvements: SE Jennifer Street Multi-use Path	Clackamas County	2	\$8m for sidewalks? really. Is this the best way to spend tax payer funds. Yes its tax payer even when it com
Clackamas Industrial Area Improvements: SE Jennifer Street Multi-use Path	Clackamas County	3	Clackamas County keeps asking cities to subsidize services to urban unincorporated areas through the l should not be prioritizing spending in unincorporated areas they should annex or incorporate as their ow but I do think it has some merit in that it supports the Veterans' Village and Clackamas Village transitional
Clackamas Industrial Area Improvements: SE Jennifer Street Multi-use Path	Clackamas County	3	Fill the gaps for pedestrian and bike safety and access!
Clackamas Industrial Area Improvements: SE Jennifer Street Multi-use Path	Clackamas County	4	There are many workers in the area who are forced to walk in the street with semis. This important connec
Clackamas Industrial Area Improvements: SE Jennifer Street Multi-use Path	Clackamas County	4	This is an area that desperately needs non-motorized transportation infrastructure! I'm concerned, though endreally, the entire length of Jennifer Street from 82nd to 135th needs protected bike and pedestrian rou Hopefully this is integrated into the Sunrise Corridor planning and this proposed project is simply a segmen
Clackamas Industrial Area Improvements: SE Jennifer Street Multi-use Path	Clackamas County	5	Great project, demonstrating how to provide safe bicycle infrastructure in an industrial area. Portland, sha
Clackamas Industrial Area Improvements: SE Jennifer Street Multi-use Path	Clackamas County	5	Those who live in the area deserve this improvement.
Clackamas Industrial Area Improvements: SE Jennifer Street Multi-use Path	Clackamas County	5	Infrastructure investment, particularly active transportation investment, in the Clackamas Industrial area l access and opportunity to many of the workers who work in the industries along SE Jennifer.
Gladstone Historic Trolley Trail Bridge Construction	Gladstone	1	isn't this currently open to bikes/peds?
Gladstone Historic Trolley Trail Bridge Construction	Gladstone	1	This is outrageous when ODOT is saying we are out of money and peoples lives are at risk due to the road c
Gladstone Historic Trolley Trail Bridge Construction	Gladstone	1	This project will greatly enhance economic development in downtown Gladstone and encourage more coll
Gladstone Historic Trolley Trail Bridge Construction	Gladstone	2	This might make me want to visit this area.
Gladstone Historic Trolley Trail Bridge Construction	Gladstone	3	Would be swell to have this connection again.
Gladstone Historic Trolley Trail Bridge Construction	Gladstone	3	I would appreciate this bridge as a local resident, but I'm not certain how necessary it is given that there is
Gladstone Historic Trolley Trail Bridge Construction	Gladstone	4	Well, I love this idea, but I would point out that there is already a bridge crossing the Clackamas River at 82 sure if this one is needed, but it would be cool.

panized areas of North Clackamas County, rather than directing penefits more residents and supports sustainable growth. rry Emmert, making other projects on the list a more deserving

mes from the Feds.

e Library District as well as these transportation dollars. We own city. I would ordinarily have been inclined to rate this a 1, al housing.

ection will increase safety.

gh, that the proposed segment is poorly connected at either routes to serve local communities and employment centers. nent of a contiguous route improvement.

narpen your pencils and take note, this is how you do this.

a has been too-long overlooked. This critical work would unlock

l conditions

ollaboration between Oregon City and Gladstone.

is another bike/ped bridge a few blocks away.

32nd Ave, which is just a hop, skip and a jump to the east. Not

Project Name	Applicant	Support Rating	Comment
Gladstone Historic Trolley Trail Bridge Construction	Gladstone	4	It is the missing link to the Trolley Trail and many others. I see it as a missing link; I have walked and biked t Milwaukie to Oregon City and this would really be a valuable link.
Gladstone Historic Trolley Trail Bridge Construction	Gladstone	4	Interesting idea that would give this area more access. But i d like to see some sort of river access for peop walking or riding through. In some ways i wonder what is the goal here for the money? Will parking nearby b riverside. Not everyone will bike there.
Gladstone Historic Trolley Trail Bridge Construction	Gladstone	4	This is an excellent project proposal. I ride the Trolley Trail frequently, and currently the route requires a ler again. This would finally provide a direct link across the Clackamas River for people walking and biking betw City area.
Gladstone Historic Trolley Trail Bridge Construction	Gladstone	4	Here's another no brainer! This provides an offroad connection from one side of the river to the other, offer connects to an existing offroad trail, the Clackamas River Greenway Trail! It provides both residents and to and especially allows the neighbors to the north easy access right out there doors to recreation!
Gladstone Historic Trolley Trail Bridge Construction	Gladstone	4	Much needed connection. This area has historically been underserved. It's supported by the residents of t
Gladstone Historic Trolley Trail Bridge Construction	Gladstone	5	This project would dramatically improve bike and pedestrian linkage between Oregon City and downtown N
Gladstone Historic Trolley Trail Bridge Construction	Gladstone	5	I understand Oregon City's desire for the path to Tumwata Village/the falls, but public visitation of the falls priority, to provide a safe and easy connection from the Gladstone/Oak Lodge area to Oregon City.
Gladstone Historic Trolley Trail Bridge Construction	Gladstone	5	This would be a great addition to our bike/ped infrastructure and a tourism boost as well.
Gladstone Historic Trolley Trail Bridge Construction	Gladstone	5	We need this over-the-Willamette connector!
Gladstone Historic Trolley Trail Bridge Construction	Gladstone	5	This may be the coolest project of this cycle. This regional trail will serve people from all counties and help
Gladstone Historic Trolley Trail Bridge Construction	Gladstone	5	Awesome project!!
Gladstone Historic Trolley Trail Bridge Construction	Gladstone	5	Project cost is not prohibitive. Excellent use of funds. Having this safe/improved connection is ideal.
Gladstone Historic Trolley Trail Bridge Construction	Gladstone	5	There's alerady a nice footbridge at Cross Park. I'd rather see the money go toward a shoulder on Clackam or even a footbridge over the Willamette near Oregon City.
Gladstone Historic Trolley Trail Bridge Construction	Gladstone	5	this would improve my commutes around this area. I live in multnomah but work in Clackamas/Oregon City
Gladstone Historic Trolley Trail Bridge Construction	Gladstone	5	I appreciate that the funding would actually be constructing a connection for users and not just planning m
Gladstone Historic Trolley Trail Bridge Construction	Gladstone	5	This has all the makings for a safe and gorgeous opportunity to move from Gladstone to Oregon City. It sour towns. Very much looking forward to it and I hope it gets the funding.
Gladstone Historic Trolley Trail Bridge Construction	Gladstone	5	Giving the Trolley Trail a direct connection to Oregon City would dramatically increase its usefulness. Walk Boulevard is neither attractive nor safe, and the 82nd Avenue Bridge is too far east to be convenient.
Gladstone Historic Trolley Trail Bridge Construction	Gladstone	5	Yes.
Gladstone Historic Trolley Trail Bridge Construction	Gladstone	5	Biking and walking really improve a city.

I the trails nearby many time on both sides of the river, from

ple there in the plan. As this will be a huge temptation while be included as this will open a large portal to the other

engthy detour to the old 82nd Drive bridge to the east and back etween the Portland/Milwaukie/Gladstone area and the Oregon

ering a more scenic passage than the car bridge, and also tourists to really enjoy the area offroad with biking and walking,

f the area.

n Milwaukie & beyond

Its is still some years out. This project should be a higher

p Gladstone and Oregon City thrive

mas River Drive (currently a death wish for anyone on a bicycle)

ity.

more.

ounds like a fantastic day trip to spend some time in these

alking or biking across the Clackamas River on McLoughlin

Project Name	Applicant	Support Rating	Comment
Gladstone Historic Trolley Trail Bridge Construction	Gladstone	5	Great to enable crossing away from busy car route on McLoughlin. Encourages access to the waterfront a
Gladstone Historic Trolley Trail Bridge Construction	Gladstone	5	I think this project will increase the walk ability of the Clackamette area. Having recently been in Bend, O river, the Clackamas river could use more. I also believe with the proposed projects in Oregon City, this b them. It would make the area more connected and help to make individuals more healthy by increasing w bring visitors from elsewhere in the metro area, and it would be a positive addition for all.
Gladstone Historic Trolley Trail Bridge Construction	Gladstone	5	Bridges connect communities. Rivers, though vital and beautiful, need more options for crossing them. G for both walkers and bikers and auto traffic.
Gladstone Historic Trolley Trail Bridge Construction	Gladstone	5	This project replaces a historic, vital pedestrian and bicycle connection between Gladstone and Oregon (soon-to-be-adopted town center. The connection would benefit residents and visitors from many parts of loop suitable for walkers, riders and strollers of all ages.
Gladstone Historic Trolley Trail Bridge Construction	Gladstone	5	Another non car crossing of the river in this area will be popular
Gladstone Historic Trolley Trail Bridge Construction	Gladstone	5	Great concept and appears to lead into the one in Oregon City; address a key regional pathway.
Gladstone Historic Trolley Trail Bridge Construction	Gladstone	5	This project will transform downtown Gladstone by connecting pedestrians and cyclists to downtown Ore from Milwaukie as they complete the Trolley Trail. It will help spur more economic development and invest
Gladstone Historic Trolley Trail Bridge Construction	Gladstone	5	A great opportunity for connectivity between Gladstone and the trails to Oregon City
Gladstone Historic Trolley Trail Bridge Construction	Gladstone	5	creates a safety corridor and access.
OR 212/224 Sunrise Hwy Phase 2: Bike/Ped Facilities and Interchange Improvements (CON)	Happy Valley	1	More lanes for cars? No thank you.
OR 212/224 Sunrise Hwy Phase 2: Bike/Ped Facilities and Interchange Improvements (CON)	Happy Valley	1	The county should not be prioritizing transportation funding in unincorporated areas. This funding should cities, or of urbanized North Clackamas County. Not to encourage more development outside the urban landowner, Terry Emmert. Any other project on the list is more meritorious than this one.
OR 212/224 Sunrise Hwy Phase 2: Bike/Ped Facilities and Interchange Improvements (CON)	Happy Valley	1	This should be lowest priority based on how many people it would actually help. Please focus on population
OR 212/224 Sunrise Hwy Phase 2: Bike/Ped Facilities and Interchange Improvements (CON)	Happy Valley	1	Other project are much more worthy. This would be a step in the wrong direction.
OR 212/224 Sunrise Hwy Phase 2: Bike/Ped Facilities and Interchange Improvements (CON)	Happy Valley	1	Correcting my number here. Selected wrong end on my prior comment NOT supporting this project when help connect existing already built corriders that can carry so many more pedestrians and bicyclists!
OR 212/224 Sunrise Hwy Phase 2: Bike/Ped Facilities and Interchange Improvements (CON)	Happy Valley	1	This looks like a car project rather than bike ped as claimed in the title

areas for paddling.

R and seeing how many pedestrian bridges they have over their ridge would allow Gladstone residents to easily come and use valking loop options. I do believe good walking loops would

Setting pedestrians and bike safely away from traffic is better

City. The Gladstone end of the bridge connects to Gladstone's f the metro area by creating a Clackamas River bike and ped

egon City safely and conveniently. It will invite more bike traffic stments into the downtown Gladstone Area.

be spent to support current population centers -- residents of core. Moreover, this is a total boon to one wealthy Republican

ion centers, not special interests by property owners.

n so many others cost so much less for much larger results that

Project Name	Applicant	Support Rating	Comment
OR 212/224 Sunrise Hwy Phase 2: Bike/Ped Facilities and Interchange Improvements (CON)	Happy Valley		I would much rather see this amount of money spent in areas where there is more population that will use r Please prioritize other projects over this one.
OR 212/224 Sunrise Hwy Phase 2: Bike/Ped Facilities and Interchange Improvements (CON)	Happy Valley		Happy Valley was a massive mistake on the part of Metro. The Sunrise Highway should NEVER have been b without having a light rail line or a designated walkable town center. Doubling down on these mistakes wou Cancel the 2nd turn lane, make this focus just on the bicycle infrastructure, and come back next time.
OR 212/224 Sunrise Hwy Phase 2: Bike/Ped Facilities and Interchange Improvements (CON)	Happy Valley	1	Please do not fund this project that is part of a larger freeway/expressway project that is contrary to so mar dressing up a highway improvement as an active transportation project.
OR 212/224 Sunrise Hwy Phase 2: Bike/Ped Facilities and Interchange Improvements (CON)	Happy Valley	1	I don't feel like this is necessary. There are much worse traffic management issues nearby at Carver (no pro at Foster and 212 routinely backs up traffic for miles). An off-highway bike/ped trail would be a safer altern
OR 212/224 Sunrise Hwy Phase 2: Bike/Ped Facilities and Interchange Improvements (CON)	Happy Valley	2	Please do not use bike/ped money to further highway expansion projects.
OR 212/224 Sunrise Hwy Phase 2: Bike/Ped Facilities and Interchange Improvements (CON)	Happy Valley	3	I have driven to Carver many times, so I am quite familiar with this route. However, I feel that the hyper-loc myself.
OR 212/224 Sunrise Hwy Phase 2: Bike/Ped Facilities and Interchange Improvements (CON)	Happy Valley	4	Very dangerous intersection that is car-centric. This improvement would be very helpful for the thousands commercial area and the many neighborhoods to the south of the intersection. Traffic is also very busy, so
OR 212/224 Sunrise Hwy Phase 2: Bike/Ped Facilities and Interchange Improvements (CON)	Happy Valley	5	This intersection is terrible! It's always backed up and that makes it hard to make the turn to or from 152nd
OR 212/224 Sunrise Hwy Phase 2: Bike/Ped Facilities and Interchange Improvements (CON)	Happy Valley	5	I grew up in Clackamas County and used to commute through here. It's long overdue for multimodal impro West route through northern Clackamas County. The people living in this community deserve to be safe an
OR 212/224 Sunrise Hwy Phase 2: Bike/Ped Facilities and Interchange Improvements (CON)	Happy Valley	5	This simply will not serve many people. Funds should be prioritized & allocated for projects in areas with h existing networks tied together!
OR 212/224 Sunrise Hwy Phase 2: Bike/Ped Facilities and Interchange Improvements (CON)	Happy Valley	5	The Sunrise Corridor has a major need for improvement to ensure multimodal uses of the road are possible community closer to bike/walk accessibility and support broader access in the area.
OR 212/224 Sunrise Hwy Phase 2: Bike/Ped Facilities and Interchange Improvements (CON)	Happy Valley	5	This corridor is in great need of improvements and I'm glad to hear that this solution is compatible with the
OR 212/224 Sunrise Hwy Phase 2: Bike/Ped Facilities and Interchange Improvements (CON)	Happy Valley	5	This is a forward-thinking project connecting much of Happy Valley and the Portland metro area to farther a love to be able to bike to my family in estacada, but currently would need to ride all the way north to the spr

se the infrastructure than in an unincorporated industiral area.

built; Happy Valley should NEVER have been allowed to grow rould just show how much the Metro council DOES NOT GET IT.

any regional policy goals. This is a "green-washing" project,

protected left turn onto the bridge) and Damascus (traffic signal rnative.

ocal residents should have more of a say than others such as

Is of residents in the area. It's the only connection between the so this would help that issue as well.

nd Avenue.

rovements. It's regionally significant as it is the primary Eastand separated from commuter traffic.

highest number of people who can benefit & that helps get

ble. This project would be the first step in bringing the

e larger project.

er areas such as Estacada. In my situation, for example, I would springwater corridor to do so safely.

Project Name	Applicant	Support Rating	Comment
OR 212/224 Sunrise Hwy Phase 2: Bike/Ped Facilities and Interchange Improvements (CON)	Happy Valley	5	I ride this section of roadway at least three times a week and it would be so much safer for me on my comm narrow shoulder. People drive carelessly here and are in a hurry and they don't take into consideration how allow me to safely commute to and from work via bike
OR 212/224 Sunrise Hwy Phase 2: Bike/Ped Facilities and Interchange Improvements (CON)	Happy Valley	5	It would be amazing!!! Please please please!!
OR 212/224 Sunrise Hwy Phase 2: Bike/Ped Facilities and Interchange Improvements (CON)	Happy Valley	5	This area is extremely unnerving to be a pedestrian and there is a great need to make this area safer and m
OR 212/224 Sunrise Hwy Phase 2: Bike/Ped Facilities and Interchange Improvements (CON)	Happy Valley	5	This intersection has been failing for years and is one of the more critical areas needing improvement in th
Lakeview Blvd - Jean Rd to McEwan Rd	Lake Oswego	1	Deliver a cycle track or a bike/ped trail adjacent to the project. Road widening by itself is a horrible waste o
Lakeview Blvd - Jean Rd to McEwan Rd	Lake Oswego	1	This is a small street with an easily accessible parallel route. traffic calming and shared facilities would be
Lakeview Blvd - Jean Rd to McEwan Rd	Lake Oswego	1	GTFO. When the public gets unencumbered access to the lake they can start making demands for funds.
Lakeview Blvd - Jean Rd to McEwan Rd	Lake Oswego	3	A moderate price tag and worthy project.
Lakeview Blvd - Jean Rd to McEwan Rd	Lake Oswego	5	I am writing on behalf of Lake Oswego School District to urge the advocacy for the construction new sidew neighborhood, specifically to extend the infrastructure Lakeview Blvd to 65th Avenue. This is a light indust with large vehicles and walkers to our schools. This request is in light of a recent significant investment in within the Lake Oswego School District. This school is intended to serve students, many of whom will be w is imperative that we ensure safe and accessible walking routes for these students and their families. This both pedestrians and business traffic.
Lakeview Blvd - Jean Rd to McEwan Rd	Lake Oswego	5	This is an important project for students getting to LO's largest new elementary school that does not have s to walk in the street along a busy industrial road that also hosts a busy central bus school bus barn.
Lakeview Blvd - Jean Rd to McEwan Rd	Lake Oswego	5	This is an underfunded area between Lake Oswego and Tualatin that constructing this project would benef walkable facilities to residents of Rivergrove, unincorporated Clackamas County, and unincorporated Was invest in this sort of a project.
Railroad Avenue Multiuse Path: 37th Avenue to Linwood Avenue	Milwaukie	1	Complete waste of money. Such a small strip of what you call 'connection' to Milwaukie. Linwood has NOT shopping strip mall. This is NOT well thought out! Rarely do you see people walkingTHEY DRIVE and will of major new thing people will fill with usage. Look at the mess on Linwood with the ULTRA WIDE sidewalks the THESE USERS? The roadway which is widely used has been DANGEROUSLY narrowed. Drive on both roads finding documented information was used to justify the Linwood project and the same for your new want for crap.
Railroad Avenue Multiuse Path: 37th Avenue to Linwood Avenue	Milwaukie	1	I don't feel this is a good use of funds. There are many other ways to get from one end of this proposed pro of natural areas would be tremendous. It ain't broke, so don't (try to) fix it. It is no secret that the intersect used. The railroad crossing adds further delays for traffic. Adding the path would be unsafe and would add
Railroad Avenue Multiuse Path: 37th Avenue to Linwood Avenue	Milwaukie	1	This road is already too narrow for the car lanes as it is. The roadway should be widened and improved before

nmute if I didn't have to navigate this intersection on the very ow dangerous it is for other road users. A multi use path would

more accessible by foot and bike.

the region.

of funds.

be much better than expanding the roadway

walks and roadway improvements in the Rosewood strial area and residential. The road is shared by manufacturing n our community—the construction of a new \$43 million school walking from the Rosewood and Bryant neighborhoods, and it is project would be a significant improvement in the area for

e safe bike or walk areas. Students along this route are forced

efit residents and employers. The corridor would also provide ashington County. None of those jurisdictions would otherwise

OTHING to connect to and Milwaukie is just the New Season ll continue to drive. You imagine if it is built it will become some that supposedly walkers and bikers are busing... WHERE ARE ds frequently and rarely see walkers or bikers. So what fact t for a project on Railroad roadway. Just STOP this wasteful

roject to the other. The upheaval required and the destruction ction of Harmony, Linwood, and Railroad is extremely heavily dd additional, unnecessary delays for motorists.

efore any walking path should be created.

Project Name	Applicant	Support Rating	Comment
Railroad Avenue Multiuse Path: 37th Avenue to Linwood Avenue	Milwaukie	2	I like the idea of a trail but this intersection is awful and dangerous. Harmony Rd. Crossing at the railroad is
Railroad Avenue Multiuse Path: 37th Avenue to Linwood Avenue	Milwaukie	3	I fully support the creation of a bike path along Railroad Avenue. I just want the decision makers to know the up traffic due to their inefficency, and should be converted to sensored signals that can skip, extend, or sh
Railroad Avenue Multiuse Path: 37th Avenue to Linwood Avenue	Milwaukie	3	Will this path bring homelessness into our neighborhoods and will crime rise due to easier access. How m Campbell elementary?
Railroad Avenue Multiuse Path: 37th Avenue to Linwood Avenue	Milwaukie	4	People walk along this road but have no place to be. Cars all speed and the sides of the road are covered in
Railroad Avenue Multiuse Path: 37th Avenue to Linwood Avenue	Milwaukie	4	great idea
Railroad Avenue Multiuse Path: 37th Avenue to Linwood Avenue	Milwaukie	4	looks like it would be a very useful connection.
Railroad Avenue Multiuse Path: 37th Avenue to Linwood Avenue	Milwaukie	4	While i love the idea, making the intersection between Rail, Harmony road smoother would make more se adding public/pedestrian layers could result in tragedy. Addressing the intersection and incorporate it in t
Railroad Avenue Multiuse Path: 37th Avenue to Linwood Avenue	Milwaukie	4	I would like to see a safe walking path on at least one side of Railroad Ave. I would also love to see a senso out on Railroad and to slow down traffic. More and more vehicles use Railroad to get to the Milwaukie Marl construction begins on King Rd and Monroe St, I think the traffic will really increase.
Railroad Avenue Multiuse Path: 37th Avenue to Linwood Avenue	Milwaukie	5	This multiuse path would provide a key connection to help people walk and bike safely between Milwaukie Town Center area. The project would also help kids get to school safely at Cascade Heights Charter Schoo area to the south too. Bus lane improvements could help provide more frequent transit in or through Milwa project!
Railroad Avenue Multiuse Path: 37th Avenue to Linwood Avenue	Milwaukie	5	This would be a great place for a Multiuse path. It connects the 224 Shopping Mall (New Seasons, Planet F There really is a missing link here and this would complete it very well. Thank you for considering this!
Railroad Avenue Multiuse Path: 37th Avenue to Linwood Avenue	Milwaukie	5	Being a buffer zone, costs for this are relatively low and offer a lot of benefit for relatively little buck. A good this area of Milwaukie.
Railroad Avenue Multiuse Path: 37th Avenue to Linwood Avenue	Milwaukie	5	This project is an excellent opporutnity to link several large scale housing developments in adjacent neigh College, local schools, and the North Clackamas Aquatic Center. It is currently unsafe to walk, bike, or roll infrastructure.
Railroad Avenue Multiuse Path: 37th Avenue to Linwood Avenue	Milwaukie	5	This would encourage cycling and walking on Railroad and would create alternate bus/cycle routes since t & Linwood pedestrian/bike corridors, it would create the ability to walk to the Milwaukie Marketplace from property values. It would also connect the Minthorn natural area to neighborhoods nearby. This would be o unused land on Railroad that would give ample room for such improvements. This would only be beneficia accessible and provide alternatives for transport. I live off Stanley in a small development (the Grove) and am constantly looking for ways to ride my bike inst walk/ride my bike to the gym, or get a coffee, or get something small from the grocery store. There are elem that could do with more transportation options. This is honestly my dream project, as insane as that sound

is a huge road hazard and there is always bad backups here.

that the signals at Harmony Road and Linnwood Avenue back shorten phases based on real-time traffic demand.

nuch more foot traffic can I expect living close to Hector

I in trash and steep slopes

ense with this project. That intersection is not smooth and this.

sor-sensitive stop light at Home to make it easier for cars to get arketplace and downtown Milwaukie. Especially when

ie, the North Clackamas Aquatic Park, and the Clackamas ol and help people get to their jobs in the Milwaukie industrial aukie, decreasing reliance on cars. This is a very important

Fitness, etc.) with the bike path on Linwood Ave and Lake Rd.

od and safe east-west bumper is definitely something lacking in

hborhoods with natural spaces, Clackamas Community oll along this route, given the speed of cars and lack of

the 34 and 152 run infrequently. It would connect the Monroe n neighborhoods off Linwood - improving walk scores and of great benefit to the community and there's quite a lot of ial to the community and would help make the entire area more

stead of driving. This would be such a perfect way for me to mentary schools, playing fields, natural areas all off Railroad nds.

Project Name	Applicant	Support Rating	Comment
Railroad Avenue Multiuse Path: 37th Avenue to Linwood Avenue	Milwaukie	5	This project would provide much needed linkage between 37th Ave and the multi-use path on Linwood, ever Center The existing bike lane on Railroad is dangerous
Railroad Avenue Multiuse Path: 37th Avenue to Linwood Avenue	Milwaukie	5	This has been needed for decades. I can't think of many roads in the metro area that have as much use and needs to happen. I'm willing it to happen. I'm excited for its completion.
Railroad Avenue Multiuse Path: 37th Avenue to Linwood Avenue	Milwaukie	5	Currently they are few areas along this route that have a sidewalk or safe place to walk or ride a bike. It wou Marketplace/Seven Acres area with the Clackamas/Sunnyside area that just doesn't exist for people not us
Railroad Avenue Multiuse Path: 37th Avenue to Linwood Avenue	Milwaukie	5	This project has been in the minds of Milwaukians for many years. It is extremely unsafe to walk or bike that the Milwaukie Market place area to Linwood. I have walked it and bike parts of it (highly unnerving for an ex many kids could walk or ride to but cannot due to the unsafe conditions. If we really want kids/people to be for them to use in their everyday lives. YES to Railroad Ave Multiuse Path!
Railroad Avenue Multiuse Path: 37th Avenue to Linwood Avenue	Milwaukie	5	This would be awesome! This is a major thruway and would be great to have a bike path here. without a bike
Railroad Avenue Multiuse Path: 37th Avenue to Linwood Avenue	Milwaukie	5	Vital connection where there is non, traffic needs to share this thoroughfare
Railroad Avenue Multiuse Path: 37th Avenue to Linwood Avenue	Milwaukie	5	This would tie in greatly to other adjacent investments already made by the City of Milwaukie, further buildi has shown commitment to building out a bike network with the only hurdle being funds. They put in the pol directly to active transportation projects, but of course that can only fund so much. With Metro's help Milwa make the biggest dent in carbon emissions! Railroad ave is currently the most direct route for many to the Marketplace, a large portion of public commerce in the city, but many are not prepared to use it because it
Railroad Avenue Multiuse Path: 37th Avenue to Linwood Avenue	Milwaukie	5	We live off Railroad Ave and like many of our neighbors, we have young children. We would love to utilize a businesses in downtown Milwuakie. Currently it is very challenging to bike on Railroad Ave, due to the unsate to reach local businesses.
Railroad Avenue Multiuse Path: 37th Avenue to Linwood Avenue	Milwaukie	5	I live on SE Beckman Ave. and we are in great need of this type of pedestrian/bike pathway!
Railroad Avenue Multiuse Path: 37th Avenue to Linwood Avenue	Milwaukie	5	Right now getting to CCC's Harmony Campus and the N. Clackamas Aquatic Center is either dangerous or community that are currently really hard to access except via car! Adding a multiuse path will make a huge highly support it!
Railroad Avenue Multiuse Path: 37th Avenue to Linwood Avenue	Milwaukie	5	This is an essential arterial between ever growing Clackamas and and Dowtown Milwaukie and the Willame and would dramicially improve safety in what is otherwise a high speed corridor. Please get this done.
Railroad Avenue Multiuse Path: 37th Avenue to Linwood Avenue	Milwaukie	5	I biked this for the first time just last week on my new e-bike. While I am a fairly confident cyclist, I was unc especially along a section of road where drivers really like to go fast. A multi-use path in this location would
Railroad Avenue Multiuse Path: 37th Avenue to Linwood Avenue	Milwaukie	5	There have been people killed walking, jogging or running along side railroad avewith the increase in hou bike/pedestrian lane makes more sense than ever
Railroad Avenue Multiuse Path: 37th Avenue to Linwood Avenue	Milwaukie	5	I was just talking about this last weekend! A lot of people bike, walk, board on this very busy road which car sidewalk/bike path here would be HUGE for the area. Milwaukie is already adding biking lanes, pedestrian VERY needed project.

eventually linking to North Clackamas Park and Milwaukie

nd are as dangerous for anyone outside of an auto vehicle. This

ould be a great addition and way to connect the Milwaukie t using an automobile.

at stretch of road, though it is the straightest shot to get from experienced adult). There is a school next to Railroad Ave that be healthier then we need to make complete paths/sidewalks

ikepath it is unsafe to bike on this road.

lding on the network effect. Furthermore, the City of Milwaukie political work to raise money through a new fee that goes lwaukie could be the most bike friendly city in the region and e vast majority of employment in the city as well as Milwaukie it is a high stress route outside of car.

a bike path to commute to the grocery, library, parks and safe biking infastructure and it is challening to bike up the hill

or extremely meandering. These are important parts of our ge difference and make those spaces much more accessible. I

mette waterfront. It has a large amount of open right-of-way

comfortable at times biking directly alongside and with traffic, Ild be a great improvement to the area!

ousing in the area and increased traffic adding a

an cause stress to both the driver and pedestrian. Having a n safety near here. Why not add on to an already great and

Project Name	Applicant	Support Rating	Comment
Railroad Avenue Multiuse Path: 37th Avenue to Linwood Avenue	Milwaukie	5	I'm a very avid cyclist and have bike on this road for years since it's such a major pathway to get from the oa would allow for so many others who are not as hardy of cyclists as me to get to school, shop or work in a sa
Railroad Avenue Multiuse Path: 37th Avenue to Linwood Avenue	Milwaukie	5	It's a great idea. That road can only be used by cars as it is so dangerous and will give an excellent opportur extend further to the aquatic center via a pathway through the three creeks natural area. SE harmony road
Railroad Avenue Multiuse Path: 37th Avenue to Linwood Avenue	Milwaukie	5	This stretch of road isn't safe, and can only be improved if the decision is made to add a walk/bike corridor
Railroad Avenue Multiuse Path: 37th Avenue to Linwood Avenue	Milwaukie	5	THIS is the kind of project that Clackamas County should be prioritizing, NOT the Sunrise. This project wou parks. Although proposed by the City of Milwaukie, this project could be extended by the County up Harmo unincorporated Clackamas County around Clackamas Town Center the most densely-populated part of edge of Milwaukie, just a few blocks off the Harmony/Railroad intersection, which seems likely to be redev provides a great connection to the work the City and County have already done on Linwood Avenue. It's a 5
Railroad Avenue Multiuse Path: 37th Avenue to Linwood Avenue	Milwaukie		Railroad is a heavily traveled road with a bike lane on one side, only, and nowhere for pedestrians to walk o car, and there is no better or safer north/south route for anyone who doesn't use motorized transportaion. more people moving in, which has increased traffic on this road, and made it more dangerous to everyone v
Railroad Avenue Multiuse Path: 37th Avenue to Linwood Avenue	Milwaukie		The multiuse path would span 37th to Linwood, and provide a safe space for people to walk, bike, and roll. Heights Charter School (at the Campbell Elementary School site) or Clackamas Community College, and c Town Center area. It would also help people safely get to jobs in the industrial areas south of Railroad too.
Railroad Avenue Multiuse Path: 37th Avenue to Linwood Avenue	Milwaukie	5	This will increase property values, livablity, and connectivity in Milwaukie. It will also be a safer version of t
Railroad Avenue Multiuse Path: 37th Avenue to Linwood Avenue	Milwaukie	1 5	The nearest public transit opportunity is King so a safe, convenient method of travel along railroad would b bike/pedestrian friendly city.
Railroad Avenue Multiuse Path: 37th Avenue to Linwood Avenue	Milwaukie	5	This is very important for interconnectivity and active transportation in Milwaukie and throughout the North
Railroad Avenue Multiuse Path: 37th Avenue to Linwood Avenue	Milwaukie	5	This is a badly needed East-West connection that would benefit not just the adjacent neighborhoods, but v jobs centers across an urbanized region where dense infill is planned/encouraged.
Railroad Avenue Multiuse Path: 37th Avenue to Linwood Avenue	Milwaukie	5	Yes!!
Railroad Avenue Multiuse Path: 37th Avenue to Linwood Avenue	Milwaukie	5	This will be a huge win for Milwaukie and Clackamas County residents alike getting from one end of Milwau
Railroad Avenue Multiuse Path: 37th Avenue to Linwood Avenue	Milwaukie	5	Unsafe to walk or bike along railroad avenue. This project is greatly needed.
Railroad Avenue Multiuse Path: 37th Avenue to Linwood Avenue	Milwaukie	5	I live off the road, and I can tell you that I have had to go around in order to get from my house to the Milwau walk on the side. We should make it easier to have a straight shot to that area.
Railroad Avenue Multiuse Path: 37th Avenue to Linwood Avenue	Milwaukie	5	This is a high yield project for the overall cost. It would make a great straight-run path that would bring mar and over much closer to the SE 29th Greenway that then connects to the Springwater Trail headed for cent

oak street area to 82nd and clackmas town center. This path safer and quicker way.

unity to reach the aquatic center. I however think it should id is not that great for bikes as well. Maybe that's the plan?

or.

ould connect areas of housing with both commercial areas and nony Road to provide a crucial link for the residents of of the county. Moreover, there is a large farm parcel on the eveloped into needed new middle housing. This project also 5 out of 5, easily!

on either side. It is highly dangerous for anyone who is not in a n. There has been a lot of development in the area, and a lot ne who uses it.

II. It would help people safely get to schools like Cascade I connect to the North Clackamas Aquatic Park or Clackamas

this area for walkers and bike riders.

be a good step toward making Milwaukie a more

rth Clackamas region.

would also help fill gaps between residential, educational and

aukie to the other.

aukie Marketplace. This is because its scary to ride my bike or

any in to connect to cycle track up SE 37th, East on SE Monroe ntral Portland.

Project Name	Applicant	Support Rating	Comment
Railroad Avenue Multiuse Path: 37th Avenue to Linwood Avenue	Milwaukie	5	This project is long overdue and a much needed connection in Milwaukie/Clackamas County. I would love creates a very safe connection to the Community College Campus and North Clackamas Aquatics Park we accessing these facilities. The eastern end of RR ave is a particularly bad intersection for pedestrians and cyclists and I encourage all this intersection before building the RR ave MUP. I would suggest that the Rail Road Ave MUP get elevated that it is lifted above that intersection and then comes down on the south side of Harmony Rd as well as collanes. Creating an elevated MUP over this intersection would make it a much safer intersection. Timi employee who lived out Sunnyside Road and who wanted to ride to work in Milwaukie. She did feel safe in her only option. Consider and elevated structure like this: https://atlanta.urbanize.city/sites/default/files/styles/2018_artio8/Buckhead%20Loop%20PATH400%20bridge%20HUB404.jpg?itok=o6xVbQjG Or something like this: https://pbs.twimg.com/media/Dgj9VmuXUAAuQ0_jpg:large This Multi-Use path idea has been in the Milwaukie TSP going back to at least 2007 and the community corallow a much safer way for peds/bikes/ and disabled folks to move along RR ave. I have ridden my bike on driven along RR ave many times and encountered moms with strollers, cyclists, and folks riding mobility so sidewalk for them to use. Please build this!!
Railroad Avenue Multiuse Path: 37th Avenue to Linwood Avenue	Milwaukie	5	Awesome, let's do this!
Railroad Avenue Multiuse Path: 37th Avenue to Linwood Avenue	Milwaukie	5	This is a crucial project for residents that live in this area of Milwaukie. Railroad is a major thoroughfare for the area lacks a safe route for pedestrians.
Railroad Avenue Multiuse Path: 37th Avenue to Linwood Avenue	Milwaukie	5	This is a vital project to connect existing and future multi use paths in Milwaukie. Additional investments a Linwood, and Harmony for bikes and pedestrians. Elevated and separated crossing is one possible solutio
Railroad Avenue Multiuse Path: 37th Avenue to Linwood Avenue	Milwaukie	5	I see walkers and cyclists hugging the narrow shoulder on this busy road. It can be dangerous for pedestria proposal be approved and started as soon as possible.
Railroad Avenue Multiuse Path: 37th Avenue to Linwood Avenue	Milwaukie	5	Developing this multiuser path will provide better acces for three schools and connections from the city to side where there is no current sidewalk and this project would make it safer for bike, walkers and runners. enhancements that help slow traffic. Please fund this project!
Railroad Avenue Multiuse Path: 37th Avenue to Linwood Avenue	Milwaukie	5	This road is currently extremely dangerous for pedestrians and cyclists and the proposed multi-use path sl
Railroad Avenue Multiuse Path: 37th Avenue to Linwood Avenue	Milwaukie	5	I do not live in this neighborhood, but regularly drive down Railroad Ave. When I do see pedestrians, I worry and biking! A multiuse path would change it from hazardous to enjoyable.
Railroad Avenue Multiuse Path: 37th Avenue to Linwood Avenue	Milwaukie	5	This area has no sidewalks and is unsafe for pedestrians. It is a logical path for walkers and bikers to get a significantly increase livability, bikeability and safety in Milwaukie. Please, please, please put this path in make me feel so much safer for them getting around the city.

e to see it built and see it continue farther to the east so that it which would allow better and safer non-vehicle options for

all of the stakeholders to really consider how best to improve ed up into the air at the Linwood/Harmony/Lake intersection so coming down to meet the Linwood MUP and Lake Rd Bike no pass through this terribly busy area. The danger and nid cyclists and pedestrians stay away from this area. I have an n riding through this intersection and decided that driving was

rticle_image_1140x538/public/background/2022-

ontinues to hope that it gets built. Once it is constructed it will n RR ave in the past and it is extreemly dangerous. I have also scooters all using the roadway becasue there is no path or

or residents and safety personnel. Car traffic is constant but

are needed to improve the intersection at SE Railroad, ion.

ians and motorists especially when it's dark. I ask that this

to 82nd Ave. There are already a lot of users walking along the . Maybe it would also slow drivers down along railroad with

should be considered a high priority.

rry for their safety. This could be a great connector for walking

around the city, yet it is currently unsafe. This project would n! In a few years, my kids will be teenagers and this path would

Project Name	Applicant	Support Rating	Comment
Railroad Avenue Multiuse Path: 37th Avenue to Linwood Avenue	Milwaukie	5	Can we Eliminated Dangerous Railroad Crossing to an Grade Separate Overpass. Also to relocate the Inter McCain Heads with Yellow Reflective Borders. Can we widen Harmony Road to 5 Lanes from Highway 224
Railroad Avenue Multiuse Path: 37th Avenue to Linwood Avenue	Milwaukie	5	This addition of sidewalks is vital for the safety of locals. This area includes two schools and several large a children will be able to bike and walk to school once completed. Currently many of us drive a short distanc
Railroad Avenue Multiuse Path: 37th Avenue to Linwood Avenue	Milwaukie	5	This would be a huge relief to my family. My son has walked home from school since the 4th grade and had We also have adopted the block at 42nd and cannot safely pick up the trash most days due to speeding. Th 37th, providing us with safe walking access to the Milwaukie Marketplace and beyond.
Railroad Avenue Multiuse Path: 37th Avenue to Linwood Avenue	Milwaukie	5	People on bicycles need good parallel routes to 224.
Railroad Avenue Multiuse Path: 37th Avenue to Linwood Avenue	Milwaukie	5	This stretch of road is one of the most dangerous areas for a cyclist or pedestrian due to its high use as a "s history of fatalities and crashes along the road and there is a memorial is set up for those who've lost their ditches along the railroad and wetland ditches along the residential North side where you can often see ca Drainage issues means that pedestrians and cyclists are forced to travel inside the road which is already not the only light is as SE Linwood and SE Harmony, which gets heavily trafficked and backed up during rush how the most beautiful stretches of road in Milwaukie, with Minthorn hosting seasonal flocks of wood ducks, get while a mix of historic and new developments are situated on the north side. The pathway connects Milwau County to the Milwaukie Marketplace, making it easier for kids and people without cars to easily navigate to new 24-hour fitness, the upcoming Pietro's and the recently opened New Seasons, there is a lot of motivatifiat and not hilly stretch of road. It's long overdue to be upgraded: please help fund this important and high
Railroad Avenue Multiuse Path: 37th Avenue to Linwood Avenue	Milwaukie	5	As an avid runner and a family who loves to bike/walk in good weather, this bike path would provide us a sa center without having to use a vehicle. It also gives us access to other parks and playgrounds for the kids to to safely travel on, opening up more route options.
Railroad Avenue Multiuse Path: 37th Avenue to Linwood Avenue	Milwaukie	5	This would be an excellent project for improved pedestrian and biking access to downtown Milwaukie.
Railroad Avenue Multiuse Path: 37th Avenue to Linwood Avenue	Milwaukie	5	This would make traveling by bike or walking to the improved market area more safe, and alleviate congest
Railroad Avenue Multiuse Path: 37th Avenue to Linwood Avenue	Milwaukie	5	It is so dangerous for walking and biking on this road. Fully support a path on this road!
Railroad Avenue Multiuse Path: 37th Avenue to Linwood Avenue	Milwaukie	5	People die on this road, it's completely unsafe with no walking paths and no bike lanes yet there is tons of r last ten years from unsafe conditions here despite it being one of the feeder streets to downtown Milwaukie
Railroad Avenue Multiuse Path: 37th Avenue to Linwood Avenue	Milwaukie	5	This project would greatly increase connections between outer Milwaukie and even the CCC campus on Hashopping and grocery center. This would put resources within walking and biking distance with improved s

tersections to a Roundabout or a New Traffic Signal to standard 24 to Highway 213.

affordable housing apartment complexes. Many of our nce as this road is not safe for pedestrian or cycling use.

ad to weave through the neighborhood because RR is not safe. This would be a HUGE improvement for all those living beyond

"short cut" for cars that drive here to avoid the 224. There is a ir lives. The roadway has a soft shoulder leading into steep cars stuck in the muddy creek that appears in heavy rains. narrow for the two lanes present. There are few stop signs, and hours and disabled freight trains. It also happens to be one of geese and other upland birds on the south side of the road /aukie's Linwood neighborhood and unincorporated Clackamas e to our continually developing commercial centers. With the vation for pedestrians and cyclists to travel this way: a mostly ghly used space: help make it safer.

safe route to access the Milwaukie Marketplace shopping to safely visit. As a runner it provides another route/path for me

stion on the roadway.

f room! They're are several deaths I can remember from the kie gettin from the Linwood area

Harmony, to downtown Milwaukie and to the the closer l safety.

Project Name	Applicant	Support Rating	Comment
Railroad Avenue Multiuse Path: 37th Avenue to Linwood Avenue	Milwaukie	5	This project will improve safety and allow access to Grocery and other services without an automobile.
Railroad Avenue Multiuse Path: 37th Avenue to Linwood Avenue	Milwaukie	5	This would be amazing for our family. Our children would use it as would adults for a variety of different rea forward!
Railroad Avenue Multiuse Path: 37th Avenue to Linwood Avenue	Milwaukie	5	This path would improve the safety and the effectiveness of my ride to work and would allow me to have a r me on this narrow shoulder section
Railroad Avenue Multiuse Path: 37th Avenue to Linwood Avenue	Milwaukie	5	This would make a long stretch of road that would be perfect for bike commuting usable for bikes and not j
Railroad Avenue Multiuse Path: 37th Avenue to Linwood Avenue	Milwaukie	5	Very useful addition to non-motorized transport options from SE Portland/Milwaukee further SE. There is very this area
Railroad Avenue Multiuse Path: 37th Avenue to Linwood Avenue	Milwaukie	5	This is such a great place for a multiuse path!
Railroad Avenue Multiuse Path: 37th Avenue to Linwood Avenue	Milwaukie	5	There is no side walk or any space for pedestrians and bikers. Basically everyone just share the road which lane road while someone is walking on the side of the road and it is very narrow.
Railroad Avenue Multiuse Path: 37th Avenue to Linwood Avenue	Milwaukie	5	This is a main bicycle thoroughfare to get from other well-known and well-used bicycle paths (like 205 trail more accessible to pedestrians and cyclist, would definitely make it easier to traverse through the area wit
Railroad Avenue Multiuse Path: 37th Avenue to Linwood Avenue	Milwaukie	5	This would be a great addition to the area! People regularly walk along the road in this area and it is super d those neighborhoods and downtown Milwaukie or the aquatic center. Please fund this project.
Railroad Avenue Multiuse Path: 37th Avenue to Linwood Avenue	Milwaukie	5	The intersection on Harmony/LinWood/ Railroad/Lake Rd the street has a lot of lumps, humps, cracks and
Railroad Avenue Multiuse Path: 37th Avenue to Linwood Avenue	Milwaukie	5	Needed
Railroad Avenue Multiuse Path: 37th Avenue to Linwood Avenue	Milwaukie	5	Go look at the intersection during rush hour. It's abysmal. 7/11 parking lot makes it worse as patrons try to
Railroad Avenue Multiuse Path: 37th Avenue to Linwood Avenue	Milwaukie	5	This is a very unsafe road for pedestrians. I and my family do not walk, when we otherwise would, because
Railroad Avenue Multiuse Path: 37th Avenue to Linwood Avenue	Milwaukie	5	This project is much needed and overdue. This stretcher road is very dangerous for pedestrians and bikers, southeast Milwaukie with downtown. It would also help to connect to grocery stores, gyms, and other nece to ride their bikes to Milwaukie high school.
Railroad Avenue Multiuse Path: 37th Avenue to Linwood Avenue	Milwaukie	5	This area is growing with housing and apartment developments, which results in more car traffic as well as currently have very limited safe pedestrian/bike infrastructure in this area of Milwaukie. This would be a hurelementary schools directly in this path. There are also minimal residential properties directly along Railrow relatively flat making it very attractive for cycling. It would connect this part of Milwaukie to downtown libra community hub vision. It also would support Springwater Corridor use as Railroad would connect to Linwo pedestrian/cycling access to Metro as a whole.
Railroad Avenue Multiuse Path: 37th Avenue to Linwood Avenue	Milwaukie	5	Many people use the narrow path along the edge of this road, including children waiting for school buses a and at least one fatality. This road has become a through-way for Happy Valley residents to get across Milw
Railroad Avenue Multiuse Path: 37th Avenue to Linwood Avenue	Milwaukie	5	This road has become a through way for Happy Valley residents to get to 99E. It has become very dangerou

easons. We are very much in favor and hope this moves

a more direct route without having to worry about cars hitting

just speeding cars.

very little dedicated, protected non-motorized infrastructure in

ch is very dangerous. Cars are driving 35 mile/hr on a single

ail, Gladstone Trolley Trail, etc). Making this road safer and vithout having to go uphill and into Linwood area of Milwaukie.

dangerous. This path could also be a connection between

nd curves. Make it smoother and safer please.

to get in and out.

e of how concerning the road is.

rs. Putting a bike and walk path here would help connect outer cessities. It would also make it easier for high school students

as more families who need safe sidewalks/bike paths. We nuge safety improvement for the residents as well as the two road and ample shoulder for path development. The road is rary, City Hall, Max and retail/dining which supports our vood to Springwater, ultimately expanding the

and others. It's very dangerous and has had vehicle accidents ilwaukie to 99E and badly needs the project to be done.

ous for pedestrians and cyclists due to increased traffic.

Project Name	Applicant	Support Rating	Comment
Railroad Avenue Multiuse Path: 37th Avenue to Linwood Avenue	Milwaukie	5	This is a great project to get more people, adults and kids, out biking and walking safely!! It will allow peopl and to better access local schools
Railroad Avenue Multiuse Path: 37th Avenue to Linwood Avenue	Milwaukie	5	This is a central corridor from central to eastern-located neighborhoods in Milwaukie. This is needed for wa walk or bike on, and it should be.
Railroad Avenue Multiuse Path: 37th Avenue to Linwood Avenue	Milwaukie	5	I often use Railroad when on a run in the neighborhood and have had many scary encounters with cars get ensure greater safety for all who the road when walking, biking or running.
Railroad Avenue Multiuse Path: 37th Avenue to Linwood Avenue	Milwaukie	5	This would greatly improve the safety of children in the area, as it is near Linwood Elementary and Rowe Mi sidewalks it is extremely dangerous, but many of the more safe streets around Railroad don't connect, whi on Railroad would greatly improve our walking and cycling safety. Thank you!
Railroad Avenue Multiuse Path: 37th Avenue to Linwood Avenue	Milwaukie	5	This would resolve a MASSIVE accessibility, walkability, and active transportation access problem that cur There are lives being risked daily on this road as a result of inadequate walking and cycling access.
Railroad Avenue Multiuse Path: 37th Avenue to Linwood Avenue	Milwaukie	5	The intersection at Railroad/Linwood/Harmony needs work to reduce the size of hump north of the tracks, community center, though I love this project to add a bike lane to Railroad! Thank you!
Railroad Avenue Multiuse Path: 37th Avenue to Linwood Avenue	Milwaukie	5	This would be excellent - driving more cyclist traffic toward downtown Milwaukie businesses and keeping t
Railroad Avenue Multiuse Path: 37th Avenue to Linwood Avenue	Milwaukie	5	A dedicated pathway for non-motorized travel would make use of this corridor safer for those who do not w more folks to the outdoors around them!
Railroad Avenue Multiuse Path: 37th Avenue to Linwood Avenue	Milwaukie	5	This area is greatly lacking safe pedestrian access. Walkers in Milwaukie are very limited in having paths/s walkers. We would be able to get more exercise and enjoy the city more.
Railroad Avenue Multiuse Path: 37th Avenue to Linwood Avenue	Milwaukie	5	There are no sidewalks in this heavily used traffic corridor. The roads are particularly congested at rush ho think many people would bike or walk if there were dedicated pathways, This is a less affluent area than Ha would feel that their voices count & were heard if this project is completed. There are many children in this walking or biking. I hope serious consideration is given to this project. Thank you
Railroad Avenue Multiuse Path: 37th Avenue to Linwood Avenue	Milwaukie	5	This path connects two areas of Milwuakie together, giving all those that live in those communities and sur established bike and walk paths without having to bike/walk with vehicles. This also connects Sprinwater C Folks can exit the Springwater Coridoor path at Linwood, take Linwood to this new Railroad multi-use path recently built path on 37th. From there, they can cross McLoughlin at multiple intersections to then walk/b Oregon City. This path would also allow bikers and walkers to avoid the dangerous intersection at Harmony and the train tracks create an unsafe route. I am a regular biker and currently I have no choice but to bike w NE, this results in me often choosing to drive as I don't feel safe biking with cars for that long, especially wh this path very often and I highly recommend and support this project.
Railroad Avenue Multiuse Path: 37th Avenue to Linwood Avenue	Milwaukie	5	This is a very dangerous two-lane road with zero space for pedestrians. It would be in everyone's interest to
Railroad Avenue Multiuse Path: 37th Avenue to Linwood Avenue	Milwaukie	5	Can we Upgrade the Traffic Signals to 12,12,12 Standard McCain with Reflective Borders & a Flashing Yello Linwood, Railroad & Harmony is Ugly, Bad, Dangerous and Worst.
Railroad Avenue Multiuse Path: 37th Avenue to Linwood Avenue	Milwaukie	5	We need to do Grade Separation Project on Harmony Road. It is a Dangerous Intersection & Busy Street. Buse Congestion.
Railroad Avenue Multiuse Path: 37th Avenue to Linwood Avenue	Milwaukie	5	Can we Permanently Eliminate All Railroad Crossings, 100% to be Grade Separated Bridges Only?

pple to walk/bike to shop at the Milwaukie market place safely

walk-ability and connectivity in the city. Railroad is not safe to

etting too close. A sidewalk would be much appreciated and

Middle School. People drive very fast on Railroad and without hich forces pedestrians and cyclists onto Railroad. Sidewalks

urrently exists for local residents and families in this area.

s, and I wish it was safer to ride my bike to the Milwaukie

g them safe.

wish to drive all the time, and will allow greater access for

s/sidewalks to use. This would be a great addition to have for

hour. This project would improve this neglected area greatly. I Happy Valley. I believe the hard working people in the area his area, as well. This would provide them safer travel when

surrounding communities a way to move between already r Cooridor to downtown Milwaukie and, through that, Sellwood. th, and then walk or bike into downtown Milwaukie via the /bike north into Portland or South to the Trolley Trail and ony/Lake/Linwood/Railroad where multiple streets converge e with cars if I want to bike from the SE part of Milwaukie to the when I have my 7 year old on my bike. I personally, would use

to build a multiuse path now while there is still space.

ellow Arrow sharing on Steady Yellow. The Intersections on

Build Bridges over Railroads is Very Important to Save Life's &

Project Name	Applicant	Support Rating	Comment
Railroad Avenue Multiuse Path: 37th Avenue to Linwood Avenue	Milwaukie	5	This is a much needed improvement. Perhaps an elevated path with a guard rail and proper lighting for thos having the path elevated from street would add additional safety.
Railroad Avenue Multiuse Path: 37th Avenue to Linwood Avenue	Milwaukie	5	It will connect 2 elementary schools and a college to downtown and is an intregal connector to Clackamas
Railroad Avenue Multiuse Path: 37th Avenue to Linwood Avenue	Milwaukie	5	Connects 2 elementary schools and a college from down town to retail area making it safer and more enjoy
Railroad Avenue Multiuse Path: 37th Avenue to Linwood Avenue	Milwaukie	5	Separated pedestrian/bicycle use is badly needed along this route.
Railroad Avenue Multiuse Path: 37th Avenue to Linwood Avenue	Milwaukie	5	Railroad Ave. has always been dangerous for pedestrians and bikers for years, but now it seems to be a mathave lived on a side street for over 30 years that connects with Railroad and have seen the a huge increase Better yet, a bypass to connect to wherever people are going. A good time to view traffic congestion is 3:30 to 122nd and Sunnyside Rd,. from Home Ave/Railroad is 30 minutes during this time frame.
Railroad Avenue Multiuse Path: 37th Avenue to Linwood Avenue	Milwaukie	5	Railroad is currently very dangerous to walk or bike along. It would be a tremendous benefit to the commur thoroughfare.
Railroad Avenue Multiuse Path: 37th Avenue to Linwood Avenue	Milwaukie	5	This road absolutely needs a bike lane. I bike on it often.
Railroad Avenue Multiuse Path: 37th Avenue to Linwood Avenue	Milwaukie	5	This project will improve the safety of this street!
Railroad Avenue Multiuse Path: 37th Avenue to Linwood Avenue	Milwaukie	5	Can we widen Railroad Ave to 3 Lanes, One Lane in each direction with a Center Lane.
Railroad Avenue Multiuse Path: 37th Avenue to Linwood Avenue	Milwaukie	5	Can we Build a Bridge over Railroads on Harmony Road. Linwood @ Railroad Ave is Very Dangerous Interse
OR99E (McLoughlin Boulevard) 10th Street to tumwata village: Shared-Use Path and Streetscape Enhancements Project Development	Oregon City	1	Stop taking money from the roads. Our cars are being ruined by the state of the roads while money is diver
OR99E (McLoughlin Boulevard) 10th Street to tumwata village: Shared-Use Path and Streetscape Enhancements Project Development	Oregon City	1	This project is for a long pedistrian/bicycle bridge that by passes the downtown area of Oregon City. Is on t downtown area or to provide a reasonable connection for Oregon City Residents to connect to the propose river access therefore the only benefit is to provide a river view that is already provided with highway sidew the down town area (access proposed at each end of the bridge and at the existing arch bridge across the V for homeless camping and fishing access which leads one to suspect that the proposed long bridge would bridge would be located OVER the existing West Linn Sanitary Sewer conduit that connects West Linn to th approximately 30 years. Due to the narrow width of land available under the conduit it is likely that replace from Highway 99e above the conduit. Thusly the proposed bridge would be an obstruction for any required through access that this project would provide a better solution should be found.
OR99E (McLoughlin Boulevard) 10th Street to tumwata village: Shared-Use Path and Streetscape Enhancements Project Development	Oregon City	1	By routine observation as a nearby resident it is apparent this is a very lightly used bike/ped transportation tunnel there's no reason to expect significant change by adding the long span walkway making the initial c per user mile

ose that will undoubtedly use this at night as well. I think

as town center area and shopping along 82nd.

oyable

najor connector to get to what I think must be Happy Valley. I se in traffic. I support sidewalks, bike and transit on this road. 0 pm every weekday. What should be a 10 min commute to get

unity to have a safe multi use path along this main

section.

rted to walking paths

the wrong side of Highway 99 E to provide benifit to the sed development of the Paper Mill site. There is no proposed walks along this area. The bridge would have limited access to e Willamette.), The current Sidewalk area is being used more Id likewise be so used. The northern end of the proposed the Tri-cities sewer plant, This conduit has been in place for cement or providing additional capacity would require access ed future maintenance work on this conduit. To provide the

n corridor and with the adjacent obstacle of the 99E railroad construction cost and ongoing maintenance cost astronomical

Project Name	Applicant	Support Rating	Comment
OR99E (McLoughlin Boulevard) 10th Street to tumwata village: Shared-Use Path and Streetscape Enhancements Project Development	Oregon City	2	Where do you get a cost of \$4m if you haven't even designed this yet? according to your statement. include and new green spaces. It would be nice to see the counties/cities do the work in design first, then ask for m to hit the expense. Vs trying to do the upgrade, change for less money.
OR99E (McLoughlin Boulevard) 10th Street to tumwata village: Shared-Use Path and Streetscape Enhancements Project Development	Oregon City	2	Its already a busy traffic area for vehicles. With ample safe walking area on main.
OR99E (McLoughlin Boulevard) 10th Street to tumwata village: Shared-Use Path and Streetscape Enhancements Project Development	Oregon City	2	Oregon City 99E Enhancements and Trails is an interesting concept but it has not addressed the issues of a Oregon City has no riverside forest on the Willamette and this is the only heavily vegetated area that has er American Bald Eagles and Osprey nests and numerous (8) Great Horned Owl nests over its 2000 ft length a environment but this project could impact the only riparian forest on the Willamette River. A biological opin forest, a trail impact survey in order to determine if the project destroys or severely alters this riparian forest require the removal of many native trees and shrubs. All have grown up on a basalt ledge and are significa areas for the entire forest would be a major mistake because of the carbon sequestration that is now there species of fishery that migrate along the edges which the forest provides shade for. US Fish and Wildlife, N forest was threatened with total removal. They weighed in because that project "RIverview Terrace Deck ar that those federal agencies required. Adjustments were made in that project and some habitat values were
OR99E (McLoughlin Boulevard) 10th Street to tumwata village: Shared-Use Path and Streetscape Enhancements Project Development	Oregon City	2	The overall project description of the Oregon City 99E improvements suggest an overall project cost under indicated that the cost was not fully known but the first phase would be under 5 million. There should be so be some clarity. What happened here?
OR99E (McLoughlin Boulevard) 10th Street to tumwata village: Shared-Use Path and Streetscape Enhancements Project Development	Oregon City	3	Better flow and safer access.
OR99E (McLoughlin Boulevard) 10th Street to tumwata village: Shared-Use Path and Streetscape Enhancements Project Development	Oregon City	3	Safer access for bikes/peds to be able to access businesses in Oregon City and further on to Canby
OR99E (McLoughlin Boulevard) 10th Street to tumwata village: Shared-Use Path and Streetscape Enhancements Project Development	Oregon City	4	This would be a great addition to Oregon City because riding down Main Street is a bit dicey, especially on a everyone has an Ebike.
OR99E (McLoughlin Boulevard) 10th Street to tumwata village: Shared-Use Path and Streetscape Enhancements Project Development	Oregon City	4	Make sure the bike/ped path has good connections down to the water, and across 99E.

de widened sidewalks, curb extensions, improved crossings, r money. It seems when you put a \$4m price tag, you will strive

of a loss of a riverside forest or serious impacts to that forest. emerged over the last 100 years. The forest is inhabited by area. Other elements of this project don't impact the pinion must be undertaken to identify the creatures in the rest. Corridor work to clear for trail and elevated structures will cant size making the forest functional. Replacing disturbed re, the shade factor of the salmonids and the ESA listed NOAA and others played a role in 2011 when an adjoining and Park" had to maintain nesting, cover and other features ere recreated but not without long-term recovery time.

er 5 million dollars. Everyone who participated in the planning some clarifications of the total project amount. There should

a traditional bike. Ebikes work well on Main St, but not

Project Name	Applicant	Support Rating	Comment
OR99E (McLoughlin Boulevard) 10th Street to tumwata village: Shared-Use Path and Streetscape Enhancements Project Development	Oregon City	4	Fix the roads as the city won't as it's a county road.
OR99E (McLoughlin Boulevard) 10th Street to tumwata village: Shared-Use Path and Streetscape Enhancements Project Development	Oregon City	4	This is a VERY GOOD project as it has the potential to become a scenic river section of an interconnected t enhances the area relative to the extensive work being done where the old mills were for culturual, natural on land. The potential for seeing the Falls from along the river also provide a wonderful scenic experience! such an enhancement of McLoughlin Blvd!
OR99E (McLoughlin Boulevard) 10th Street to tumwata village: Shared-Use Path and Streetscape Enhancements Project Development	Oregon City	4	I work in Oregon City and this area needs updating.
OR99E (McLoughlin Boulevard) 10th Street to tumwata village: Shared-Use Path and Streetscape Enhancements Project Development	Oregon City	4	I would love to see this project coordinated with the Tumwata Village redevelopment as a gateway and con way that often still feels hidden in Oregon City.
OR99E (McLoughlin Boulevard) 10th Street to tumwata village: Shared-Use Path and Streetscape Enhancements Project Development	Oregon City	5	This area is such a beautiful part of Oregon City yet feels really unsafe outside of a vehicle. I'm really excite but have deep ties to ClackCo).
OR99E (McLoughlin Boulevard) 10th Street to tumwata village: Shared-Use Path and Streetscape Enhancements Project Development	Oregon City	5	The idea of continuing the streetscaping makes sense. It would be nice to connect to Tunwata Village with
OR99E (McLoughlin Boulevard) 10th Street to tumwata village: Shared-Use Path and Streetscape Enhancements Project Development	Oregon City	5	Yes! People on foot or on bikes should have safe access to this waterfront area.
OR99E (McLoughlin Boulevard) 10th Street to tumwata village: Shared-Use Path and Streetscape Enhancements Project Development	Oregon City	5	This will drastically improve Oregon City. I have lived here for years and it needs this.
OR99E (McLoughlin Boulevard) 10th Street to tumwata village: Shared-Use Path and Streetscape Enhancements Project Development	Oregon City	5	Love the idea of walking lanes, but please DO NOT limit or reduce the lanes of traffic to do so. Especially fo traffic beside them. Main street can't take more traffic either, so don't consider pushing any traffic that way only for an occasional respite, social outing etcwhich is greatbut we need to be able to get to WORK EV

d trail system with the Promende trail, and especially also ral and recreational values associated with water and walking ce! There's a lot that could be experienced and connected with

ommunity connection to the site--and reflecting that history in a

cited about the potential for it to be improved. (I live in MultCo

th separation from motor vehicles.

/ for bike lanes. I see bike lanes all over. Used and cars sitting in way. Most people in Clackamas County DRIVE, the walking is EVERYDAY...

Project Name	Applicant	Support Rating	Comment
OR99E (McLoughlin Boulevard) 10th Street to tumwata village: Shared-Use Path and Streetscape Enhancements Project Development	Oregon City	5	This project is absolutely needed. Walking along 99e through that section currently is a frightening and not make that corridor a safer and friendlier experience, it will also make Oregon City a river destination. Orego especially with Willamette Falls. It is literally unlike anything else in the metro area. I believe this project wi because of its uniqueness. We have all seen how popular Vancouver, WA's waterfront path is. To be able to falls, will draw visitors to the metro area. Also with the proposed location being so close to West Linn, resic use the path everyday. It is a win for everyone in the metro area and ultimately a boost to local economies v
OR99E (McLoughlin Boulevard) 10th Street to tumwata village: Shared-Use Path and Streetscape Enhancements Project Development	Oregon City	5	Oregon City is right on the water. Though walking along McLoughlin is more like walking along a busy street make it feel less like walking next to a busy street or make it feel more like walking next to a river are welcon
OR99E (McLoughlin Boulevard) 10th Street to tumwata village: Shared-Use Path and Streetscape Enhancements Project Development	Oregon City	5	Please update this dangerous interchange
OR99E (McLoughlin Boulevard) 10th Street to tumwata village: Shared-Use Path and Streetscape Enhancements Project Development	Oregon City	5	In the past 5 years this area has been significantly run down by transient and drug traffic! It would be wonde and that's where a lot of this activity takes place. Oregon City is becoming like many other larger Cities whe shame.
OR99E (McLoughlin Boulevard) 10th Street to tumwata village: Shared-Use Path and Streetscape Enhancements Project Development	Oregon City	5	Improved non-motorized access to the riverfront, along with the enhancements to the Willamette Falls area
OR99E (McLoughlin Boulevard) 10th Street to tumwata village: Shared-Use Path and Streetscape Enhancements Project Development	Oregon City	5	We should invest as much as possible in Oregon City to support the shared history of Oregon - between Ind possible to the first Western settlers, there is much to learn in Oregon City and improvements will encourag
OR99E (McLoughlin Boulevard) 10th Street to tumwata village: Shared-Use Path and Streetscape Enhancements Project Development	Oregon City	5	A creative solution successfully addressing significant challenges at a critical location in need of both local safety along a route with an effective solution solving the unsurmountable. The funding that the project is so challenging administrative paths that will require the investment to ensure the project is refined, possible, a project appears to have the potential to economically improve the waterfront and city and could be a great of fitting integration for local tribes: I.e. Improved fishing access, tourism. All while clearly finding a low impact historic arch. Creative solutions need additional consensus and this funding may help align the right expert Let's see Oregon City lead the state with innovative bike and ped solutions when constrained by deficient a Trail BC for a comparable solution (Columbia Skywalk, \$15M total construction cost) that eliminated risk of outcomes and was successful for that City and its region that supported the investment. Very exciting projee move forward to better quantify it with the right experts capable of assessing it and checking the boxes for a

ot safe experience. Putting in a pedestrian bridge will not only gon City has such a beautiful section of the Willamette, will have a positive influence in the greater Portland area to have a desirable path along the Willamette with views of the sidents of both Oregon City and West Linn will be able to easily with the visitors it will bring in.

et than walking next to a river. Any improvements that would omed heartily!

derful to see it refurbished. The foliage is extremely overgrown nere we don't feel safe walking our streets. It's just a sad, sad

rea seems to make sense

ndigenous People, who should be getting land back whenever rage local tourism.

cal and regional bicycle and pedestrian access. Also improving seeking seems high for this phase, however, there may be e, and risk is significantly better understood and mitigated. The at draw for the community in addition to provide respectful and act route on the existing ground without disturbing it or the erts to better comprehend and communicate the solution. t adjacent ODOT infrastructure constraining progress. Look to of construction work in the river and improved project pject and great potential value for the region and hope it can r all stakeholders.

Project Name	Applicant	Support Rating	Comment
OR99E (McLoughlin Boulevard) 10th Street to tumwata village: Shared-Use Path and Streetscape Enhancements Project Development	Oregon City	5	I would be so excited if this project moved forward. I just think the historical significance Oregon City and t also for visitors outside the region, but when you get to the area it is nearly impossible to access the river a only benefit local Oregon city residents looking for bicycle and running routes, but also bring more tourism indigenous) but also incredible natural beauty. Industry and cars have cut the people off from this. I think it
OR99E (McLoughlin Boulevard) 10th Street to tumwata village: Shared-Use Path and Streetscape Enhancements Project Development	Oregon City	5	This would be a great project and support downtown.
NE Halsey Street Complete Street: 192nd Avenue - 201st Avenue	Gresham	1	I ride this route occasionally and would welcome safety improvements.
NE Halsey Street Complete Street: 192nd Avenue - 201st Avenue	Gresham	1	Biking down high traffic streets like Halsey is a ridiculous waste of funds. Pedistrain safety is great. Encour unused bike lanes that reduce car traffic lanes, create car congestion, and otherwise create places for gra so tired of seeing so much money spent on bike lanes that are not used. Spend some time in these commu money maintaining bike paths than they will ever be used by bikers.
NE Halsey Street Complete Street: 192nd Avenue - 201st Avenue	Gresham	2	This is a massive amount of money for a small amount of impact. There is not good connectivity in this area
NE Halsey Street Complete Street: 192nd Avenue -	Gresham	3	Why sidewalks so far out from town, when there are lots of places with no sidewalks closer in? I live at 60t others do not. Can we fix the sidewalk situation closer to town first please?
NE Halsey Street Complete Street: 192nd Avenue - 201st Avenue	Gresham	4	YES - desperately needed!
NE Halsey Street Complete Street: 192nd Avenue - 201st Avenue	Gresham	5	This road desperately needs protection for bikes and pedestrians. Please fund this project.
NE Halsey Street Complete Street: 192nd Avenue - 201st Avenue	Gresham	5	This is a great project as this part of Halsey has needed improvements for quite a while. The proposed solu
NE Halsey Street Complete Street: 192nd Avenue - 201st Avenue	Gresham	5	This project would be really great, especially with how close it is to the schools. I've only ever driven on this consider trying to walk/bike.
NE Halsey Street Complete Street: 192nd Avenue - 201st Avenue	Gresham	5	hopefully you have plans to re-pave the entirety of Halsey including the SE portion. driving is dangerous on
NW Division Street Complete Street: Gresham-Fairview Trail - Birdsdale Avenue	Gresham	2	I ride the Fairview-Gresham trail occasionally. The utility of this improvement is not clear to me.
NW Division Street Complete Street: Gresham-Fairview Trail - Birdsdale Avenue	Gresham	2	Fully in support of sidewalks, completely against adding bike lanes. Division is a heavily travelled road and highly congested area.
NW Division Street Complete Street: Gresham-Fairview Trail - Birdsdale Avenue	Gresham	4	People walk here all the time, but the sidewalk just stops, and it's uneven and muddy and some of the land
I rail - Birdsdale Avenue	Gresham	4	This seems like an easy win. Let's help pedestrians and cyclists make their way down NW Division Street o
NW Division Street Complete Street: Gresham-Fairview Trail - Birdsdale Avenue	Gresham	5	Great
NW Division Street Complete Street: Gresham-Fairview	Gresham	5	This is a great project that focuses on pedestrians. We need more projects like this one to repair the atroci

the falls are such a draw as a local resident in Portland but r and even see the falls. I think having this access would not m to the region that is so rich with history, (early settlers and it would be so amazing to bring it back to the public.

uraging bikes on this street, not so much. Do not create more ravel, trash, vegetation, and other debris to accumulate. I am nunities to see how people get around. Metro will spend more

rea so what is the point of all this work?

Oth & Halsey area, and some streets have sidewalks, and

olution is a great fit for what is needed here.

nis part of the road, but it currently feels way too sketch to even

on that side of town especially with a much older car

nd cyclists should be discouraged from traveling down this

ndscaping pushes walkers right next to the road.

t off the Fairview Trail. Very cool.

cious, dangerous conditions of sidewalks all over Portland.

Project Name	Applicant	Support Rating	Comment
NW Division Street Complete Street: Gresham-Fairview	Gresham	5	Makes life safer for those outside of a car, makes our planet healthier, makes our communities more econ
Trail - Birdsdale Avenue	oresnam	Ŭ	
NE 223rd Ave: NE Glisan to NE Marine Dr Safety	Portland Bureau of	3	Don't waste money on ITS. Produce either a parallel trail or a cycle track!
Corridor Planning	Transportation	Ŭ	
NE 223rd Ave: NE Glisan to NE Marine Dr Safety	Portland Bureau of	3	This whole area is unfriendly to pedestrians and bikers. I'd love to be able to access businesses and parks
Corridor Planning	Transportation	Ŭ	car.
NE 223rd Ave: NE Glisan to NE Marine Dr Safety	Portland Bureau of	3	I bicycled this route once, and found it to be horrible. It will still be undesirable due to the hill.
Corridor Planning	Transportation	Ŭ	
NE 223rd Ave: NE Glisan to NE Marine Dr Safety	Portland Bureau of	5	This will help reduce any pedestrian and car encounters along this route.
Corridor Planning	Transportation		This with help reduce any pedestrian and car encounters along this route.
NE 223rd Ave: NE Glisan to NE Marine Dr Safety	Portland Bureau of	5	Important bike/ped connexion to Blue Lake Park and Marine Drive path. It's pretty bad right now.
Corridor Planning	Transportation		important bike/ped connexion to blac Lake Fark and Planne Drive path. It's pretty bad right now.
NE 223rd Ave: NE Glisan to NE Marine Dr Safety Corridor Planning	Portland Bureau of Transportation	5	223rd desperately needs safety improvements with lack of side walks or adequate bike lanes in many area chinook landing boat launch as well as the marine drive bike path The railway crossing between sandy blue both low and narrow clearance and does not provide any safe pedestrian or bicycle throughway to access to both fairview, woodvillage and other neighboring communities.
NE 223rd Ave: NE Glisan to NE Marine Dr Safety	Portland Bureau of	_	
Corridor Planning	Transportation	5	Pedestrian/bike access is necessary in both N & S directions, especially under the railroad bridge near Tow
NE 223rd Ave: NE Glisan to NE Marine Dr Safety	Portland Bureau of	_	It is really tight under the railway tracks, and there are no sidewalks
Corridor Planning	Transportation	5	
NE 223rd Ave: NE Glisan to NE Marine Dr Safety	Portland Bureau of	F	Under the railroad bridge is very dangerous for bicyclists and pedestrians, and somehow this needs to be a
Corridor Planning	Transportation	5	road safer for everyone.
NE 223rd Ave: NE Glisan to NE Marine Dr Safety	Portland Bureau of	F	what a pleasure it would be to cycle to that park.
Corridor Planning	Transportation	5	
NE 223rd Ave: NE Glisan to NE Marine Dr Safety	Portland Bureau of	F	Deeple are beying to well in the read Diagon fund this project
Corridor Planning	Transportation	5	People are having to walk in the road! Please fund this project.
NE 223rd Ave: NE Glisan to NE Marine Dr Safety	Portland Bureau of	1	Used a group bills ride on this section monthly and itle the secret struct of aux day. Wider bills lange (shoul
Corridor Planning	Transportation	1	I lead a group bike ride on this section monthly and it's the scariest part of our day. Wider bike lanes/shoul
NE Glisan St: 82nd Avenue Multimodal Safety and	Portland Bureau of	1	We need trees and shrubs that were previously planned and less ugly heat absorbing concrete blocks. that
Access	Transportation	1	get thru one lane all blocked with cars?
NE Glisan St: 82nd Avenue Multimodal Safety and	Portland Bureau of	1	NE Glilsan St. is 30 mph. Do NOT put bicycle lanes on NE Glisan St. This portion of NE Glisan St. is used by
Access	Transportation	1	NE 87th Ave. to NE 90th Ave. Yes, add traffic signals & pedestrian crossings.
NE Glisan St: 82nd Avenue Multimodal Safety and	Portland Bureau of	1	This is studid. The kill on Olisen at 07th is too steap, nearly grants with spingte kills on it
Access	Transportation	1	This is stupid. The hill on Glisan at 87th is too steep, people aren't going to bike on it.
NE Glisan St: 82nd Avenue Multimodal Safety and	Portland Bureau of	1	I ride this general area quite often, but avoid Glisan Street because of safety concerns. Making this a safe l
Access	Transportation	1	use it.
NE Glisan St: 82nd Avenue Multimodal Safety and	Portland Bureau of	1	This will increase traffic exponentially. I live near this intersection and your proposal is an absolute nightm
Access	Transportation	1	traffic moving!
NE Glisan St: 82nd Avenue Multimodal Safety and	Portland Bureau of	1	The street is too narrow for bike lanes.
Access	Transportation	1	

onomically resilient. Easy approval of a project

ks and move around without thinking my kids or I will be hit by a

reas. This road is primary access to both blue lake park and blvd and marine drive has been hit by truckers many times for ss the park, boat launch, or bike path for the many people in

ownsend Way.

e addressed. I'm very supportive of this project and making this

oulders, bike signage would help.

hat take out one of the travel lanes. How do emergency vehicles

by freight semi- trucks to travel to I-205. It is a steep hill from

fe bicycling route across I-205 is definitely worthwhile. I would

tmare. Having four lanes at Glisan and 82nd is vital to keeping

Project Name	Applicant	Support Rating	Comment
NE Glisan St: 82nd Avenue Multimodal Safety and Access	Portland Bureau of Transportation	1	This area does not need reduced traffic lanes for what be underutilized bike lanes. Bikes should not be enc amount of funds that will be spent building and then maintaining bikes lanes will never equal the amount of waste of money for bike lanes. I say that confidently in spite of all aspirations to build up this area. Please o lanes. Use this money for other purposes.
NE Glisan St: 82nd Avenue Multimodal Safety and Access	Portland Bureau of Transportation	1	Please allocate funds to fixing potholes.
NE Glisan St: 82nd Avenue Multimodal Safety and Access	Portland Bureau of Transportation	1	This is a waste of money and useless. No one uses the existing bike infrastructure on Halsey, so continuing makes no sense. I live on 80th and Holladay and have watched traffic patterns deteriorate (worse driving o no discernable increase in biking. The city does not appear to measure or care that 'improvements' are use they assess success has received nothing of use "yeah, we don't care no one uses the infrastructure, we have taxpayer dollars on further useless projects to meet PBOT's TSP is feckless and inept.
NE Glisan St: 82nd Avenue Multimodal Safety and Access	Portland Bureau of Transportation	2	This area is already so jam paced with congestion, adding bikes into the mix would only cause more delays crossing, and implementing a diverging diamond interchange or some other solution to reduce congestion the gateway transit center would be a much better solution than adding bike lanes to a car centric freeway
NE Glisan St: 82nd Avenue Multimodal Safety and Access	Portland Bureau of Transportation	2	This could provide much needed improvements to this area.
NE Glisan St: 82nd Avenue Multimodal Safety and Access	Portland Bureau of Transportation	2	My concern in this corridor is that parking is permitted in the outer lane during certain hours, but the hill cre seeing a parked vehicle (or bicyclist) after it is too late to stop safely. I don't know if the 1-5 ranking is 1 or 5 being highest.
NE Glisan St: 82nd Avenue Multimodal Safety and Access	Portland Bureau of Transportation	2	The hill on this stretch of Glisan is very steep and undesirable for bicycle riders and there are nearby altern Stark and Washington couplet which has almost no gradient Even Burnside, though it does have a hill, it is
NE Glisan St: 82nd Avenue Multimodal Safety and Access	Portland Bureau of Transportation	2	Good project yet expensive and should be deprioritized in light of more pressing needs.
NE Glisan St: 82nd Avenue Multimodal Safety and Access	Portland Bureau of Transportation	3	The sidewalks are pretty spacious here, but lanes are tight.
NE Glisan St: 82nd Avenue Multimodal Safety and Access	Portland Bureau of Transportation	3	Yet again, the City of Portland is proposing a scattershot approach to bicycle network delivery, rather than a will still leave a gap on Glisan's bicycle lanes from roughly NE 47th to NE 79th, for no good reason. PBOT, g that will deliver a complete link in the network, not another half-measure that leaves bicyclists stranded in
NE Glisan St: 82nd Avenue Multimodal Safety and Access	Portland Bureau of Transportation	4	This is a dangerous stretch of Glisan, with cars parked at odd hours blocking a lane of traffic. Taking Glisan speeding. Please also consider adding safe pedestrian crossings.
NE Glisan St: 82nd Avenue Multimodal Safety and Access	Portland Bureau of Transportation	4	This is an important line into the neighborhood and therefore a major artery that needs to be crossed multi community center and park on one side, and the elementary school on the other. With the increase in families and neighborhood ammenities, making this a safe corridor for crossing and cy
NE Glisan St: 82nd Avenue Multimodal Safety and Access	Portland Bureau of Transportation	4	This whole section of road could use some serious reorganization walking around isn't that pleasant, cro sufficiently car-tangled that I've never once in 20 years felt like trying to walk over to the 99th Ave side.

ncouraged to travel through highly congested areas. The of bikes that travel in this area. This project will be a complete do not remove vehicle traffic lanes for hardly utilized bike

ing to waste money on additionally pointless "investments" g on side streets due to higher congestion on main streets) with sed - every effort in the past to reach out to understand how have a long term plan and that's what matters!". Wasting

ys and conflicts. Consider giving bikes their own dedicaded n. Adding a bike/ped solution connecting Hassalo, 92nd and y interchange.

creates a blind horizon so driving in that lane has the risk of

rnatives that are more suitable. The best option is using the is less steep and preferable to the one on Glisan.

n a network-based approach. After this project is complete, it go back to the drawing board, and come back with a project in the middle of dangerous car-focused kill zones.

an down to two lanes from 82nd to 102 would help reduce

tiple times a day for students and families. We have the

cycling is a must.

rossing Glisan is hard, and the freeway interchange is

Project Name	Applicant	Support Rating	Comment
NE Glisan St: 82nd Avenue Multimodal Safety and Access	Portland Bureau of Transportation	4	This is great for the people that live and work in that area, but does little to show improvement for all Portla sidewalks. The sidewalks all over downtown and NW and all over Multnomah County are in seriously bad s in Portland. I am disabled and I have to get into the street at some places; like near the 82nd St MAX station my life getting into the street with traffic so that I can get to my destination (Portland Animal Welfare). In not the sidewalks which are 100% impassable in many places in Portland including Downtown, NW, N, and I a scooters, walkers, and other devices find it impossible to navigate the sidewalks. Thank goodness for bike
NE Glisan St: 82nd Avenue Multimodal Safety and Access	Portland Bureau of Transportation	4	A pedestrian crossing on 84th avenue is too close to 82nd. Drivers swing around at that light fast and rev up stop safely for pedestrians. 86th or further East would allow cars more time and allow pedestrians to cross observed and driven these patterns.
NE Glisan St: 82nd Avenue Multimodal Safety and Access	Portland Bureau of Transportation	5	This is a busy street in an area that could really use safer crossings (and more of them). The 82nd project h formal groups and engaged community organizations and I think a lot of folks have been able to weigh in so
NE Glisan St: 82nd Avenue Multimodal Safety and Access	Portland Bureau of Transportation	5	I travel through this area multiple times per month, and it's one of the most dangerous areas in Portland fo and I urge you to fund it. Thanks.
NE Glisan St: 82nd Avenue Multimodal Safety and Access	Portland Bureau of Transportation	5	Strongly support! We need more safe bike crossings of I205.
NE Glisan St: 82nd Avenue Multimodal Safety and Access	Portland Bureau of Transportation	5	Speeding in this area is extreme, and additional measures may be necessary to reduce fatalities, such as a
NE Glisan St: 82nd Avenue Multimodal Safety and Access	Portland Bureau of Transportation	5	1. The downhill, westbound corridor between 92nd and 82nd is extremely dangerous for pedestrians and n speed, with no impediments, traffic calming, or safety enforcement to deter them. It's a dangerous situation stretch, as well as for all users of the road, including motorists. I fully support drastic safety improvements 2. I regularly commute by bicycle along the I-205 multiuse path. I always dread the Glisan crossing. This Gl crossing Glisan here requires passing through TWO right turn ways, where motorists may be inclined to tur looking for cyclists and pedestrians. This situation is even worse in the dark. I don't understand why the bik built. I strongly support safety improvements at this junction.
NE Glisan St: 82nd Avenue Multimodal Safety and Access	Portland Bureau of Transportation	5	This project would greatly increase the safety of this important corridor for active transport, while still allov invest in a high-crash corridor in historically underserved east Portland.
NE Glisan St: 82nd Avenue Multimodal Safety and Access	Portland Bureau of Transportation	5	I bicycle in this area to and from home
NE Glisan St: 82nd Avenue Multimodal Safety and Access	Portland Bureau of Transportation	5	I fully support the addition of bike lanes and goal of reducing speeding cars along Glisan. However, I would infrastructure separating them from cars is not enough. With the history of cars speeding in this area, addi not safe infrastructure. It is not enough. Roundabouts, chicanes, raised medians, etc should be considere the east side of portland, bike infrastructure east of 82nd is consistently an afterthought. Unprotected bike This poor design only leads to tension between cyclists and cars. Cars see bike lanes as unused space, an are willing to risk their safety to do so. One alternative could be 2 way bike lanes on one side of the street w

landers. I am not sure that this is more important than repairing shape. Sidewalks are broken and missing chunks everywhere on going away from downtown on the right side of street, I risk none of these applications does anyone request funds to repair am sure everywhere in Portland. People using wheelchairs, e lanes!

up for a hill after waiting and they won't have enough time to ss safely. I have lived in the area for 15 years and have

has been through very extensive community engagement with so these are well considered changes.

for pedestrians and bicycles. This project is urgently important,

an additional traffic signal or speed bumps.

motorists alike. Motorists come barreling down the hill at high tion for the schools and Portland Parks facilities along this ts here.

Glisan/I-205 interchange is very broad and very busy, and urn right on red without stopping unless they are actively vike path was not tunneled under Glisan when the Max line was

owing adequate service for auto users. It is an opportunity to

Id like to highlight that bike lanes without hardened ding a couple of feet of air between speeding cars and bikes is red as part of this improvement. As a bike commuter living on ike lanes along a busy road are not adequate infrastructure. and someone choosing to bike has to make the decision if they with 10' of green space separating them from the traffic.

Project Name	Applicant	Support Rating	Comment
NE Glisan St: 82nd Avenue Multimodal Safety and Access	Portland Bureau of Transportation	5	I live in NE Portland. This project is SO needed. NE Glisan is a dangerous street for pedestrians, drivers, and absolutely worst part. I still use this stretch of Glisan for errands. A road diet benefits drivers by slowing dov seeing this project completed.
NE Glisan St: 82nd Avenue Multimodal Safety and Access	Portland Bureau of Transportation	5	Glisan in this part of town is a highway. Drivers drive recklessly and dangerously through the area trying to r would have if they drove slowly. This street severs communities to the north (who are boxed in on 4 sides b the south. And it serves as a barrier between Multnomah University and Montavilla Park, both great commu no need for this street to be this wide. I fully support a road diet on this section of Glisan to support safe driv
NE Glisan St: 82nd Avenue Multimodal Safety and Access	Portland Bureau of Transportation	5	The crossing at NE 84th and Glisan will greatly enhance connectivity between my neighborhood to the sout week, and it feels dangerous. To mitigate other dangerous behavior I would suggest prohibiting left turns o
NE Glisan St: 82nd Avenue Multimodal Safety and Access	Portland Bureau of Transportation	5	NE Glisan is a critical connection between the Hazelwood and Montavilla neighborhoods that I-205 divides built like a state highway, it feels dangerous to use and to cross, often restricting my and my family's mover South. As a cyclist, the alternative east/west routes over I-205 are inadequate. NE Halsey's configuration a uncomfortable, stressful, and dangerous, and E Burnside is simply too far out of the way when trying to get as a shopping trip to Fred Meyer or Winco or an appointment at Vibra Specialty Hospital. In the absence of understand has been indefinitely delayed by PBOT due to budget issues, a reconfiguration of Glisan is severe west access for pedestrians, cyclists, and other active commuters. Additionally, the north-south connection dangerous. The five travel lanes and lack of clear crosswalk marking introduces significant risk of collision am on a shopping trip to the US Foods at 82nd & Stark. Chef'Store Finally, as a motorist I find the current or allowed parking in front of Multnomah often necessitates otherwise unnecessary lane changes, increasing lane configuration encourages frequent and significant speeding. Eliminating the parking and reducing the increase the safety of the corridor.
NE Glisan St: 82nd Avenue Multimodal Safety and Access	Portland Bureau of Transportation	5	This is an excellent project that I strongly support for funding. There are too many travel lanes for the amoun issues. There are no good bicycle connections in this area crossing I-205, and the pedestrian environment
NE Glisan St: 82nd Avenue Multimodal Safety and Access	Portland Bureau of Transportation	5	As someone who has lived near Glisan for 20 years, I can't say how many times I've witnessed speeding, re damage to both people and property. The two lanes of traffic in either direction are an open invitation for dr Noise pollution from revving engines is a problem. It's also frightening to bike on this street, fearing these ra taken out from crashes; so many parked cars have been demolished, both those in driveways and those wh four lanes of traffic are almost never all utilized. A diet is desperately needed. I feel that the outer lanes of Glisan between 82nd and 84th should be rose lanes for buses and vehicles tur traffic in either direction, with a turn lane, and then the outer lanes being dedicated to bikes (and parking if there are often people crossing the street there to get to and from the park. Please make this happen!

nd bike riders. It was part of my regular commute for years - the own traffic and making it safer for all of us. I look forward to

make green lights and get onto 205 seconds sooner than they by dangerous car-centric streets and highways) from those on nunity amenities, and the neighborhoods to the south. There is driving and safe transporation in Portland.

uth, and the park. My family crosses there several times a onto Glisan from NB 83rd.

es, yet it has no bicycle facilities whatsoever. As a city street ement through our community from our home in Madison at and between the intersections of 92nd and 100th Aves is et to the area of northern Hazelwood and Maywood Park, such of a reconfiguration of the NE Halsey overpass, which I verely needed in order to provide safe and convenient easttions across Glisan east of 82nd Ave are inadequate and on for people crossing from Montavilla Park, which I do when I configuration of Glisan to be unsafe. The intermittently ng potential points of conflict and risk of collision, and the fivene right-of-way to three general travel lanes will significantly

unt of traffic, leading to so much speeding issues and safety nt is very difficult. Please fund this project!

reckless driving, and crashes on this stretch of road, causing drivers to race each other down the stroad in either direction. racers will hit me. So many trees and front yards have been which are allowed to park on the street in off peak times. These

urning right. Then from 84th east it should be then one lane of g if there is room). A crosswalk at 84th makes sense as well, as

Project Name	Applicant	Support Rating	Comment
NE Glisan St: 82nd Avenue Multimodal Safety and Access	Portland Bureau of Transportation	5	Drivers exiting the freeway do not have a stop light or sign between 205 and 82nd, a distance of approximate both a safe crossing and cut down on speeders coming off the highway going 45 mph as they reach the down large planned Volunteer for America complex.
NE Glisan St: 82nd Avenue Multimodal Safety and Access	Portland Bureau of Transportation	5	82nd at Gilsen is a Dangerous Intersection, Can we add a Additional 2nd Left Turn Lanes and a Right Turn L Heads with Yellow Reflective Borders.
NE Glisan St: 82nd Avenue Multimodal Safety and Access	Portland Bureau of Transportation	5	This area has enormous potential to thrive and grow if Metro can ensure safety for pedestrians and cyclists
NE Glisan St: 82nd Avenue Multimodal Safety and Access	Portland Bureau of Transportation	5	would fill a critical gap!
NE Glisan St: 82nd Avenue Multimodal Safety and Access	Portland Bureau of Transportation	5	There are too many avoidable accidents around here. They won't stop on their own. As this area grows ther pedestrians safe.
NE Glisan St: 82nd Avenue Multimodal Safety and Access	Portland Bureau of Transportation	5	I have clients and co-workers with visual impairments that live/work along this stretch of Glisan. Prioritzing and idependently travel along this stretch of Glisan.
NE Glisan St: 82nd Avenue Multimodal Safety and Access	Portland Bureau of Transportation	5	Crossing 82nd is the bane of my existance. This would make errands more manageable, and I'd probably s of it.
NE Glisan St: 82nd Avenue Multimodal Safety and Access	Portland Bureau of Transportation	5	Crossing 82nd and 205 is currently pretty awful. This would make a huge difference in my day-to-day needs area is hostile or inaccessible to those outside of cars.
NE Glisan St: 82nd Avenue Multimodal Safety and Access	Portland Bureau of Transportation	5	I hope this project includes the off and on ramps at Glisan and 205. I've had several near misses with pede due to confusing signage, i.e. which lane goes to 84, 205, turn left on Glisan or right in Glisan. Please fix thi
NE Glisan St: 82nd Avenue Multimodal Safety and Access	Portland Bureau of Transportation	5	There are relatively few connexions to the I-205 path (and crossing the freeway) that it makes complete ser
NE Glisan St: 82nd Avenue Multimodal Safety and Access	Portland Bureau of Transportation	5	This is a good project because highways act as city tourniquets and we need to make it as easy as possible attention to the neglected east side and 82nd ave areas.
NE Glisan St: 82nd Avenue Multimodal Safety and Access	Portland Bureau of Transportation	5	this is such a well traveled and conjested area. I highly support this project.
NE Glisan St: 82nd Avenue Multimodal Safety and Access	Portland Bureau of Transportation	5	This is a critical project for enhancing safety for all road users along a dangerous corridor.
NE Glisan St: 82nd Avenue Multimodal Safety and Access	Portland Bureau of Transportation	5	This project would directly effect a large number of people, including thousands of schoolchildren attendir center. Quite a few take the bus or drive themselves, and they are often out in traffic around 82nd. Anything
NE Glisan St: 82nd Avenue Multimodal Safety and Access	Portland Bureau of Transportation	5	The safety of this street really needs to be prioritized, and if it's chosen for funding, I hope Metro will redired hazard (the north side spots that allow parking any time except for specified traffic hours).
NE Glisan St: 82nd Avenue Multimodal Safety and Access	Portland Bureau of Transportation	5	This area of town is in solid need of new development. This investment aligns with the building a better 82n more vibrant part of the city.
NE Glisan St: 82nd Avenue Multimodal Safety and Access	Portland Bureau of Transportation	5	This is a sorely needed project. Whenever I drive through here, others are driving way too fast and it's difficu definitely don't need so many car lanes.
NE Glisan St: 82nd Avenue Multimodal Safety and Access	Portland Bureau of Transportation	5	This project would be a HUGE benefit to the neighbourhoods on both sides of 205. The current biking/walki
NE Glisan St: 82nd Avenue Multimodal Safety and Access	Portland Bureau of Transportation	5	This project supports the Better 82nd project, Vision Zero, greenhouse gass emission reduction, improved
NE Glisan St: 82nd Avenue Multimodal Safety and Access	Portland Bureau of Transportation	5	I lived on NE Hassalo & 84th for 7 years, and tis was one of the most dangerous intersections for bikes or po improvements in place.

ately three quarters of a mile. A stoplight at 90th would provide ownhill slope. There is also a school at this intersection and a

Lane. Traffic Signals to be replaced to New McCain Standard

ts.

ere needs to be infrastructure to go with it in order to keep

ng this portion of Glisan would impactful to their ability to safely

spend more time at the montavilla community center because

eds of getting around Portland. Currently, this vital commercial

destrians, as well as vehicles making last minute lane changes his!

sense to improve this one.

le to navigate over and around them. Additionally, this provides

ling schools like Roadway and McDaniel and the community ing that makes them safer is high priority.

rect the current parking spaces on Glisan as they are currently a

2nd project, and will continue to help east Portland become a

cult to keep an eye out for any other types of road users. We

lking connections are very lacking

d transit, and facilitating biking. All great things.

pedestrians on the eastside. I would love to see these

Project Name	Applicant	Support Rating	Comment
NE Glisan St: 82nd Avenue Multimodal Safety and Access	Portland Bureau of Transportation	5	This would improve the safety and usability for cyclists traveling both locally and commuting longer distance
NE Glisan St: 82nd Avenue Multimodal Safety and Access	Portland Bureau of Transportation	5	 I'm 100% in support of this project. This is currently a dangerous stretch of road for drivers, cyclists, and peeployed. Converting the outer lanes of this section of road to bike lanes would make vehicle travel more of cyclists, and should calm traffic some to help reduce speeding. Furthermore, this western portion of this struniversity. Additionally, traveling west through the 82nd & Glisan intersection is confusing and inefficient. The right land driver confusion/frustration (I live at 81st and Glisan and see this all the time). A dedicated right-turn (and teastbound to make traffic flow more intuitively through the intersection, improving driver safety. Thank you
NE Glisan St: 82nd Avenue Multimodal Safety and Access	Portland Bureau of Transportation	5	People driving can super fast on this stretch and often it results in really crazy crashes. Anything to slow do
NE Glisan St: 82nd Avenue Multimodal Safety and Access	Portland Bureau of Transportation	5	I live near Glisan on 94th and see accidents all the time. This is an ultra-busy corridor because it is the only lack of 84 offramps before 42nd) to this whole section of NE Portland. These improvements will keep pede
NE Glisan St: 82nd Avenue Multimodal Safety and Access	Portland Bureau of Transportation	5	The intersection at NE Glisan and 87th should be upgraded to a traffic signal. Alternately, another intersect upgraded to a traffic signal. Drivers who know this section is uncontrolled by signals drive much faster in th behavior. I live in the neighborhood, and have seen the result of high speed crashes by motorcycles and sir
NE Glisan St: 82nd Avenue Multimodal Safety and Access	Portland Bureau of Transportation	5	Crossing GLisan East of 82nd as a pedestrian (especially at night) is very dangerous, traffic cannot see wel get to bus stops.
NE Glisan St: 82nd Avenue Multimodal Safety and Access	Portland Bureau of Transportation	5	This is a key path to help folks access Montavilla CC, Gateway Green, and connect East Portland and Portla dramatically improve safety.
NE Glisan St: 82nd Avenue Multimodal Safety and Access	Portland Bureau of Transportation	5	This will dramatically improve safety for children and families living west of 82nd Avenue and/or south of G
NE Glisan St: 82nd Avenue Multimodal Safety and Access	Portland Bureau of Transportation	5	This project is needed to support pedestrian and bicyclist safety on SE 82nd.
NE Glisan St: 82nd Avenue Multimodal Safety and Access	Portland Bureau of Transportation	5	Great idea that will save lives and also spruce up Montavilla's 'main street.' Happy to see this on the list
NE Glisan St: 82nd Avenue Multimodal Safety and Access	Portland Bureau of Transportation	5	I live near Glisan and 47th. This addition to the Glisan bike lanes would allow me to make safe, convenient
NE Glisan St: 82nd Avenue Multimodal Safety and Access	Portland Bureau of Transportation	5	Separated bike lanes on Glisan will provide a great alternative for crossing 205 on a bike. I currently use the not a very comfortable experience, especially when the lanes disappear for half a block at Burnside & 82nd cross streets, and I'd look forward to a crossing on a street designed with bikes in mind.

nces.

pedestrians, and therefore needs traffic calming measures re consistent with the rest of E Glisan, open up access to stretch divides hundreds of homes from a large park and a

lane quickly ends at 81st, causing a traffic pinch and results in d transit?) lane should be installed both westbound and ou for considering this project!

lown traffic in this area would be awesome.

nly access from the interstates (both 205 and I-84 - due to the destrians, bikers and drivers all much safer. Long overdue!

ction on NE Glisan between 82nd Ave. and 205 could be this segment. Street narrowing alone may not reduce this single autos, as well as the danger faced by pedestrians.

ell and there are not many lgihted/flashing crossing options to

tland (over the unofficial boundaries of 82nd/205), and

Glisan attempting to access Montavilla Park.

It bike trips east of the 205 or onto the 205 bike path.

he unprotected lanes on east Burnside for the crossing, and it's nd. Crossing 82nd on a bike feels dangerous to me on most

Project Name	Applicant	Support Rating	Comment
NE Glisan St: 82nd Avenue Multimodal Safety and Access	Portland Bureau of Transportation	5	This portion of Glisan is in dire need of traffic control. I live at Glisan and 85th and my neighbors and I have occur along this corridor. In the last 6 months alone there have been at lease multiple incidents where mod driving or any combination have crashed through fences, telephone poles, bus stops, pushed cars the leng cars. People exiting the freeway are still driving freeway speeds. There is a day care in the neighborhood the matter of if a child's life could be taken from these reckless drivers, but when. Additionally there is a Universe pedestrian traffic as students park in the neighborhood and attempt to cross 5 lanes of traffic to get to schelic stree lost along this portion of Glisan.
NE Glisan St: 82nd Avenue Multimodal Safety and Access	Portland Bureau of Transportation	5	l'm glad to see Glisan slowly become a proper neighborhood street. This area (most east of 47th) turns into like to see grade separated cycle lanes within this project
NE Glisan St: 82nd Avenue Multimodal Safety and Access	Portland Bureau of Transportation	5	I have lived on Glisan at 85th since 2009 and can't count how many accidents we've witnessed. It's essen early learning school and park. This project is long overdue to address the safety of not only the lives of my Thank you.
NE Glisan St: 82nd Avenue Multimodal Safety and Access	Portland Bureau of Transportation	5	This corridor is so overbuilt at the moment. You have so much right of way to work with. These improvemer beautiful <3
NE Glisan St: 82nd Avenue Multimodal Safety and Access	Portland Bureau of Transportation	5	This would help my commute and needs improvement!
NE Glisan St: 82nd Avenue Multimodal Safety and Access	Portland Bureau of Transportation	5	This should be done. It is needed for basic safety
NE Glisan St: 82nd Avenue Multimodal Safety and Access	Portland Bureau of Transportation	5	Enhanced crossings much needed in this area. I'm interested in a safer travel experience on Glisan for all i
NE Glisan St: 82nd Avenue Multimodal Safety and Access	Portland Bureau of Transportation	5	This street is so wide and there's not enough crossings. Please fund!
NE Glisan St: 82nd Avenue Multimodal Safety and Access	Portland Bureau of Transportation	5	Please help improve that are for entering 205 on-ramps in both directions. It takes what feels like an unner stops and pauses in lights. What's purposed sounds like it will help that.
NE Glisan St: 82nd Avenue Multimodal Safety and Access	Portland Bureau of Transportation	5	I drive through this area everyday and the improvements would make it so much safer and efficient. Safer 1 84 and driving towards 82nd. This neighborhood could use some TLC as it is a lower income area in genera
NE Glisan St: 82nd Avenue Multimodal Safety and Access	Portland Bureau of Transportation	5	This is a high traffic intersection near schools and major public transit lanes. If our intent is to encourage u highest pedestrian deaths in the city and improvements to this section will hopefully improve pedestrian s and bikes.

ve a shared photo album documenting all the accidents that notorists either drunk, excessively speeding or aggressively ngth of a block and a half, hit bicyclists, pedestrians, and other I that has had numerous cars drive into the yard. It is not a versity campus along this stretch that creates a lot of chool. Please please please fund this projects before more

nto a bit of a drag race with intermitted street parking. I would

entially a highway in a residential neighborhood with a college, ny family but those of my neighbors and the community at large.

ents sound lovely. You've got one big chance to do this. Make it

l modes.

ecessarily long time just to enter the are on Glisan. So many

r for bikers and pedestrians in a heavily trafficked route to 205, ral.

use of public transit we need to improve safety. 82 Ave has the safety as well as encourage the use of public transportation

Project Name	Applicant	Support Rating	Comment
			Glisan and 90th is very dangerous for children to cross. Commuters in cars are using Glisan to speed very f Washington State, etc. on I-205. Cars are always going over the speed limit up the hill. There is very poor vis
			There's also a big problem at Glisan & 90th because 90th is not aligned on both sides of Glisan. 90th needs
NE Glisan St: 82nd Avenue Multimodal Safety and	Portland Bureau of		There needs to be a red light at the intersection of Glisan and 90th.
Access	Transportation	5	I feel very sorry when I see a child trying to cross 5 lanes of traffic (including 90th not being aligned on both Glisan or go straight across Glisan.
			I support the whole length of the Glisan project because this is a very dangerous street for bicycles.
			Thank you!
NE Glisan St: 82nd Avenue Multimodal Safety and Access	Portland Bureau of Transportation	5	Crossing 82nd and 205 is dangerous for all users, but pedestrians and cyclists are at the greatest risk. This
NE Glisan St: 82nd Avenue Multimodal Safety and Access	Portland Bureau of Transportation	5	Thus street is crazy to drive on for no reason Too congested and busy fast traffic. Better changes for signa
NE Glisan St: 82nd Avenue Multimodal Safety and Access	Portland Bureau of Transportation	5	Slowing and calming traffic on this section of Glisan is incredibly important for making the neighborhood sa serious car crashes at both Glisan & 82nd, and Glisan and 205, when speeding vehicles get to the end of the lane highway through this area that passes homes, a University, businesses, and a park and community centravel through this area and access the park and neighborhood via foot or bicycle. I bike, walk, and drive in the side walks, and neighborhood via foot or bicycle. I bike, walk, and drive in the travel through the sidewalks, and narrow the road so traffic slows and safety increases. It is amazing to truck crashed through the park fence and into the playground! Slowing traffic in this stretch will also help c
NE Glisan St: 82nd Avenue Multimodal Safety and Access	Portland Bureau of Transportation	5	Addressing this high crash zone will rejuvenate the livelihood of the surrounding community and the conne better it is for all members of the neighborhood, residential, business or educational.
NE Glisan St: 82nd Avenue Multimodal Safety and Access	Portland Bureau of Transportation		This area needs better connectivity from 82nd to downtown and improved safety.
NE Glisan St: 82nd Avenue Multimodal Safety and Access	Portland Bureau of Transportation	5	We live in the Montavilla neighborhood, west of 82nd and south of Glisan. Montavilla Park is the closest pa walk to Montavilla Park, but needing to cross both Glisan and 82nd is challenging - particularly crossing 82 help us and many other families safely access Montavilla Park and the Montavilla Community Center in a r

y fast up the hill on Glisan to get from SE Portland to visibility because of the hill.

ds to be aligned to be the same on both sides of Glisan.

th sides of Glisan and not knowing if cars are going to turn onto

is will give some security to the most vulnerable road users.

al intersections and lane consolidation would be nice.

safer for pedestrians, cyclists, and drivers. There have been this stretch. There is no reason, or need, for there to be a 4center. Taming this stretch of Glisan will make it much easier to n this area, but I never bike or walk along this stretch of Glisan, hrough here. Please provide on-street parking and bike lanes g that no one was hurt when the speeding west-bound pickup calm traffic that is headed westbound on Glisan past 82nd.

nectivity to the area east of 205. The sooner it happens the

bark to us, and we have a very young child. We want to safely 32nd at the 82nd and Glisan intersection. This project would neighborhood that is lacking places to play for young children.

Project Name	Applicant	Support Rating	Comment
NE Glisan St: 82nd Avenue Multimodal Safety and Access	Portland Bureau of Transportation	5	This stretch of roadway has a toddler daycare, a University campus, a Community Center (with pool), and p of cars race down this stretch of road is outlandish during all hours of the day and night. This is not an exage speed cars travel and the number of times this has brought cars over the curb into telephone poles, cars ar witnessed a significant number of tragic accidents here that are all directly related to unsafe driving. We had destroying our own car (not once but THREE times!). A tragedy involving children at the day care next door t not a highway, yet the four lanes and straight road cause motorists to go as fast as they possibly can, often position. There is NEVER traffic stopped heading east until the traffic lights near the highway. Having two la unsafe speed conditions. This stretch of road also connects communities and Portland is being representee blatant safety concern is ignored here. Families come to bring their children to University and witness this speeding cars and not being able to walk down the road. This generally promotes strongly negative behavio about making this stretch of road "pretty"- it is about helping people like my family live safely that want to m and the community center.
NE Glisan St: 82nd Avenue Multimodal Safety and Access	Portland Bureau of Transportation	5	This is a really important project to improve safety and multimodal mobility in a dangerous stretch of roadw
NE MLK Jr Blvd Safety and Access to Transit	Portland Bureau of Transportation	1	Seems like this would save lives in a scary area for pedestrians
NE MLK Jr Blvd Safety and Access to Transit	Portland Bureau of Transportation	1	Riding my bike often in this area and yes it's time to do something here !
NE MLK Jr Blvd Safety and Access to Transit	Portland Bureau of Transportation	3	PBOT is planning to put lipstick on a pig. This is all wasted money; what MLK needs is a full road diet, cycle square-abouts, and plazas, and in general an acknowledgement that the current design was delivered with efforts to divide the black community in order to promote white suburban automobile commutes. Go back that acknowledges the damage and seeks to build community rather than putting band-aids on traffic sewe
NE MLK Jr Blvd Safety and Access to Transit	Portland Bureau of Transportation	4	Visibility on MLK for pedestrians isn't great. The more trees the merrier so please add more, but maybe put after being planted!)
NE MLK Jr Blvd Safety and Access to Transit	Portland Bureau of Transportation	4	This is a very pedestrian frequented section of road, and I love using it even in cars. The proposed changes
NE MLK Jr Blvd Safety and Access to Transit	Portland Bureau of Transportation	4	I live not far from here and this seems like a good opportunity to right some historical wrongs but giving peo semi regularly, using it to get up to my mom's house. Improving these stops along the way would help every
NE MLK Jr Blvd Safety and Access to Transit	Portland Bureau of Transportation	4	MLK is too much of a barrier that separates physically and perceived NE Portland. Signal are far apart and the pedestrian crossing more frequent with safety related improvements.
NE MLK Jr Blvd Safety and Access to Transit	Portland Bureau of Transportation	4	Would be good to have signalized crossings for better traffic control.
NE MLK Jr Blvd Safety and Access to Transit	Portland Bureau of Transportation	5	Please fund this project! I live very near MLK, and use it many times per week. People crossing MLK literall narrow, with speeding traffic. Enhancing crossings and providing additional lighting will make a huge differ you.

I private homes such as ours. The speed at which the majority ggeration- My family is afraid to walk down this road due to the and trees. As mentioned, we live on this stretch and have had a car wrap around the telephone pole next to our driveway r to our home will occur if safety is not prioritized soon. This is n jockeying between the lanes to beat other motorists for lanes is not necessary for car movement except to allow for ted as a city that does not care about its citizens when a s safety issue and don't choose to stay because of things like iors for motorists which impacts all of Portland. This is not move around our community just to get to work and school

way. Please fund!

e tracks, elimination of traffic signals in favor of roundabouts, th racist intent, and that a future design must roll back the k to the drawing board, PBOT, and come back with a project wers.

It them in advantageous places (and please maintain them

s would drastically improve relations between all travelers.

eople safer options to disembark onto MLK. Also, I ride the 6 ryone.

I traffic is heavy and fast. Traffic needs to be slowed down and

ally take their lives into their hands--it is highly dangerous, erence in the safety of this major road in NE Portland. Thank

Project Name	Applicant	Support Rating	Comment
NE MLK Jr Blvd Safety and Access to Transit	Portland Bureau of Transportation	5	I currently live nearby and there are not enough places to cross MLK, especially need more places to cross street anyways and it is not very safe. The bike crossing at Tillamook and the pedestrian crossing at Knott o pressing the button or triggering the sensors. I would take the 6 bus more frequently if it were A) reliable an the southbound bus in front of Ox without going up to Russel (several blocks out of the way). I often just cro
NE MLK Jr Blvd Safety and Access to Transit	Portland Bureau of Transportation	5	Hwy 99 is a highly important North-South transit route, but feels incredibly hostile to pedestrians and trans
NE MLK Jr Blvd Safety and Access to Transit	Portland Bureau of Transportation	5	Much needed!
NE MLK Jr Blvd Safety and Access to Transit	Portland Bureau of Transportation	5	I have lived off of MLK for 5 years. Crossing this busy street is challenging at any time of day. While there ar Crossing on foot or by bike is challenging at the unsignalized crossings because there are 4 lanes of fast m many close calls with a driver in the outermost lane failing to yield and almost making me another statistic Further this street serves more as a barrier in these neighborhoods than a main street. It is loud, polluting, maintain a walkable appeal. But the few that do exist (Vanport plaza to name one) require crossing. And, a stops do not have safe crossings joining them. These crossings are specifically lacking south of Fremont a
NE MLK Jr Blvd Safety and Access to Transit	Portland Bureau of Transportation	5	I support this project because there are limited places to cross NE MLK on a bike or on foot due to its width and other people I know who live car-free or car-light to access healthcare and other opportunities more sa
NE MLK Jr Blvd Safety and Access to Transit	Portland Bureau of Transportation	5	We need to add more Crosswalks with a Traffic Signal or a HAWK. Also to add more Median Trees and Stree Yellow Reflective Borders. Eliminate Walk Signals to Manually, so that way Vehicles can have a Flashing Ye
NE MLK Jr Blvd Safety and Access to Transit	Portland Bureau of Transportation	5	This project is desperately needed to improve safety on MLK. With poor pedestrian crossings, high vehicle rarely feel safe as a pedestrian.
NE MLK Jr Blvd Safety and Access to Transit	Portland Bureau of Transportation	5	School boundaries cross MLK, and in order for children to safely get to school and gain the independence of Businesses are disadvantaged by unsafe crossings, or lack of them, and improvements will bolster econor historic area walkable and vibrant!
NE MLK Jr Blvd Safety and Access to Transit	Portland Bureau of Transportation	5	Crossing MLK is terribly unsafe at this point in time. We are a family on the west side of MLK that crosses a times a day, and the number of close-calls we've had are uncountable. We want to continue our walkable mlk to travel by bike or foot. The area from Dekum north to Lombard is particularly treacherous, as folks state the sidewalks are very close to the speeding traffic, as there's no really shoulder on the road so even cross more visible crosswalks, and a light at the Bryant crossing would be so valuable, as it's a green route as it i
NE MLK Jr Blvd Safety and Access to Transit	Portland Bureau of Transportation	5	I think this corridor is incredibly important to facilitate crossings. The speed, visibility, and number of neig safety improvement. MLK is a major corridor for the area and can be very dangerous to cross.
NE MLK Jr Blvd Safety and Access to Transit	Portland Bureau of Transportation	5	Key for safety and continued growth along that corridor

ss between Russell and Hancock. Of course, people cross the often make people walking or biking wait multiple cycles after and B) safer to cross the street to get to the bus stop to catch cross directly over.

nsit users. Improvements would make it feel safer.

are signalized crossings, they are often few and far in-between. moving drivers who need to see me and stop in time. I have had ic. I don't want to be a statistic.

g, and busy. It fails to have any significant businesses that , as someone who frequently rides Trimet line 6, many bus and north of Alberta.

th and the speed of vehicles on it. The project would allow me safely.

reetlights. Traffic Signal Upgrades to New McCain Heads with Yellow Arrow when its Clear.

le speeds, poor bus stops, and lack of bike infrastructure, I

e of walking alone as they get older, this is a key project. omic activity here! Please help keep the central city and

at the Bryant St crosswalk to get to Woodlawn Elementary 4 e route safely, and encourage more folks on the west side of start to speed up as they head down the hill towards Lombard. ssing at the light on Dekum is nerve racking. We truly need tis.

ghborhoods that boarder this makes it a priority project for

Project Name	Applicant	Support Rating	Comment
NE MLK Jr Blvd Safety and Access to Transit	Portland Bureau of Transportation	5	The estimates of these projects is mindblowing. How does putting in three crosswalks/signals cost 5 millio
NE MLK Jr Blvd Safety and Access to Transit	Portland Bureau of Transportation	5	Improved pedestrian safety is desperately needed on MLK. Crosswalks with pedestrian refuge islands wou crossings for peds and bikes.
NE MLK Jr Blvd Safety and Access to Transit	Portland Bureau of Transportation	5	I live in this area, take public transport and bike and walk with my kids. I definitely want to see more safe sp am one of many who live and work here and don't drive. Also all the teenagers and kids going to the shops a
NE MLK Jr Blvd Safety and Access to Transit	Portland Bureau of Transportation	5	I live on a block right off MLK Jr. and often drive, bike, and walk down this corridor. With the proposed impro over choosing my car to go get food at the food carts, pick up my medication at the Walgreens, and even wa are a handful of shuttered businesses along the northern tip of this corridor, close to Lombard, and this pro opportunities for small business owners. I am highly in favor of this project! Thank you so much.
NE MLK Jr Blvd Safety and Access to Transit	Portland Bureau of Transportation	5	Easier & safer for users of public transit. Very high density area.
NE MLK Jr Blvd Safety and Access to Transit	Portland Bureau of Transportation	5	We badly need a sufficient crossing at NE MLK and NE Bryant for both pedestrians and bike traffic. Bryant is MLK crossing absurdly dangerous. NE Bryant between MLK and Vancouver is also in desperate need of pay is going to get their tire stuck in a crack eventually and get seriously hurt. I understand that the crossing at NE MLK and Buffalo is receiving some improvements for school crossings improving the intersection at Bryant, which draws even more traffic and is used by more than just the scho
NE MLK Jr Blvd Safety and Access to Transit	Portland Bureau of Transportation	5	This project is an important step in improving safety on this boulevard, which is a major transit connection Portland's goals to achieve vision zero as well as implement the PDX pedestrian plan which are commitme
NE MLK Jr Blvd Safety and Access to Transit	Portland Bureau of Transportation	5	MLK divides the neighborhood even more than I5. Atleast the cars on I-5 arent speeding by businesses and The numerous BIPOC-owned businesses and their patrons deserve a corridor where they can feel safe and look into expanding sidewalks as much as possible on minor streets for bulb-outs. I also hope to see the fe would take to upgrade sections for BRT.
NE MLK Jr Blvd Safety and Access to Transit	Portland Bureau of Transportation	5	I know this project came out of partnership with the Soul District and it has been long wanted by the Black of and access local businesses.
NE MLK Jr Blvd Safety and Access to Transit	Portland Bureau of Transportation	5	MLK Blvd is a dangerous, high-speed street cutting through residential neighborhoods on both sides. Cross making left turns at intersections when in a car or bicycle. The Albina community has been waiting many de safety improvements on MLK Blvd.
NE MLK Jr Blvd Safety and Access to Transit	Portland Bureau of Transportation	5	MLK is a good street to keep cars on, but with really dangerous crossings. Refuge areas at some crossings, unprotected crossing
NE MLK Jr Blvd Safety and Access to Transit	Portland Bureau of Transportation	5	This critical route through tyhe East side needs modernization and safety upgrades.
NE MLK Jr Blvd Safety and Access to Transit	Portland Bureau of Transportation	5	This is the 2nd most important project on this list, after W Burnside.

lion dollars?

ould help, since the street is so wide. Also, need more frequent

space for us! This is currently a busy and car-centric road, but I and cafes need safe crossings.

provements, I would be much more inclined to walk and bike walk over to go volunteer at the Oregon Humane Society. There project would contribute to much needed economic

nt is the greenway through this neighborhood and the crossing is paving, it's among the worst bike routes in the city and someone

gs, but that should not prevent or lessen the priority of hool-going population.

n site. It also further supports the county in the city of nents already made by local leadership.

nd the many people waiting for the bus and walking along MLK. nd prioritized by the city/metro. I recommend that this project feasability of providing BRT along this corridor and what it

k community. Please fund this so it's easier to walk across MLK

ossing the street is extremely difficult and frankly scary, as is decades for these improvements. Please fund these critical

s, especially Bryant, are needed - Bryant is a Greenway with an

Project Name	Applicant	Support Rating	Comment
NE MLK Jr Blvd Safety and Access to Transit	Portland Bureau of Transportation	5	this would help a historically underserved community get better access to it's central, nearby locations, wh crash thoroughfare.
NE MLK Jr Blvd Safety and Access to Transit	Portland Bureau of Transportation	5	yes please do
NE MLK Jr Blvd Safety and Access to Transit	Portland Bureau of Transportation	5	pro, pro-safety, pro-transit, pro-this community, thank you for investing in this community!
NE MLK Jr Blvd Safety and Access to Transit	Portland Bureau of Transportation	5	YES! this would be a wonderful improvement on the current area, which is difficult to cross and transit is ha access to commerce on BOTH sides of this major roadway., PLEASE invest in this project!
NE MLK Jr Blvd Safety and Access to Transit	Portland Bureau of Transportation	5	My family and I have to cross MLK Daily. I have to cross MLK several times a day on bike. It is really stressful intersection safer for people walking and biking. Many families live in the apartments on both sides of MLK a
NE MLK Jr Blvd Safety and Access to Transit	Portland Bureau of Transportation	5	In 2013 I was a pedestrian crossing the street at NE MLK and Dekum, at a green pedestrian light with the litt However, it was the type of light that does not have a protected left turn for drivers. Instead, drivers are supp safe. A driver did not check for pedestrians before turning, and ran her car right into me at high speed. It was a tel physically and mentally recovering. I had PTSD and panic attacks for at least a year, in addition to neck, sho Improved crossings, signal modifications, and intersection lighting along this high-traffic corridor will make etc. I would not want what happened to me to happen to any other person. While the driver was at fault for not checking before she turned, that type of intersection signal is also inade red, and then the pedestrian light is red while the driver left-turn signal is green, then that prevents this type traffic calming devices to alert drivers to slow down and watch for pedestrians would be helpful too. Eg. Fla
NE MLK Jr Blvd Safety and Access to Transit	Portland Bureau of Transportation	5	Great way to connect neighborhoods on both sides of MLK and bring foot traffic to businesses. At the mome traffic. Should also add blocks on NE 7th to ensure cars aren't using 7th to bypass new traffic signals on ML on MLK.
NE MLK Jr Blvd Safety and Access to Transit	Portland Bureau of Transportation	5	We desperately need pedestrian lights on the crosswalk on NE Bryant and MLK. It is the zone for Woodlawn side of MLK from the school who walk to school and cannot cross MLK safely without lights at the crosswall difficult to bike across MLK on that greenway without lights. Cars do not stop and MLK has four lanes to cros
NE MLK Jr Blvd Safety and Access to Transit	Portland Bureau of Transportation	5	Often when I cross MLK on bike it feels like a more stressful crossing and I hope this enhances safety / com
NE MLK Jr Blvd Safety and Access to Transit	Portland Bureau of Transportation	5	This will be such a valuable project for so many residents and businesses to help bridge N and NE neighbor
NE MLK Jr Blvd Safety and Access to Transit	Portland Bureau of Transportation	5	Crossing MLK outside of a car is a poor experience in most places. I've commuted across MLK by bike for m signal at MLK & NE Going St has finally made the crossing feel safer. Creating more safe crossings like that sides of MLK for more people. The safety benefits should be large since MLK is usually busy with pedestrian

while improving safe access across a major roadway and high

hard to access. improving these would improve dramatically

ful to cross at NE Bryant. I hope there are plans to make this K and have to access the bus stops there.

little walking man signal going to indicate it was my turn to go. upposed to check for pedestrians and then should turn if it is

terrifying, traumatic, and painful experience, and I spent years houlder, and back injuries which have never fully healed. ke this neighborhood safer for pedestrians, bicyclists, drivers,

dequate. If the pedestrian light is green while the driver light is pe of accident from happening. More signage or other kinds of lashing lights to indicate that a pedestrian is crossing NE MLK.

ment the design of MLK discourages crossing and pedestrian MLK. Cars already speed up 7th Ave when traffic is congested

vn Elementary school and there are kids who live on the other alks. NE Bryant is also a greenway. It makes it incredibly ross.

mfort.

orhoods.

more than 10 years, and the recent PBOT project that added a at in more places will help connect the neighborhoods on both an traffic.

Project Name	Applicant	Support Rating	Comment
NE MLK Jr Blvd Safety and Access to Transit	Portland Bureau of Transportation	5	I cross this area frequently and it feels like cars routinely drive 10-20mph over the limit. I also routinely see While I'm thrilled and support the upgrading crossing, I worry about the erratic driving behavior and its imp Furthermore, I would like to stress design consistency in the project area. The newer cycle crossing at NE of the area. Specifically, it is not immediately clear if I should wait for the light while cycling. The offset buttor me to be closer to the curb, and give the impression to other vehicles that I am yielding space.
NE MLK Jr Blvd Safety and Access to Transit	Portland Bureau of Transportation	5	Cars on MLK do move at higher speeds and many Greenways cross it so anything to increase cyclist/pedes
NE MLK Jr Blvd Safety and Access to Transit	Portland Bureau of Transportation	5	I support all of the proposed changes. Also, with I-5 immediately nearby, the line 6 could easily be upgrade direction is adequate, especially on what could be such a beautiful main street
NE MLK Jr Blvd Safety and Access to Transit	Portland Bureau of Transportation	5	Traffic gets really backed up on MLK, people drive too fast, and people waiting for the crosswalks can be ha covers are that can cause damage to vehicles, or wrecks when trying to avoid them. I take this route to wor
NE MLK Jr Blvd Safety and Access to Transit	Portland Bureau of Transportation	5	MLK is sandwiched between multiple walkable and bikeable areas of commerce and activity. Having safer even more accessible. The safety of some of the current crossing is terrible and in need of an upgrade. This frequently. The improvements proposed to this area would greatly benefit the community! Safer crossings be happily used by the community and visitors between communities.
NE MLK Jr Blvd Safety and Access to Transit	Portland Bureau of Transportation	5	MLK is a dangerous mix of cars and people - anything that can be done to safeguard pedestrians should be
NE MLK Jr Blvd Safety and Access to Transit	Portland Bureau of Transportation	5	It would be nice for buses on MLK to have some form of signal priority so that they can operate with fewer o
NE MLK Jr Blvd Safety and Access to Transit	Portland Bureau of Transportation	5	cars travel much too fast on MLK
NE MLK Jr Blvd Safety and Access to Transit	Portland Bureau of Transportation	5	The speed of traffic along NE Dr. MLK Jr Blvd is unsafe and these improvements would make a significant c
NE MLK Jr Blvd Safety and Access to Transit	Portland Bureau of Transportation	5	MLK Jr Blvd has the highest concentration of affordable housing almost anywhere in the US. We have move type of street and it is challenging for businesses, their customers and residents to navigate the "frogger" e and being connected to their neighbors
NE MLK Jr Blvd Safety and Access to Transit	Portland Bureau of Transportation	5	NE MLK can be very difficult to cross as a biker or pedestrian. Any improvements would be welcome.
NE MLK Jr Blvd Safety and Access to Transit	Portland Bureau of Transportation	5	I live near MLK. I would like to make it safer to cross and walk along!
NE MLK Jr Blvd Safety and Access to Transit	Portland Bureau of Transportation	5	Support public realm improvements that are safety and user-experience focused that encourage shared tr
NE MLK Jr Blvd Safety and Access to Transit	Portland Bureau of Transportation	5	This important project builds on other work in the corridor to improve safety and access to transit in this ke corridor to ensure full impact. Please fund!
NE MLK Jr Blvd Safety and Access to Transit	Portland Bureau of Transportation	5	Can we widen MLK Jr Blvd to 5 Lanes, 2 Travel Lanes in each direction with a Center Turn Lane. Upgrade Al Yellow Arrow to be turn on with Less Traffic. Pedestrian Signals need to be on Manually by pushing the butt

ee cars blowing red lights throughout the day.

npact in people existing in the area.

E Going is excellent but is different than most crossings around ton makes me think that I shouldn't use it since it would cause

lestrian safety is much needed

ded to BRT with BAT lanes. One private vehicle lane in each

hard to see as a driver. There are also large holes where man ork and traffic congestion can be unpredictable.

er pathways between these area would make the neighborhood his is already an area where people that walk and bike gs and more walkable and bikeable crossings in this area would

be a priority for funding.

r delays.

t difference to the community!

ove thousands of low-income families onto a busy "freeway" experience of crossing the streets. feeling safe on sidewalks

transit.

key corridor. It will help leverage the prior investments in the

All Traffic Signals to 12,12,12 with Reflective Borders. Flashing utton.

Project Name	Applicant	Support Rating	Comment
NE Prescott St: 82nd Ave Multimodal Safety and Access	Portland Bureau of Transportation	1	Prescott is not wide enough to accommodate neighborhood traffic, busses and bike lanes. The funds can be better spent on other projects.
NE Prescott St: 82nd Ave Multimodal Safety and Access	Portland Bureau of Transportation	1	I bicycle this route quite often, and would definitely appreciate safety improvements here, especially beca
NE Prescott St: 82nd Ave Multimodal Safety and Access	Portland Bureau of Transportation	1	I do not support this project in any way shape or form. Parking lanes are needed on Prescott for a large num they park. There are many other bike lane options on other streets. They can also use side streets. This is u
NE Prescott St: 82nd Ave Multimodal Safety and Access	Portland Bureau of Transportation	2	Ugh. Stop prioritizing bike lanes in highly congested traffic areas. Adding bike lanes will not increase bike tr people use in these areas. It will be an utter waste to spend money on bike lanes. Pedestrian safety and ea difficult to main, will collect gravel, vegetation, trash, and other debris is a total waste of tax payer dollars.
NE Prescott St: 82nd Ave Multimodal Safety and Access	Portland Bureau of Transportation	3	Yet again, PBOT is taking a scattershot approach to delivering a complete bicycle network. This project will westbound. PBOT, go back to the drawing board, and come up with a project that provides complete, seam all the way to the NE 7th Ave bicycle greenway, Stop planning for half-measures.
NE Prescott St: 82nd Ave Multimodal Safety and Access	Portland Bureau of Transportation	3	I'm not entirely convinced a bike lane is necessary between 72nd and and 205. I ride my bike down Presco and I've never missed having a bike lane. There's just a few specific locations that could use bike accomodations: (1) Prescott/82nd (2) Prescott/San greenway (there's no ramp down on the westbound side, and no crossing). If you just made those few loca the street. Prescott east of 82nd COULD defintely use better pedestrian access; large sections of it have no sidewalks
NE Prescott St: 82nd Ave Multimodal Safety and Access	Portland Bureau of Transportation	4	This would provide safer routes for pedestrians and help with flow.
NE Prescott St: 82nd Ave Multimodal Safety and Access	Portland Bureau of Transportation	4	This seems to be a good use of funds. Someone needs to focus and address the badly maintained sidewalk disrepair and makes it impossible for disabled people using wheelchairs and scooters to travel on the sidewalk
NE Prescott St: 82nd Ave Multimodal Safety and Access	Portland Bureau of Transportation	4	This is a critical thoroughfare that is sorely in need of updating. The improved connections with the FX bus a
NE Prescott St: 82nd Ave Multimodal Safety and Access	Portland Bureau of Transportation	5	This street has some challenging crossings and a lot of opportunities for improvement. The 82nd project ha formal groups and engaged community organizations and I think a lot of folks have been able to weigh in so
NE Prescott St: 82nd Ave Multimodal Safety and Access	Portland Bureau of Transportation	5	This project is vitally important to me and my family, as it provides a crucial, safe, bike- and pedestrian-frie crossing with Sandy.
NE Prescott St: 82nd Ave Multimodal Safety and Access	Portland Bureau of Transportation	5	This project will have a massive safety benefit. As someone forced to ride this section of road for work 5 day having a bike lane would greatly increase the safety of that section. The wide road allows people to blow pa would add a level of safety and comfort for me to ride with my family to the Gateway Green or the Winco gro path. The extra-wide parking lane is rarely used, and the cars that are there tend to show damage from othe Prescot. This will also help encourage drivers to go slower as they head west towards Scott Elementary Sch

ause it is one of the few ways to get across I-205

umber or residents in homes with no driveway. This is where unnecessary and a waste of funds.

traffic and reduce car traffic. Just look at the modes of travel easier access to public transit is great. Bike lanes that will be

vill leave bicyclists stranded at NE 72nd avenue when heading mless links in the bicycle network. This project should extend

cott all the time, and for 80% of the trip there's plenty of space

andy, (3) the 205 overpass, (4) connecting with the 205 cations safer for bikes, they wouldn't have to touch the rest of

ks and no crosswalks.

alks all over Portland. These sidewalks are in danger states of lewalks.

is and 82nd ave are sorely needed. Do fund this project!

has been through very extensive community engagement with so these are well considered changes.

iendly connection along Prescott, across the highly dangerous

lays a week because it is the only crossing of 205 in the area, past the marked 25 mph speed limit routinely. This new lane procery store because we will have a safe way to get to the 205 her cars hitting the mirrors and sides from driving so fast down chool

Project Name	Applicant	Support Rating	Comment
NE Prescott St: 82nd Ave Multimodal Safety and Access	Portland Bureau of Transportation	5	This project will have a massive safety benefit. As someone forced to ride this section of road for work 5 da having a bike lane would greatly increase the safety of that section. The wide road allows people to blow pa would add a level of safety and comfort for me to ride with my family to the Gateway Green or the Winco gro path. The extra-wide parking lane is rarely used, and the cars that are there tend to show damage from othe Prescot. This will also help encourage drivers to go slower as they head west towards Scott Elementary Sch
NE Prescott St: 82nd Ave Multimodal Safety and Access	Portland Bureau of Transportation	5	The stretch of Prescott between 82nd and I-205 lacks sidewalks on both sides. It's a busy street, with a cur are forced to walk in the traffic lane, since what little shoulder is available is often muddy or inaccessible. be a priority. It is very difficult for Parkrose residents to access points west of I-205 without getting in a car.
NE Prescott St: 82nd Ave Multimodal Safety and Access	Portland Bureau of Transportation	5	This is a route I take to work every day and it's needed some type of facility for years.
NE Prescott St: 82nd Ave Multimodal Safety and Access	Portland Bureau of Transportation	5	I need a safe bicycling connection from my home to the 205 bike path and this would accomplish that.
NE Prescott St: 82nd Ave Multimodal Safety and Access	Portland Bureau of Transportation	5	For Building a Better 82nd to be truly successful, it is essential that connecting routes be upgraded. Presce the 70s Greenway to 82nd and on to the 205 Bike Route: all routes that my family regularly uses. Please fu
NE Prescott St: 82nd Ave Multimodal Safety and Access	Portland Bureau of Transportation	5	Please also included hardened infrastructure between the bike lanes and traffic. Any improvements to cro cars are aggressive here.
NE Prescott St: 82nd Ave Multimodal Safety and Access	Portland Bureau of Transportation	5	I ride this route regularly. Parked cars reduce the width below what feels safe, and the edge of the road is f to NE 92nd near Rocky Butte would be very valuable. Nobody should be asked to ride near 82nd and Sandy
NE Prescott St: 82nd Ave Multimodal Safety and Access	Portland Bureau of Transportation	5	I strongly support the Northeast Prescott Street: 82nd Avenue Multimodal Safety and Access project. This i family's daily commute and provide much safer access to Gateway Green for biking and recreation. Invest making our neighborhoods more connected and accessible for everyone—especially those who rely on ac
NE Prescott St: 82nd Ave Multimodal Safety and Access	Portland Bureau of Transportation	5	This corridor is a key connection across I-205 between outer east Portland and the inner city in an area of t and other active commuters. I personally use the Prescott overpass when I travel by bike between my hom Portland, such as Costco, Cascade Station, and the North Lake Physical Therapy clinic. I can attest that cy and unpleasant, where I'm faced with the dangerous choice of weaving in and out of the lightly used on-str impatient motorists behind me. The intersection at Sandy Blvd, in particular is especially harrowing, as the gravel shoulder on the east, making it so that a cyclist must merge into general traffic in the middle of the in terrain. Reconfiguring this shoulder area into a buffered bicycle lane will go a long way to making me feel sa spouse, an autistic woman with severe anxiety around driving, who currently refuses to cycle into the Haze concerns along Halsey, Glisan, and Prescott. This project would open up her ability to shop in Gateway and 122nd, recreate in Gateway Green, and otherwise engage with our neighbors and community to the east in
NE Prescott St: 82nd Ave Multimodal Safety and Access	Portland Bureau of Transportation	5	Inrode this route regularly woth my young child. Having buffered lanes would be an amazing improvement have a place on NE Prescott!
NE Prescott St: 82nd Ave Multimodal Safety and Access	Portland Bureau of Transportation	5	This is an excellent project that I strongly support for funding. There are no bicycle connections at all in this difficult. The on-street parking is barely used and makes the roadway wide and unpleasant to walk or ride a Please fund this project!

lays a week because it is the only crossing of 205 in the area, past the marked 25 mph speed limit routinely. This new lane grocery store because we will have a safe way to get to the 205 her cars hitting the mirrors and sides from driving so fast down chool

urve that makes it harder for motorists to see pedestrians who . Adding sidewalks to improve accessibility and safety should

cott is particularly important, as it has the ability to connect und this project!

ossing safety at 72nd/Prescott would be greatly appreciated --

frequently filled with debris. A safe connection from this route dy.

s improvement would significantly increase the safety of my sting in safer crossings, signals, and bike lanes is essential for ctive transportation.

the city that lacks safe connections for pedestrians, cyclists, me in Madison South and destinations in far northeast cycling along Prescott between 81st Ave and I-205 is stressful street parking space and taking the driving lane and holding up ne paved shoulder on the west side of the street gives way to a intersection in order to avoid the potentially dangerous safer on NE Prescott. Further, it will ease the worries of my zelwood/Maywood Park/Parkrose Heights area due to safety nd Cascade Station, take our infant to the pediatrician on NE in a sustainable and enjoyable way.

It tonour daily lifes and a signal to other road users that cyclists

is area crossing I-205, and the pedestrian environment is very along. This area has been lacking in investment for so long.

Project Name	Applicant	Support Rating	Comment
NE Prescott St: 82nd Ave Multimodal Safety and Access	Portland Bureau of Transportation	5	I live right off Prescott and this area of Prescott has always felt incredibly dangerous but the only way I can
NE Prescott St: 82nd Ave Multimodal Safety and Access	Portland Bureau of Transportation	5	This would make a huge positive impact for those of us that live in D1/East Portland. There are very few way foot, and almost none are protected and safe. Prescott is a vital thoroughfare for cyclists on the east side t Alberta. It's biggest downside is that it has no bike lanes and is notorious for cars speeding down. Giving us be immensely helpful. For me to get really anywhere by bike, I have to use Prescott and the I205 path. So a and everyone else that lives in Concordia, Parkrose, Argay, Maywood, and the rest of D1
NE Prescott St: 82nd Ave Multimodal Safety and Access	Portland Bureau of Transportation	5	This project would improve safety and allow this section to be "future proofed", as cyclists use this corridor getting to school. NE Prescott is an amazing Segway to get to the east. I have ridden it for decades. As the has a lot of newer families, it is a thriving area of Portland in an otherwise downturn of our city. The busines people visiting them. (Just look at Johnnys coffee/Upright Brewing on the Northwest corner of 72nd/Prescot the segment going west. This project would really be a great addition in terms of safely getting to and across route, as well. The sidewalks on this route are not wide enough, they have power poles in the middle of the that one, as safety is still more important). For the benefit of transportation, our future generations, along along this corridor. It would continue to strengthen our fantastic cycling infrastructure.
NE Prescott St: 82nd Ave Multimodal Safety and Access	Portland Bureau of Transportation	5	This project would improve safety and allow this section to be "future proofed", as cyclists use this corridor getting to school. NE Prescott is an amazing Segway to get to the east. I have ridden it for decades. As the has a lot of newer families, it is a thriving area of Portland in an otherwise downturn of our city. The busines people visiting them. (Just look at Johnnys coffee/Upright Brewing on the Northwest corner of 72nd/Prescot the segment going west. This project would really be a great addition in terms of safely getting to and across route, as well. The sidewalks on this route are not wide enough, they have power poles in the middle of the that one, as safety is still more important). For the benefit of transportation, our future generations, along along this corridor. It would continue to strengthen our fantastic cycling infrastructure.
NE Prescott St: 82nd Ave Multimodal Safety and Access	Portland Bureau of Transportation	5	This project would improve safety and allow this section to be "future proofed", as cyclists use this corridor getting to school. NE Prescott is an amazing Segway to get to the east. I have ridden it for decades. As the has a lot of newer families, it is a thriving area of Portland in an otherwise downturn of our city. The busines people visiting them. (Just look at Johnnys coffee/Upright Brewing on the Northwest corner of 72nd/Prescot the segment going west. This project would really be a great addition in terms of safely getting to and across route, as well. The sidewalks on this route are not wide enough, they have power poles in the middle of the that one, as safety is still more important). For the benefit of transportation, our future generations, along this corridor. It would continue to strengthen our fantastic cycling infrastructure.
NE Prescott St: 82nd Ave Multimodal Safety and Access	Portland Bureau of Transportation	5	This is an essential piece of bicycle infrastructure. Adding a car blocked bike lane makes sense.
NE Prescott St: 82nd Ave Multimodal Safety and Access	Portland Bureau of Transportation	5	one of the only connections across I-205 in this area, better multimodal connections are sorely needed
NE Prescott St: 82nd Ave Multimodal Safety and Access	Portland Bureau of Transportation	5	anything to facilitate 82nd ave FX development and fix the heinous issues on 82nd in genera.

n access the 205 path or the Parkrose neighborhood.

vays for us to connect with the rest of Portland by bike or on to connect with the greenways throughout Concordia and us cyclists proper protection like concrete lane dividers would any steps to make that safer would positively impact myself

for daily. Not only that, but there are lots of families with kids he traffic increases, it gets harder and harder. And, this section esses on 72nd and Prescott are thriving with the amount of scott on a sunny day.). The Going bikeway is fantastic. That is oss 82nd. Certainly, Gateway Green brings riders along this hem, etc. So, riding on them is not feasible (legality aside on g with the current ones, please, put the dollars into bike lanes

dor daily. Not only that, but there are lots of families with kids he traffic increases, it gets harder and harder. And, this section nesses on 72nd and Prescott are thriving with the amount of scott on a sunny day.). The Going bikeway is fantastic. That is ross 82nd. Certainly, Gateway Green brings riders along this hem, etc. So, riding on them is not feasible (legality aside on ng with the current ones, please, put the dollars into bike lanes

for daily. Not only that, but there are lots of families with kids ne traffic increases, it gets harder and harder. And, this section esses on 72nd and Prescott are thriving with the amount of scott on a sunny day.). The Going bikeway is fantastic. That is ross 82nd. Certainly, Gateway Green brings riders along this hem, etc. So, riding on them is not feasible (legality aside on g with the current ones, please, put the dollars into bike lanes

Project Name	Applicant	Support Rating	Comment
NE Prescott St: 82nd Ave Multimodal Safety and Access	Portland Bureau of Transportation	5	I both drive and cycling on this connector frequently and it seems to be heavily used by cyclists (oftentimes
NE Prescott St: 82nd Ave Multimodal Safety and Access	Portland Bureau of Transportation	5	This would be a complete game changer for me and allow me to safely bike with my family across Sandy/20 the car speeds and lack of good routes (the existing Going greenway is very bad for getting to the 205 path t
NE Prescott St: 82nd Ave Multimodal Safety and Access	Portland Bureau of Transportation	5	I live on Prescott and 81st and bike, walk, and drive there. We frequently see and hear cars racing down Presome traffic calming in this area. Bikers use our street (81st) frequently and could use better support getting
NE Prescott St: 82nd Ave Multimodal Safety and Access	Portland Bureau of Transportation	5	there are so few neighborhood connexions to the I-205 path in this area, it makes sense to improve this on
NE Prescott St: 82nd Ave Multimodal Safety and Access	Portland Bureau of Transportation	5	Please consider the following: Add speed bumps to this stretch of road. This area of the road is flat and ge for fun. Consider making the lanes protected as well, there is more than enough space for it and it will be a
NE Prescott St: 82nd Ave Multimodal Safety and Access	Portland Bureau of Transportation	5	Gateway green is a destination for cycling, but so many people drive there now because the connection feasible safely access the park without having to drive there.
NE Prescott St: 82nd Ave Multimodal Safety and Access	Portland Bureau of Transportation	5	I live west of that area. I ride Prescott to the 205 multiuser trail but it does not feel safe! This project will be Any project that makes it safer for cyclists and walkers will get people out of cars, make traffic flow quicker
NE Prescott St: 82nd Ave Multimodal Safety and Access	Portland Bureau of Transportation	5	This is a corridor that can connect east Portland green space. This Prescott corridor would connect to the only "Mason St. Plaza". Also, Rocky Butte is in the process of a proposal to be opened to public recreation, proposed north trailhead of Rocky Butte. Furthermore, this Prescott Corridor would connect to the Greenk Gateway Green mountain biking park and also to Gateway Transit Center. This project has great potential access to greenspace.
NE Prescott St: 82nd Ave Multimodal Safety and Access	Portland Bureau of Transportation	5	Critical safety project for all users. Provides access to the I-205 path, which is current very dangerous to a a major transit center (Parkrose TC).
NE Prescott St: 82nd Ave Multimodal Safety and Access	Portland Bureau of Transportation	5	I walk to the library along this route because I don't want to be mistaken for a prostitute on Sandy (so I cut u because I'm dressed like a prostitute, but because the only women you see walking alone on this stretch o cars whip through there going so fast. I also use Prescott to cross 205 on my bike when I ride to work. This make it without dying or getting hit feels like I won a lottery. It's only a matter of time. The cars are fast, the bikers. And there's no other route available because Sandy is absolutely out of the question and there are pedaling, you've got no other option but to take your life in your hands on this stretch.
NE Prescott St: 82nd Ave Multimodal Safety and Access	Portland Bureau of Transportation	5	This project would directly effect a large number of people, including thousands of schoolchildren attendin center. Quite a few take the bus or drive themselves, and they are often out in traffic around 82nd. This are bicyclists. Anything that makes them safer is high priority.
NE Prescott St: 82nd Ave Multimodal Safety and Access	Portland Bureau of Transportation	5	This project would be a HUGE benefit to the neighbourhoods on both sides of 205. The current biking/walk
NE Prescott St: 82nd Ave Multimodal Safety and Access	Portland Bureau of Transportation	5	This is a high pedestrian and car traffic area, and the riskiness of that combination I think makes it difficult

es with kids) to cross the 205 corridor from NE PDX.

/205. Currently we always drive because it's too high stress with n from west of 82nd)

Prescott and 81st. We are so glad to hear that there may be ing to the 205 bike path. Please fund this!

ne.

generally free of policing so reckless drivers often race down it a popular connector for bikers east of the 205.

eels unsafe. This would be a huge improvement in my ability to

e terrific.

er, reduce deaths and reduce tailpipe pollution.

e 72nd Roseway Parkway which has a new car free pedestrian n, and Prescott St would provide more direct access to the nbelt at the City of Maywood Park and support access to I to connect to many other transit centers and pedestrian

access from the west side of 205. Also, a critical connection to

up the hill on 80th from Prescott to Gregory Heights), not of Sandy usually are. Part of Prescott has no sidewalks and is section doesn't have any bike lanes either and every day I ne curve is blind, and there's no protection for pedestrians or re no other streets that cross 205 and 82nd. If you're on foot or

ling schools like Roadway and McDaniel and the community rea is currently pretty unsafe, esp for pedestrians and

lking connections are very lacking

It to maintain local businesses.

Project Name	Applicant	Support Rating	Comment
NE Prescott St: 82nd Ave Multimodal Safety and Access	Portland Bureau of Transportation	5	Love this project. Another and perhaps cheaper option would be leveraging the upcoming Mason greenway east to 81st via the alley paths on Skidmore (the dotted lines on the map) then continuing on Prescott/81s greenway while still making an eastern connection to the 205 path. It eliminates the need for lanes from 80 Mason greenway.
NE Prescott St: 82nd Ave Multimodal Safety and Access	Portland Bureau of Transportation	5	There badly needs to be a connection from NE Portland to the I-205 MUP that isn't Marine drive or a busy ro connection from Gateway to Rose City Park, that s Prescott connection is now a must-have project.
NE Prescott St: 82nd Ave Multimodal Safety and Access	Portland Bureau of Transportation	5	Transforming 82nd from a stroad into an honest rapid transit corridor will be huge for this part of Portland. I
NE Prescott St: 82nd Ave Multimodal Safety and Access	Portland Bureau of Transportation	5	Safety is an issue on Prescott including the high number of cars that speed from Sandy down 82st to Presc streets. These changes would make the neighborhood feel safer and has been needed for a long time.
NE Prescott St: 82nd Ave Multimodal Safety and Access	Portland Bureau of Transportation	5	This would vastly improve access for Sumner neighbor residents to get to the 205 bike path and Gateway G Alberta. Currently Sumner residents have no direct access to biking greenways.
NE Prescott St: 82nd Ave Multimodal Safety and Access	Portland Bureau of Transportation	5	I live just off of NE Prescott near 82nd, I walk this area all the time with my two young children. One of them putting in traffic calming measures would make this particular corner much safer for all the children that go think that it would help reduce that amount of traffic that uses our street to bypass the section of 82nd bet speed down our street to try to avoid traffic on 82nd. putting in bike lanes would also make me feel more co school at scott elementary.
NE Prescott St: 82nd Ave Multimodal Safety and Access	Portland Bureau of Transportation	5	This area is a no man's land for biking, fixing this gap in the bike network would be huge.
NE Prescott St: 82nd Ave Multimodal Safety and Access	Portland Bureau of Transportation	5	I have feedback for the 82nd to 72nd portion, especially when this project looks to be underfunded. Why no new Prescott lanes at 81st and Prescott, instead of adding new lanes from 72nd to 82nd. It is how many bil plaza/mural that was installed at Mason/81st Ave in 2024, the perfect compliment to the plaza at 72nd.
NE Prescott St: 82nd Ave Multimodal Safety and Access	Portland Bureau of Transportation	5	Pedestrian safety across and along 82nd avenue is incredibly important and needed. Any improvements m
NE Prescott St: 82nd Ave Multimodal Safety and Access	Portland Bureau of Transportation	5	This is a key connection which gets especially scary the closer you get to Sandy (esp. from the west)
NE Prescott St: 82nd Ave Multimodal Safety and Access	Portland Bureau of Transportation	5	I commute by bicycle along this stretch of Prescott street, and have for the past seven years. I have been st on street parking. On top of that, I have had dozens and dozens of close calls with cars due to the lack of a this busy stretch of street significantly safer for myself as well as other cyclists, pedestrians, and drivers.
NE Prescott St: 82nd Ave Multimodal Safety and Access	Portland Bureau of Transportation	5	Safe east-west bicycle routes especially over 82nd and the freeway are really important and provide sustai
NE Prescott St: 82nd Ave Multimodal Safety and Access	Portland Bureau of Transportation	5	This stretch of Prescott is very bike-unfriendly despite being low speed and a crucial connector between th better accessibility here.
NE Prescott St: 82nd Ave Multimodal Safety and Access	Portland Bureau of Transportation	5	This project fills in one of the many gaps in our active transportation network in east Cully. West Cully acco worse the farther east you walk or bike. This project will also create a safe connection from Cully to the neig to cross 82nd that feel safe outside of a car.
NE Prescott St: 82nd Ave Multimodal Safety and Access	Portland Bureau of Transportation	5	Please support this mulitmodal project!

ay. South of where it will end at the 77th ave greenway connect Lst to the 205 at the intersection. This utilizes the new Mason 80th to 72nd while using the new approved resource, the

road. Since you did not complete the promised east-west

I. It will also be big help in reaching Vision Zero.

scott. Bike lanes will add to a better 82 and the adjoining

Green. Also to a safer biking greenway like Going St at 72nd or

m I take to the daycare on the corner of 82nd and Prescott, by go to this daycare. and with these traffic calming measures I etween NE sandy and Prescott. so often during rush hour cars comfortable riding my bike with my kids as i ride wirth them to

not extend the Mason greenway from 77th to 81st and link the bikers already behave. Additionally it links up to the

made should rank pedestrian safety of highest importance.

struck by cars twice because of visibility issues caused by the a dedicated bike lane. Implementing this project would make

ainable transport options for a large range of residents

the park blocks at 72nd and further NE. Would love to see

commodates walkers and bikers well, but the accessibility gets eighborhoods in east Portland. There are precious few places

Project Name	Applicant	Support Rating	Comment
NE Prescott St: 82nd Ave Multimodal Safety and Access	Portland Bureau of Transportation	5	This project will help close a gap between the 70s greenway connector (PBOT project) and the I-205 multi vehicle users to the Gateway Greens bike park. Prescott does not have stops between 72nd and 82nd Ave the wide road. Reducing the width of the road may decrease travel speeds making it safer for pedestrians a
INE Prescott St: 82nd Ave Multimodal Safety and Access	Portland Bureau of Transportation	5	I would like to see physically protecting bike lanes in this area, especially crossing over I205
INE Prescott St: 82nd Ave Multimodal Safety and Access	Portland Bureau of Transportation	5	This one seems like an easy win. There are very few cars parked on street and the road is very smooth and in easily and cheaply implemented
NE Prescott St: 82nd Ave Multimodal Safety and Access	Portland Bureau of Transportation	5	Keep funding 82nd, we love it!
NF Prescott St: 82nd Ave Multimodal Safety and Access	Portland Bureau of Transportation	5	This project demonstrates a commitment to public safety that the community living near 82 Ave deserve. T Portland area and if we plan on encouraging public transportation we need to commit to public safety as we
NE Prescott St: 82nd Ave Multimodal Safety and Access	Portland Bureau of Transportation	5	Prescott is one of the few ways for cyclists to cross 205, and one of only three that is not a High Crash Corri also one of the few ways for people to access Gateway Green. These upgrades will improve the safety of thi make it safer for everyone to traverse across 205.
NF Prescott St: 82nd Ave Multimodal Safety and Access	Portland Bureau of Transportation	5	This project supports increased livability in this area and promotes safety for pedestrians. I live on these bl very fast and are not attentive to folks crossing the street etc.
NE Prescott St: 82nd Ave Multimodal Safety and Access	Portland Bureau of Transportation	5	NE Prescott recieves a lot of non-vehicular traffic, improved safety and access would better connect the ea
INE Prescott St: 82nd Ave Multimodal Safety and Access	Portland Bureau of Transportation	5	This project would be great to connect the bike path from the 205 trail in the Cully neighborhood. I bike from it can be a rough & not very safe route. Following the current bike route is not direct and zigzags crossing Pr neighborhood for students as well to get to both Scott & Roseway Heights.
NF Prescott St. 82nd Ave Multimodal Safety and Access	Portland Bureau of Transportation	5	I am an avid cyclist who happens to live off of NE Prescott Street. I have cycled eastbound on NE Prescott S this is one of the most dangerous places to cycle in the metro area. Because there is only one reasonable c cyclists, this problem must be addressed for all of the many cyclists (and pedestrians) who live east of I-20
INE Prescott St: 82nd Ave Multimodal Safety and Access	Portland Bureau of Transportation	5	An absolutely, much needed connection to the 205 path and Parkrose Transit station for those of us that us ASAP!!
NF Prescott St. 82nd Ave Multimodal Safety and Access	Portland Bureau of Transportation	5	Important project to improve bicycle access and circulation around 82nd Ave and I-205.
NE Prescott St: 82nd Ave Multimodal Safety and Access	Portland Bureau of Transportation	5	Can we widen Prescott Street to 3 Lanes, One Lane in each direction with a Center Turn Lane.
INE Prescott St: 82nd Ave Multimodal Safety and Access	Portland Bureau of Transportation	5	60th, Curry at Prescott is a Very Dangerous Intersection, can we change it into a Roundabouts
	Portland Bureau of Transportation	1	The safety deficit for pedestrian and cyclists along Halsey takes precedence to moving cars faster through
Outer Halsey and Outer Foster (ITS Signal	Portland Bureau of Transportation	1	What a waste of money. We should be eliminating traffic signals in favor of roundabouts, square-abouts, pl community and deliver on Vision Zero. Do not fund this project.

i use path. This would be huge as it creates a safer trip for non enue so vehicles are often traveling at high rates of speed in and non-vehicle users.

I in good condition. Bike lanes and crosswalks could be very

. This area has the highest level of pedestrian deaths in the well.

prridor. It's the only way to traverse 205 north of Ricky Butte. It's this route. If we're serious about climate change we need to

blocks and frequently walk this area with my child, cars drive

east side to downtown.

om work at Gateway and when I need to head west at Prescott Prescott. We need more bike safe infrastructure in the Cully

t Street, crossing the I-205 bridge and I can confidently say that e option (NE Prescott Street) to cross I-205 going east for 205.

use alternative transportation! Please make this happen

h this corridor.

, plazas, and other traffic-calming interventions that build

Project Name	Applicant	Support Rating	Comment
Outer Halsey and Outer Foster (ITS Signal Improvements)	Portland Bureau of Transportation	1	Boo, waste of money. Do not fund.
Outer Halsey and Outer Foster (ITS Signal Improvements)	Portland Bureau of Transportation	1	It's about time Portland dedicated funds to improving Foster - it's been a shameful abandonment of a strug
Outer Halsey and Outer Foster (ITS Signal Improvements)	Portland Bureau of Transportation	2	Add transit signal priority from the start. I do not care about freight signal priority.
Outer Halsey and Outer Foster (ITS Signal Improvements)	Portland Bureau of Transportation	2	Add transit signal priority from the start. I do not care about freight priority.
Outer Halsey and Outer Foster (ITS Signal Improvements)	Portland Bureau of Transportation	2	Doesn't seem to be great need for this.
Outer Halsey and Outer Foster (ITS Signal Improvements)	Portland Bureau of Transportation	3	Can we add a bike lane or at least a wide shoulder to Foster? It's a death wish on a bike.
Outer Halsey and Outer Foster (ITS Signal Improvements)	Portland Bureau of Transportation	3	Ensure bike lane on Foster is preserved and remains protected for access from Lents to inner SE.
Outer Halsey and Outer Foster (ITS Signal Improvements)	Portland Bureau of Transportation	3	Very important, highly utilized connection. This often-neglected road needs substantial improvements. I'd improvements on the east side of the county.
Outer Halsey and Outer Foster (ITS Signal Improvements)	Portland Bureau of Transportation	4	Lights take a long time, and Foster is otherwise the fastest route into town from the Portland outskirts
Outer Halsey and Outer Foster (ITS Signal Improvements)	Portland Bureau of Transportation	4	I drive this part of the Halsey (& Weidler Couplet) regularly. High speeds & lack of lane & signal clarity can would be very much appreciated.
Outer Halsey and Outer Foster (ITS Signal Improvements)	Portland Bureau of Transportation	4	As someone who lives adjacent to the 92nd & Halsey intersection, I often hear street racers and joyriders s would be very welcome in order to curb that dangerous behavior. Additionally, as an occasional rider of the running on time would be very much appreciated.
Outer Halsey and Outer Foster (ITS Signal Improvements)	Portland Bureau of Transportation	4	Investment is needed in these areas
Outer Halsey and Outer Foster (ITS Signal Improvements)	Portland Bureau of Transportation	4	I feel very concerned for my safety when walking, driving or biking around SE foster & SE 92nd around the iblind turns, that cause danger to pedestrians and buildings. The neighborhood regularly and recently strug The turn on SE Woodstock before SE 91st is particularly problematic and needs some intervention.
Outer Halsey and Outer Foster (ITS Signal Improvements)	Portland Bureau of Transportation	5	These two projects seem like really strong connectors over the 205 corridor. Coupled with the glisan throu allow for more pedestrian traffic to move towards the greenlines and mall 205. The foster addition will nicely connect growing lents neighborhood and allow that area to lean more into pe
Outer Halsey and Outer Foster (ITS Signal Improvements)	Portland Bureau of Transportation	5	This sounds like a good project. This stretch of foster road is in dire need of improvements. It has lots of pe signal timing could mitigate), not enough safe places to cross as a pedestrian or bicyclist, RVs parked in th driving lanes that makes it especially dangerous to drive on a motorcycle. Any money spent on this stretch
Outer Halsey and Outer Foster (ITS Signal Improvements)	Portland Bureau of Transportation	5	please do include better light timing on Foster especially around 92nd/205 interchange. These exits regula improvements here would be greatly beneficial. Also consider adding auxilary lanes to 205 for this exit to r
Outer Halsey and Outer Foster (ITS Signal Improvements)	Portland Bureau of Transportation	5	Traffic on Foster sucks and it needs to be improved.

ruggling neighborhood.

I'd support a Multnomah commitment to dramatic

make this an unsafe stretch of road. Signal improvements

speeding down Halsey. Signal improvements to "rest on red" he Trimet 77 bus line, signal timing that helps to keep the line

i-205 entry ramp. There are many confusing intersections, and uggles with cars driving into buildings.

bugh street, I think this will open up opportunity east of 205 and

pedestrianism.

eople driving too fast (witchh speed cameras or better use of the bike lanes, and terrible pot-holed pavement for some of the ch of foster is money well spent.

larlly back up onto the freeway in peak hours so adding o mitigate imapacts of this congestion.

Project Name	Applicant	Support Rating	Comment
Outer Halsey and Outer Foster (ITS Signal Improvements)	Portland Bureau of Transportation	5	Foster and Halsey have a chance to be safe, walkable and attractive areas of the city, bringing foot traffic to families & small children. By focusing our funds on these core streets, the benefits can radiate throughout areas.
Outer Halsey and Outer Foster (ITS Signal Improvements)	Portland Bureau of Transportation	5	Foster Road is one of the most dangerous roads in Portland metro. Currently the Foster bus line terminates extend transit east to 162nd.
Outer Halsey and Outer Foster (ITS Signal Improvements)	Portland Bureau of Transportation	5	Foster Rd between 122nd and 172nd need big time improvements.
Outer Halsey and Outer Foster (ITS Signal Improvements)	Portland Bureau of Transportation	5	The signal by the Fred Meyer and Halsey gas station here, just inside of 84, is insanely inefficient and dange on local traffic.
Outer Halsey and Outer Foster (ITS Signal Improvements)	Portland Bureau of Transportation	5	High volume of student pedestrian travel and too much traffic bottleneck when school lets out. Needs safe
Outer Halsey and Outer Foster (ITS Signal Improvements)	Portland Bureau of Transportation	5	This section of Foster is a slow ineffective route from ~148th and Foster to I205. I'd love to see improvemen
Outer Halsey and Outer Foster (ITS Signal Improvements)	Portland Bureau of Transportation	5	This is an essential east west connection to cross 205. There are frequent car crashes and nightly chaos. I 2016. I frequently ride Prescott to sandy businesses east of 205 and would greatly appreciate the improved
Outer Halsey and Outer Foster (ITS Signal Improvements)	Portland Bureau of Transportation	5	This is a high priority because gridlock is bad now and will get much worse as residential construction cont 132nd could have a bike lane. Residents in this are have only cars to get around.
Outer Halsey and Outer Foster (ITS Signal Improvements)	Portland Bureau of Transportation	5	I am writing to request the decision makers of this fund to please prioritize implementing measures to redu 82nd and SE 92nd. I have lived on SE Foster for five years; in that time, we have seen an explosion of traffic developments have been built between Foster and SE 89th and SE 92nd which is great for the communit constantly speeding down Foster. The Lents Town Center Monument is actually currently broken because is see the crumbling building where a Tesla crashed into the building. Refuge Coffee House on SE Foster is m And while it's easy for property damage to get brushed aside, here is the part that I am most concerned abor There are children that live in this neighborhood and the speeding cars are a huge concern. There's a dayca over because someone hit the fence. Imagine if there had been a child nearby! Even for me, I have a two-year-old, and I am constantly scared of the cars that are speeding by him. Because with the traffic when I exit out of my driveway. Cars do not slow down. Some of them even honk at me if I da at 50+ MPH even though it's a 35 MPH zone. At 50 MPH, this doesn't give me enough time to see them befor on the reflection of the building, but even that doesn't give me enough time to see them. Accidents happen on the SE Lents Monument all the time, and even with the most diligent and careful drivid down the flow of traffic. Kids live there. People walk their dogs in the empty lot near the Lents Town Center- all the time, because that building doesn't have parking and they're encouraged to walk everywhere. There reason for it to be treated like a highway.
Outer Halsey and Outer Foster (ITS Signal Improvements)	Portland Bureau of Transportation	5	This street is so fast! Please fund this to help slow speeds.
Outer Halsey and Outer Foster (ITS Signal Improvements)	Portland Bureau of Transportation	5	I believe this will be hugely helpful in moving east and west on Halsey with signal improvements. It can be useful already but can be inproved.

c to local businesses, but the cars are too dangerous for many ut the communities & bring back thriving shopping & gathering

tes at 122nd. Are the proposed improvements part of the plan to

gerous. Even tuning that one would have a big positive impact

afety improvements

ents in the driveability of this section in regards to light timing,

. I was hit by a car while riding my bike on 74th and Prescott in /ed safety.

ntinues to grow east of 162nd. Also I wish Clatsop St east of

duce the speed of traffic on Foster -- specifically, between SE fic. This can be attributed to the fact that new housing nity, but it also introduces more traffic to the area. Cars are se cars keep hitting it. On SE Foster and SE 92nd, you can still missing a window because someone crashed into the building. bout:

care on SE 86th and Foster -- even one of their fences is bent

ause my driveway is attached to Foster, I am constantly dealing dare exit out of my own driveway; they're speeding towards me fore they turn around the corner. Lately, I've just been relying

riving, I fear it won't be enough unless changes are made to slow er. People from the apartments walk around that intersection re are bars, restaurants, and shops in that stretch; there is no

e difficult to navigate the area in a timely matter. Halsey is

Project Name	Applicant	Support Rating	Comment
Outer Halsey and Outer Foster (ITS Signal Improvements)	Portland Bureau of Transportation	5	This area badly needs improvements and infrastructure upgrades. It is a major through fair for both resider
Outer Halsey and Outer Foster (ITS Signal Improvements)	Portland Bureau of Transportation	5	western end of this Halsey section should be cycle friendly
W Burnside Green Loop Crossing	Portland Bureau of Transportation	1	This is a key IMPORTANT project
W Burnside Green Loop Crossing	Portland Bureau of Transportation	1	Do NOT add bicycle lanes to W. Burnside St.
W Burnside Green Loop Crossing	Portland Bureau of Transportation	1	This is such a busy area that needs some love
W Burnside Green Loop Crossing	Portland Bureau of Transportation	1	The Green Loop is a nice concept but we need to invest these dollars more widely across the city and focus not have equitable access to trails, parks and other green areas. Do not fund this over more critical project
W Burnside Green Loop Crossing	Portland Bureau of Transportation	1	Removing car traffic lanes in support of this project is a terrible idea. There are plenty of other routes of tra- is a terrible idea. This is a highly congested vehicle traffic area, the worst thing you could do is reduce lane vehicle traffic, it will only increase vehicle congestion and make this area increasingly unpleasant.
W Burnside Green Loop Crossing	Portland Bureau of Transportation	2	Seems very expensive for what we get, but certainly important.
W Burnside Green Loop Crossing	Portland Bureau of Transportation	2	Seems unnecessary and potentially very disruptive.
W Burnside Green Loop Crossing	Portland Bureau of Transportation	3	This is a real hairy area to exist as a human being outside of a car. I'm all for making it safer to move throug new Darcelle Park coming, I don't want any obstacles to getting there.
W Burnside Green Loop Crossing	Portland Bureau of Transportation	3	While this stretch certainly needs improvements, I think they can wait until after the Burnside Bridge rebui bridge reopening.
W Burnside Green Loop Crossing	Portland Bureau of Transportation	3	Downtown Portland already has more transportation infrastructure than surrounding areas. The money is I
W Burnside Green Loop Crossing	Portland Bureau of Transportation	3	Old Town/Chinatown has een warned traffic in this area will be severely affected by bridge construction; an rebuilding, and better left for after bridge completion?
W Burnside Green Loop Crossing	Portland Bureau of Transportation	4	This will improve safety for pedestrians crossing in the area.
W Burnside Green Loop Crossing	Portland Bureau of Transportation	4	Removing traffic lanes to add in bike lanes will ALWAYS be a good thing!! Decentralize cars as much as pos
W Burnside Green Loop Crossing	Portland Bureau of Transportation	4	This stretch of Burnside needs repaving, and calming. I'd be in favor of this project if it improves the road ge
W Burnside Green Loop Crossing	Portland Bureau of Transportation	4	Although this project will serve some of the people of Portland who live and work in that area, I am not sure that this is more important than repairing sidewalks. The sidewalks all over downtown and N Sidewalks are broken and missing chunks everywhere in Portland. I am disabled and I have to get into the s away from downtown on the right side of street, I risk my life getting into the street with traffic so that I can these applications does anyone request funds to repair the sidewalks which are 100% impassable in many sure everywhere in Portland. People using wheelchairs, scooters, walkers, and other devices find it impose lanes!

lents and commercial drivers.

cus on access to greenspace for outer neighborhoods who do ects across the county.

ravel by bike and using funds in this area to support bike traffic nes for vehicles in support of bikes. Doing this will not reduce

ugh this section. At the moment I just avoid entirely. With the

uild. Better still, time them to be completed coincident with the

is better spent elsewhere.

are any portions of this work likely to be altered or removed for

oossible.

I generally, in addition to creating more room for bicylists

NW and all over Multnomah County are in seriously bad shape. e street at some places; like near the 82nd St MAX station going an get to my destination (Portland Animal Welfare). In none of any places in Portland including Downtown, NW, N, and I am ossible to navigate the sidewalks. Thank goodness for bike

Project Name	Applicant	Support Rating	Comment
W Burnside Green Loop Crossing	Portland Bureau of Transportation	4	This is a troubled area. I once admired the landscaped median, but the streetscape is now dated and with p calmed. Pedestrian need every advantage crossing this perceived barrier. The needs for West Burnside act populated and active and the streetscape needs to support those active needs - especially pedestrian and
W Burnside Green Loop Crossing	Portland Bureau of Transportation	4	Crossing Burnside can be challenging. Some pedestrians seem to think they can cross where ever they like town, though it is the fastest way through town. More safety improvements are very welcome for this area. I also lashers, is necessary.
W Burnside Green Loop Crossing	Portland Bureau of Transportation	4	Need safer designated crossing locations and bikes to be separate from traffic.
W Burnside Green Loop Crossing	Portland Bureau of Transportation	5	Let's build a better Burnside! Seriously, doing this project while the bridge construction is happening seems
W Burnside Green Loop Crossing	Portland Bureau of Transportation	5	This project is SO important to improving connectivity for peds and bikes in the highly congested and dange
W Burnside Green Loop Crossing	Portland Bureau of Transportation	5	We need to invest in downtown
W Burnside Green Loop Crossing	Portland Bureau of Transportation	5	I go downtown frequently- I shop there, recreate, and visit my daughter at work. My most common transport take the streetcar to various downtown & Pearl destinations. This project would make getting between Downtown and Old Town/The Pearl easier and safer. It would also and my husband's recreational bicycling. I'm really looking forward to this one!
W Burnside Green Loop Crossing	Portland Bureau of Transportation	5	A EB bike/bus lane will be a huge safety improvement!!
W Burnside Green Loop Crossing	Portland Bureau of Transportation	5	It's fine, but it's also pretty weak sauce, and only marginally contributes to building out the regional bicycle directions on Burnside? Stop compromising in favor of more deaths on our roadways and more automobile more for people.
W Burnside Green Loop Crossing	Portland Bureau of Transportation	5	The Green Loop is a transformational multi modal pathway that will connect downtown to the central east s blocks and enable bike and peds to safely cross Burnside.
W Burnside Green Loop Crossing	Portland Bureau of Transportation	5	I support this project because it would help prioritize transit on a corridor that is a bottleneck for the entire s
W Burnside Green Loop Crossing	Portland Bureau of Transportation	5	This impacts people visiting downtown from many other parts of the city and is a great step in improving mu
W Burnside Green Loop Crossing	Portland Bureau of Transportation	5	West Burnside is a significant hurdle for walkers, cyclists, and other non-drivers traveling north-south betw safe crossings, especially at the park blocks, would encourage multimodal travel by reducing risk of collisic enjoyment of walking/rolling on this route. Additionally, Burnside's design prioritizes auto traffic over transit to improve equitable sharing of the public right-of-way by giving cyclists and transit riders dedicated space high-speed traffic. Personally, should these improvements take effect, I would spend time walking/cycling and retailers.
W Burnside Green Loop Crossing	Portland Bureau of Transportation	5	Downtown needs investment that will help bring walkers and bikers in
W Burnside Green Loop Crossing	Portland Bureau of Transportation	5	it's criminal that burnside, such an important street, is so dangerous to walk on. i think this would be a boor
W Burnside Green Loop Crossing	Portland Bureau of Transportation	5	This is a necessary investment in connectivity of the city. It is a major impact to the safety and mobility of al

poor functionality. Traffic needs to be better directed and ctually extend all the way to NW 23rd Place. This area is d transit related infrastructure.

ke, and some drivers think Burnside is an express way through . Better communication with drivers, crosswalk stop lights and

ms like common sense.

gerous NW Portland area. Please, please fund this. Thanks.

ortation is to park in a city owned structure and then walk and

so ease my daughter's commute (by bicycle from NE Portland),

le network we need. Why not add the cycle track for both le throughput; what we need is less space for cars, and much

t side. This crossing would connect the north and south park

e system while also improving active transportation.

nulti-modal travel downtown.

tween Downtown and Chinatown/the Pearl District. Providing sion from high-speed vehicles and improving the comfort and sit, cyclists, and pedestrians, and this project is an opportunity ce, in turn providing pedestrians on the sidewalk a buffer from ng along the park blocks and engaging with nearby restaurants

oon to the tourism industry downtown.

all modes, and will improve commerce in the area as well.

Project Name	Applicant	Support Rating	Comment
W Burnside Green Loop Crossing	Portland Bureau of Transportation	5	This area should be the beating heart of Portland but instead feels forgotten. This investment could start to
W Burnside Green Loop Crossing	Portland Bureau of Transportation	5	Absolutely critical for both bikers and transit along this corridor. Also, critical to making the corridor more o in a struggling area. There needs to be a west-bound bike and transit lane as well.
W Burnside Green Loop Crossing	Portland Bureau of Transportation	5	How about getting rid of all the TENTS so people will actually use this West Burnside Green Loop Crossing? years now) and they are all hanging by a thread because no one wants to come downtown BECAUSE OF TH GIVING THE TENTS OUT. Get a clue Multnomah County before we all go bankrupt.
W Burnside Green Loop Crossing	Portland Bureau of Transportation	5	This area sees a tremendous amount of pedestrian traffic and should be a priority to make safe. The whole reflect well on the city.
W Burnside Green Loop Crossing	Portland Bureau of Transportation	5	Making downtown a highly desirable place to live is key to a thriving future of Portland. We should always d people who pass through them or dip in for work and dip out in the afternoon. Calming motor vehicle traffic make a city a pleasurable place to live.
W Burnside Green Loop Crossing	Portland Bureau of Transportation	5	This section of road is dangerous to ride and improving it would make the connection from the Burnside Br
W Burnside Green Loop Crossing	Portland Bureau of Transportation	5	This section is highly traversed by pedestrians, transit, bikes, scooters, and vehicles. It is a major east/wes would also help boost safety, which is needed. Thank you.
W Burnside Green Loop Crossing	Portland Bureau of Transportation	5	Hope we can continue to invest in the cycling downtown.
W Burnside Green Loop Crossing	Portland Bureau of Transportation	5	This is a very dangerous area for pedestrians, a signal at Park would be a tremendous safety improvement.
W Burnside Green Loop Crossing	Portland Bureau of Transportation	5	It would provide a missing link in the Green Loop.
W Burnside Green Loop Crossing	Portland Bureau of Transportation	5	This supports revitalizing the Central Ciity. The \$9,000,000 price looks okay if it accomplishes that revitaliz
W Burnside Green Loop Crossing	Portland Bureau of Transportation	5	TriMet lines 19 and 20 are regularly significantly delayed on W Burnside between Broadway and SW 3rd. I r Cesar Chavezbut those downtown delays can add 15-20 minutes to my commute. Adding bus lanes here more time with my family.
W Burnside Green Loop Crossing	Portland Bureau of Transportation	5	This is the most important project on this list.
W Burnside Green Loop Crossing	Portland Bureau of Transportation	5	Would be great to incentivize pedestrian and bike traffic in this area. Right now, it is underutilized. The park traffic.
W Burnside Green Loop Crossing	Portland Bureau of Transportation	5	This is one incredibly busy route that has badly needed a better pedestrian throughway for many years.
W Burnside Green Loop Crossing	Portland Bureau of Transportation	5	Dedicated eastbound non-car lanes further down Burnside? Love it to bits. This area is a mess for buses ar
W Burnside Green Loop Crossing	Portland Bureau of Transportation	5	I support this particularly as part of a longer-term process connecting bike lanes on West Burnside with the
W Burnside Green Loop Crossing	Portland Bureau of Transportation	5	I live very near to Burnside. This project would allow me safer, convenient access to downtown whether on

to give this area the love it deserves.

re of a "main street" and supporting safety and business activity

ng? I have 6 businesses along West Burnside (the oldest for 25 THE TENTS AND ASSOCIATED DRUG USE. Also, maybe STOP

ble area from Broadway to i405 is a major tourist area. It should

design cities for the people who live in them and not for the ffic and improving walking, biking, and transit are great ways to

Bridge to Flanders way easier and safer for cyclists.

est thoroughfare through a key downtown area. This project

nt.

alization. My family shops downtown.

I ride these buses much further east--typically boarding at ere would be a huge improvement for reliability and give me

ark blocks and pods in this area could use the increased foot

and doesn't need to be.

the bike lanes on East Burnside from 69th and beyond.

on bike or bus.

Project Name	Applicant	Support Rating	Comment
W Burnside Green Loop Crossing	Portland Bureau of Transportation	5	This is such a critical gap for biking in Portland, and the timing is great here, with the coming North Park blo project will bridge an existing gap, providing immediate benefits and longer-term visibility to the Green Loo
W Burnside Green Loop Crossing	Portland Bureau of Transportation	5	I hope the bike lane can be protected in some way from the busy burnside traffic.
W Burnside Green Loop Crossing	Portland Bureau of Transportation	5	This upgrade cannot come soon enough. Thank you
W Burnside Green Loop Crossing	Portland Bureau of Transportation	5	I live downtown near the South Park blocks and want to say how excited I am for the development of the gre definitely need to continue moving into the direction of more greenery and walkability. Currently, there are the drive too fast through the area. Additionally, there is definitely not sufficient protected north-south bike many needs of the people who live and work near the park blocks (and will continue moving to these areas space for everyone.
W Burnside Green Loop Crossing	Portland Bureau of Transportation	5	Anything that improves cyclist and pedestrian safety and is designed to increase cyclist and pdestrian use what Portland is about and only strengthens its identity as a beautiful place to live.
W Burnside Green Loop Crossing	Portland Bureau of Transportation	5	i'm PUMPED on the green loop and all the improvements to cycling/ped safety.
W Burnside Green Loop Crossing	Portland Bureau of Transportation	5	This project would directly provide a positive impact on my life as a resident near the North Park Blocks. Bu to be on and live near by due to all the space that is prioritized for cars.
W Burnside Green Loop Crossing	Portland Bureau of Transportation	5	Burnside is a very busy and unsafe. Crossing burnside on a bike is uncomfortable as there are large pothol which make it difficult to cross. Every month I see a car accident and every week I see a close call, mostly f the way burnside detracts pedestrians. Please look into the betterblock student project from portland state and have the ball rolling on how the burnside bridge closure can be an opportunity for trail and error of an a with the times, though we're known for biking and walk ability, our city is far far behind many others, espec
W Burnside Green Loop Crossing	Portland Bureau of Transportation	5	Completing the Green Loop, especially through this section will greatly improve street safety and QoL.
W Burnside Green Loop Crossing	Portland Bureau of Transportation	5	I bike this stretch of road every day to get to work, and it is in desperate need of dedicated bike infrastructu
W Burnside Green Loop Crossing	Portland Bureau of Transportation	5	Yes yes yes. I usually cross via Park on foot to get to the food cart pods or the north park blocks. But HA very welcomed.
W Burnside Green Loop Crossing	Portland Bureau of Transportation	5	need to improve cycling safety so this project would be helpful

plocks extension and construction of Darcelle XV plaza. This pop. Please fully fund this project!

green loop. The north and South Park blocks are lovely as is but re a bit too many cars for many people's comfort and many of ke connectivity through downtown. This project combines the is as they continue to grow) to help provide a better public

se throughout the city is awesome - cycling and walking ARE

Burnside is currently such an unenjoyable and dangerous street

oles and paint is unclear. Pedestrians have long crosswalks y from the drivers fault. Businesses do not prosper because of ate university. They put in a lot of effort with local organizations active transportation project in this area. Portland should get cially downtown

ture.

HAWKs and other pedestrian and cycle priority infrastructure is

Project Name	Applicant	Support Rating	Comment
W Burnside Green Loop Crossing	Portland Bureau of Transportation	5	I live 2 blocks away from the intersection of Burnside and Park and cross the road twice a day on my comm sufficient safety measures in place for pedestrians. This is the main pedestrian crossing between between dangerous drivers. On eastbound Burnside, the downhill between 10th and 9th followed by the widening or limit, and the roadway immediately changing from 2 to 3 lanes in each direction locates waiting pedestrian direction, a wide flat road similarly allows drivers to accelerate beyond safe speeds. The trees in the center pedestrians crossing the eastbound lanes. Additionally, the proximity to the CCC Old Town Heath Clinic be users cross frequently with very few safeguards. I have personally witnessed many elderly and disabled att acknowledge that all projects available for funding are important, because this project is between the the vand the Pearl District, pedestrians are much more likely to be utilizing this area now and in the future. In its as a dead zone since pedestrians are more likely to cross at the signalized intersections at Broadway and 1 safety and livability hazard.
W Burnside Green Loop Crossing	Portland Bureau of Transportation	5	We need to continue to invest in downtown. This is a big step to help in the recovery!
W Burnside Green Loop Crossing	Portland Bureau of Transportation	5	As a cyclist who rides to Timbers games, this project will enhance biking and pedestrian safety through the
W Burnside Green Loop Crossing	Portland Bureau of Transportation	5	Please complete the green loop!
W Burnside Green Loop Crossing	Portland Bureau of Transportation	5	A very busy area with limited non-motorized options. Could and should be far more bike friendly. As part of
W Burnside Green Loop Crossing	Portland Bureau of Transportation	5	Support active transit and people-first public realm improvements that improve conditions in inner Portlan
W Burnside Green Loop Crossing	Portland Bureau of Transportation	5	I am very excited for the Green Loop concept to come to fruition, and this could be a key piece of that, so pl
Red Electric Trail East of SW Shattuck Rd	Portland Parks	1	This will not be a very useful trail connection, and seems like a low priority compared to improving safety a
Red Electric Trail East of SW Shattuck Rd	Portland Parks	1	It will attract bums.
Red Electric Trail East of SW Shattuck Rd	Portland Parks	1	This would benefit a small group of people.
Red Electric Trail East of SW Shattuck Rd	Portland Parks	1	Unless the City slows traffic on Shattuck at Fairvale, the City is inviting another fatality and more injuries. H I've lived here2 blocks fromRed Electric. Have myself watched a young man die in my front yard, because the ditch and hit the power pole. Water Bureau has NOT ADDRESS the water runoff at Marquis Parking lot the the Fairvale water trough. City is absolutely IGNORING the dangers of running this path across Shattuck wi MPH.
Red Electric Trail East of SW Shattuck Rd	Portland Parks	1	The completion of this project will make it much easier for those of us in Southwest Portland where there a connecting to the Fanny /creek trail or to get to work downtown.
Red Electric Trail East of SW Shattuck Rd	Portland Parks	1	As a community member who would live immediately adjacent to the trail I do not feel any level of enthusia all to talk about any kind of dividers between our properties and the trail. I have two young children who cu that the actual impact to us has been considered at all. They also attend Hayhurst and frankly, I don't really back side of our school grounds. I am a huge proponent of making our transportation plan more inclusive b the money.Pay for something families are petitioning for in the budget, like sports and after school program Portland which have not had equitable investment.

mute to and from work. Neither crossing at Park nor 8th has en Broadway and 10th, and the roadway layout makes for very of the roadway allows drivers to accelerate beyond the speed ans further out of the view of most drivers. From the opposite ter median also prevent westbound vehicles from seeing between Broadway and 8th means that especially vulnerable Ittempt to cross here, and it is beyond unsafe. While I e very busy Burnside crossing intersections of both Old Town ts current state, the blocks surrounding the Park Blocks serve 10th. This project will go a long way toward rectifying this

he heart of the City.

of a larger Green Loop this should be a priority

and.

please try to support.

and active transportation on major roadways.

Have not seen ANY POLICE SITINGS of speeders in 45 years se driving he avoided pedestrians and went off the road into that pours water down Shattuck. It should be divereted into without absolute etering of speeding drivers that average 42

are few sidewalks to walk or bicycle safely for recreation

siasm for this project. The city has not worked with neighbors at urrently are able to play safely in our yard. I have no confidence lly want a ton of people having easier access to the unattended but I have yet to see how this project in the balance is worth ams instead, particularly in underprivileged areas like east

Project Name	Applicant	Support Rating	Comment
Red Electric Trail East of SW Shattuck Rd	Portland Parks	3	I am not sure that this is more important than repairing sidewalks. The sidewalks all over downtown and NV Sidewalks are broken and missing chunks everywhere in Portland. I am disabled and I have to get into the s away from downtown on the right side of street, I risk my life getting into the street with traffic so that I can these applications does anyone request funds to repair the sidewalks which are 100% impassable in many sure everywhere in Portland. People using wheelchairs, scooters, walkers, and other devices find it imposs lanes!
Red Electric Trail East of SW Shattuck Rd	Portland Parks	3	Seeing the projected cost of this being similar to the MLK improvement, I could imagine this money having bike lanes on more frequented streets (like Burnside and Glisan, referring to other current projects).
Red Electric Trail East of SW Shattuck Rd	Portland Parks	3	A great project to help improve and promote active and healthy transportation. This will be used even for th
Red Electric Trail East of SW Shattuck Rd	Portland Parks	4	Good use case, could have a better implementation with connections between fairvale and Pendelton alor 54th/53rd/52nd and extension from Pendelton ct. to Dover
Red Electric Trail East of SW Shattuck Rd	Portland Parks	4	There are not many comfortable routes to bike into Portland from Beaverton. This helps provide one more of it will be so, so much better.
Red Electric Trail East of SW Shattuck Rd	Portland Parks	5	The improved and safer connection including a school and park really helps this trail segment punch above
Red Electric Trail East of SW Shattuck Rd	Portland Parks	5	The Red Electric Trail has long been in dire need of expansion and development. This project would provide highly diverse and mixed-income area. Please fund this.
Red Electric Trail East of SW Shattuck Rd	Portland Parks	5	Any improvement in bike infrastructure is welcome and long overdue
Red Electric Trail East of SW Shattuck Rd	Portland Parks	5	The west side needs more off-street options
Red Electric Trail East of SW Shattuck Rd	Portland Parks	5	Awesome
Red Electric Trail East of SW Shattuck Rd	Portland Parks	5	This is a critical missing link. Existing local streets extend the trail to the east, and the upcoming redevelop Oleson Rd. For an urban with virtually no sidewalks, this will be an invaluable E-W route. SW Portland has stick for decades. This is a perfect opportunity to turn that trend around.
Red Electric Trail East of SW Shattuck Rd	Portland Parks	5	Great idea
Red Electric Trail East of SW Shattuck Rd	Portland Parks	5	This project will help connect walkers and bikers on the westside to downtown and will make a big differen
Red Electric Trail East of SW Shattuck Rd	Portland Parks	5	My family and I live in the Hayhurst neighborhood, and would love to see a safe route for kids in the neighbor infrastructure in this area to support walking and biking, and with the proposed development of the old alport with no safe method of crossing shattuck to get to hayhurst elementary and Pendleton park.
Red Electric Trail East of SW Shattuck Rd	Portland Parks	5	We need to bring the Fanno Creek trail all the way to the Willamette river please! This is a key part of makin Alpenrose Dairy will extend the connection even further. SW Portland is a desert of safe places to walk and
Red Electric Trail East of SW Shattuck Rd	Portland Parks	5	We need a better connection through this area from Terwilliger to Garden Home and beyond. The Red Elect
Red Electric Trail East of SW Shattuck Rd	Portland Parks	5	We need to keep up the momentum on the Red Electric project. Filling gaps is key to a connected and usef
Red Electric Trail East of SW Shattuck Rd	Portland Parks	5	SW Portland has very few sidewalks & this trail will fill a big need for walkers to get off the narrow roadways support for the trail.
Red Electric Trail East of SW Shattuck Rd	Portland Parks	5	As the old Alpenrose Dairy site gets developed into housing, we need more off-street paths for kids walking
Red Electric Trail East of SW Shattuck Rd	Portland Parks	5	So important for school kids at Hayhurst, especially with the enormous development at Alpenrose
Red Electric Trail East of SW Shattuck Rd	Portland Parks	5	This will be great for east-west bike and pedestrian travel. BV Hwy is not very friendly to anything but autom
Red Electric Trail East of SW Shattuck Rd	Portland Parks	5	The Red Electric Trail will enable active transportation in an area without adequate sidewalks and bikeways

W and all over Multnomah County are in seriously bad shape. street at some places; like near the 82nd St MAX station going n get to my destination (Portland Animal Welfare). In none of ny places in Portland including Downtown, NW, N, and I am ssible to navigate the sidewalks. Thank goodness for bike

ng a bigger impact continuing to improve crossings or adding

those who want to get outside and enjoy their environment

long with connections from side streets such as

connection. Once the full Red Electric Trail vision is complete,

ve its weight.

de an invaluable safe route for bikers and pedestrians in a

opment of the Alpenrose site will include extending the trail to s received the short end of the active transportation funding

ence in the viability of commuting by bike.

borhood to be able to walk to school. There is a lack of penrose site, we will potentially have a huge influx of families

ing that happen, especially as I assume the redevelopment of d ride. Please prioritize this improvement.

ectric Trail needs to be completed & connected!

eful network.

s in this area. There is also lots of community & volunteer

ng from the housing development to the park and school

motive travel

ys.

Project Name	Applicant	Support Rating	Comment
Red Electric Trail East of SW Shattuck Rd	Portland Parks	5	This project will allow people walking and biking to connect to the Fanno Creek Greenway for an important
Red Electric Trail East of SW Shattuck Rd	Portland Parks	5	Soon there will be a development larger than the Forest Park development. Kids will need easy/safe access pedestrian trails. I'm looking forward to this trail ultimately connecting to SW Oleson so that I can ride my be downtown to the east.
Red Electric Trail East of SW Shattuck Rd	Portland Parks	5	This will be an essential walkway for this entire area. Currently there is no way to walk/bike this way without
Red Electric Trail East of SW Shattuck Rd	Portland Parks	5	Adding a crosswalk across Cameron, and a safe trail through this neighborhood will create a much safer an day. Please approve!
Red Electric Trail East of SW Shattuck Rd	Portland Parks	5	The continued development of non-motorized, bike and people trails should be 100% top priority for this civery rare. It's too bad there aren't 20 more projects like this in the SW.
Red Electric Trail East of SW Shattuck Rd	Portland Parks	5	The southwest communities are not only lacking sidewalks, but also even any space that's safe to walk in t safe passage for pedestrians and other folks who need this route to get where they need to go safely. We wi nature make up for the lack of sidewalks.
Red Electric Trail East of SW Shattuck Rd	Portland Parks	5	This is not just recreational. This is about safety. It is about our environment . If the city government approve Alpenrose project, it must make multi-modal transportation possible and safe.
Red Electric Trail East of SW Shattuck Rd	Portland Parks		In a part of Portland that has almost no sidewalks, this would be a crucial bike and pedestrian of the Red El with Hayhurst ES, and the Hayhurst neighborhood and other parts of SW Trails with the Piece of the Red Ele Fanno Creek Trail.
Red Electric Trail East of SW Shattuck Rd	Portland Parks	5	Hope to see the Red Electric trail all the way to the river at some point!
Red Electric Trail East of SW Shattuck Rd	Portland Parks	5	This project is long overdue and is in a part of Portland where safe biking and walking possibilities are few a school. It connects into a much larger system.
Red Electric Trail East of SW Shattuck Rd	Portland Parks	5	While many projects on the list merit investment, this project supports connectivity with a large new develo connectivity or public transit options. We need to move beyond car-centric modes of travel as much as pos

nt transportation route.

ess to the school. Also, we need more off road bike and y bike to New Seasons to the west and the Willamette River and

but being on the side of a busy highway.

and more walkable route for children who walk to school every

city - especially in the SW, where pedestrian only spaces are

in this area. The red electric trail will provide a much needed will never have sidewalks in the southwest but Trails of this

oves additional housing in an area, as it has in the former

Electric Trail and connect the planned Alpenrose development ElectricTrail that will be built on the Alpenrose property and the

and far between. It is also near new development and a

elopment in an area of the city that has limited pedestrian ossible to extend the life of everything.

Project Name	Applicant	Support Rating	Comment
Red Electric Trail East of SW Shattuck Rd	Portland Parks	5	 In appreciate the importance of the Haynurst segment of the Red Electric Regional Iral it is crucial to keep 14% of area streets have a sidewalk, making Hayhurst one of the neighborhoods with the least sidewalk coll. This means that schoolchildren walk to Hayhurst Elementary School in the road, alongside cars. And the predevelopment builds 263 new residences on the Alpenrose site. Portland Parks & Recreation's proposed RFFA project connects the Alpenrose site to the elementary school car-free, safe route to school for many young children. THE REGIONAL IMPORTANCE The Red Electric Regional Trail will become a key connector for local, short distance trips within and between residents a safe way to walk across their neighborhoods is important! But the bigger significance of the REF friendly walking and cycling route from Garden Home to the Willamette River and downtown Portland. Hear users would be able to connect to Tigard's Fanno Creek multi-use Trail for a total 24-mile trip. Because of this, both the Portland City Council and the Metro Council conferred the trail with the "regional Raleigh Crest development of the Alpenrose site will be building a segment of the Red Electric trail across the Park segment of the trail, the combined private public-private dollars would anchor the western end of the textension of this walking and cycling path. EQUITABLE TRANSPORTATION Finally, having a safe route to walk or roll would be transformative for those who do not drive—children, the Because it is a multi-use path, the Red Electric Trail would be particularly helpful to disabled people or othe the Red Electric multi-use path would reduce car trips and help non-drivers achieve independence. Please stops on Beaverton-Hillsdale Highway; Shattuck Road does not have a sidewalk (and there was a pedestria)
Red Electric Trail East of SW Shattuck Rd	Portland Parks	5	One last comment about the evaluation report scoring. It is an impressive and comprehensive set of criteria My wife and I have enjoyed walking the trails in southwest Portland for decades. As she gradually becomes them. None are ADA-accessible, and the area does not have many sidewalks, so it's hard to find a good pla That's what is so exciting about the Red Electric Trail. It will be ADA-compliant, run on relatively level terrair That makes it unique in this area. We will use and appreciate the Red Electric Trail.
Red Electric Trail East of SW Shattuck Rd	Portland Parks	5	I used to live in SW Portland off Shack Road and, as a cyclist, I can attest to the need for off-street bikeways accommodate bike lanes. The proposed extension is a great route for bikes because it is on an abandon rai park, and community garden with existing bike routes and, hopefully, will encourage kids to bike to school.
Red Electric Trail East of SW Shattuck Rd	Portland Parks	5	There are so few ways for pedestrians and cyclists to cross these major roads, and the Red Electric Trail wo
Red Electric Trail East of SW Shattuck Rd	Portland Parks	5	I feel this is very important for a neighborhood with so few sidewalks, making this more livable and encoura regional significance. This is a great use of taxpayer money.
Red Electric Trail East of SW Shattuck Rd	Portland Parks	5	This is a great project because it connects to existing trails and helps connect existing neighborhoods with

ep in mind that this neighborhood has very few sidewalks. Only coverage in Portland.

problem will only become more urgent once the Raleigh Crest

pol and to Pendleton Park, and has the potential to become a

veen the many neighborhoods it passes through. And giving ERT is that it is regional. It will provide a 16-mile, familyeading the other direction, from Garden Home to the south, trail

al" designation in 2007 and 2008, respectively. The new s their property. If Metro were to fund the Hayhurst/Pendleton ne Red Electric to the Fanno Creek Trail and would be a gap-free

he disabled, people living on low incomes and the elderly. hers who rely on a scooter or other wheeled device. In this way, se keep in mind, the area does not have safe access to the bus rian death crossing BHH at Shattuck a few years back).

ria and ohviously Metro nut a lot of work into evaluating the es more disabled, however, we can no longer manage most of lace for us to stroll.

ain, and my wife will be able to walk along it with her walker.

iys and trails. Many of the area's roads are too narrow to rail grade, so it's not too steep. It also connects the school, ol.

vould significantly improve that.

raging activity, and it is part of a larger longer trail which has

h new development.

Project Name	Applicant	Support Rating	Comment
Red Electric Trail East of SW Shattuck Rd	Portland Parks	5	I enjoy walking the trail near the Garden Home community center and would love to extend that walk to the
Red Electric Trail East of SW Shattuck Rd	Portland Parks	5	I love our neighborhood trails. My husband and I walk them frequently. The maintained trails provide safet no sidewalks in this segment. The new alpen rose developement will bring more traffic and the need for sa the trail.
Red Electric Trail East of SW Shattuck Rd	Portland Parks	5	SW PDX is so lacking in sidewalks- or even safe road shoulders. Routes like these help folks in this region re surroundings and communities. I am so grateful for the trails I already frequently use, but more and wider o the Red Electric!
Red Electric Trail East of SW Shattuck Rd	Portland Parks	5	This project will especially be important as the housing development at Alpenrose gets built. If we can get r
Red Electric Trail East of SW Shattuck Rd	Portland Parks	5	Outer SW is limited on safe bike trails. Please support this project so we can safely bike around these neigh
Red Electric Trail East of SW Shattuck Rd	Portland Parks	5	This neighborhood has very few sidewalks. Only 14% of area streets have a sidewalk, making Hayhurst one of the neighborhoods with the least sidewalk coverage in Portland. This means that schoolchildren walk to Hayhurst Elementary School in the road, alongside cars. And the problem will only become more urgent once the Raleigh Crest development builds 263 new residences on the Alpenrose site. It will provide a 16-mile, family-friendly walking and cycling route from Garden Home to the Willamette River and downtown Portland.
Red Electric Trail East of SW Shattuck Rd	Portland Parks	5	Lots of bang for the buck. Gives the community safe route for school kids and adults walking access to Congreat connector.
Red Electric Trail East of SW Shattuck Rd	Portland Parks	5	The Red Electric Regional Trail will become a key connector for local, short distance trips within and between the many neighborhoods it passes through. And giving residents a safe way to walk across their neighborhoods is important! But the bigger significance of the RERT is that it is regional. It will provide a 16-mile, family-friendly walking and cycling route from Garden Home to the Willamette River and downtown Portland. Heading the other direction, from Garden Home to the south, trail users would be able to connect to Tigard's Fanno Creek multi-use Trail for a total 24-mile trip. I am a walker/recreational biker and enjoy the many safe spaces near my home. I see this as a fantastic wa to keep active and healthy. Thank you for your consideration, Sally Doughty
Red Electric Trail East of SW Shattuck Rd	Portland Parks	5	Having moved to the Hillsdale neighborhood after over 30 years living in NE Portland, the biggest adjustme close enough to bike or walk to. We've been impressed with the work that's been done in recent years to m hopeful that the momentum will continue, making it possible for folks to leave the car at home more often,
Red Electric Trail East of SW Shattuck Rd	Portland Parks	5	I think more walking trails in Portland area is good for all the residents. I will use this trail regularly if this pro

he east with the development of the red electric trail

fety for hikers and bikers away from traffic. Currently, there are safe walking and biking trails. Please consider this extension of

recreate, commute, and engage positively with their r connectivity would be even better! Thank you for considering

et more people walking & biking, that's a huge win!

ighborhoods

Community Garden. Biking all the way to the river as this is a

way to keep healthy as I age. This would really offer a safe route

nent has been the difficulty of finding our way to places that are make the area more pedestrian and bike friendly, and are en, get more exercise, and help save the environment.

project get funded.

Project Name	Applicant	Support Rating	Comment
			Please fund this project to improve the walkability of our neighborhood. There are very few sidewalks and t
Red Electric Trail East of SW Shattuck Rd	Portland Parks	5	The SW Trails network is one of the best and most unique things about Portland. Every new segment makes usefulness of the whole system.
Red Electric Trail East of SW Shattuck Rd	Portland Parks	5	It's a positive step toward completing a route between SW Oleson Rd and the new Hillsdale pedestrian brid acreage west of Shattuck, so this trail will have even more people to serve. The Red Electric Trains are link
Red Electric Trail East of SW Shattuck Rd	Portland Parks	5	This project has been in development for several years, and should be completed. Access to the school is one.
Red Electric Trail East of SW Shattuck Rd	Portland Parks	5	This would be a wonderful option to encourage more people to utilize our parks and also for school childre
Red Electric Trail East of SW Shattuck Rd	Portland Parks	5	Would provide protected walkway in an area with few/no sidewalks for schools access and general pedest
Red Electric Trail East of SW Shattuck Rd	Portland Parks	5	This is an important connector trail in an area where a large development is planned. This trail has been in
Red Electric Trail East of SW Shattuck Rd	Portland Parks	5	This trail will be used by many people in the neighborhood. It's very important. Please see to it that it is buil
Red Electric Trail East of SW Shattuck Rd	Portland Parks	5	I would use this trail regularly to recreate and get exercise in my neigborhood. It would save me driving to g
Red Electric Trail East of SW Shattuck Rd	Portland Parks	5	On the Strava heatmap you can already see desire paths for this. The SW Trails are a reason I chose to com that will offer paths for kids to get to school that will cut down on congestion I am a huge fan of.
Red Electric Trail East of SW Shattuck Rd	Portland Parks	5	It's a much needed improvement to make walking a viable mode of transportation in SW Portland.
Red Electric Trail East of SW Shattuck Rd	Portland Parks	5	The sections of a path add far more value, when connected, than any section alone would. Same for this path to, trail sections before and after. It will provide a safe route for Hayhurst Elementary students, Pendleton I project provides a lot of bang for the buck.
Red Electric Trail East of SW Shattuck Rd	Portland Parks	5	SWTrails has worked closely with the Portland Bureau of Transportation, PP&R and Metro over the decades that Metro will continue to support this worthy project. Thank you for your consideration.
Red Electric Trail East of SW Shattuck Rd	Portland Parks	5	Safe access is needed for children. The area does not have enough sidewalks for pedestrian safety. I want
Red Electric Trail East of SW Shattuck Rd	Portland Parks	5	The area needs more pedestrian safe paths.
Red Electric Trail East of SW Shattuck Rd	Portland Parks	5	This area needs disability accessible paths and routes, as many parts of SW have no sidewalks or even pay transportation and recreational routes.
Red Electric Trail East of SW Shattuck Rd	Portland Parks	5	One of the aspects that makes Portland such a great place to live is its walkability. That is hampered in ma dedicated paths, especially near elementary schools improves both safety and that walkability. Vermont V and easy access for the neighborhood to get to Olsen road and be able to then access the Fanno Creek tra safety for bikes as there are also few bike lanes in this part of SW.
Red Electric Trail East of SW Shattuck Rd	Portland Parks	5	This trail would allow me and my husband to walk or bike for several of our errands, decreasing our carbon

the roads are narrow.

kes new areas accessible to walking and increases the

ridge. Significant development is coming to the Alpenrose k us to the regions rich history.

is important, as is providing the trail through an area that needs

en to be able to walk to school along this trail.

estrian access

n planning for many, many years. It's time to fund it.

uilt.

get to the fanno creek trailheads.

ome to Portland and make it my home. Not to mention anything

part of the Red Electric Trail. It will capitalize on, by connecting n Park users, and Vermont HIlls Community Gardeners. This

les to make the Red Electric Regional Trail a reality. We hope

nt to

aved streets! SW is underserved for disability accessible

any parts of SW, however, due to the lack of sidewalks. Having West of 45th has no sidewalks but this path would enable safe rail at the Garden Home Community Center. Also improves

on footprint and increasing our exercise

Project Name	Applicant	Support	Comment
	Аррасанс	Rating	
Red Electric Trail East of SW Shattuck Rd	Portland Parks	5	Having a safe route to walk or roll would be transformative for those who do not drive—children, the disabled, people living on low incomes and the elderly. Because it is a multi-use path, the Red Electric Trail would be particularly helpful to disabled people or others who rely on a scooter or other wheeled device. In this way, the Red Electric multiuse path would reduce car trips and help non-drivers achieve independence. Please keep in mind, the area does not have safe access to the bus stops on Beaverton-Hillsdale Highway; Shattuck Road does not have a sidewalk (and there was a pedestrian death crossing BHH at Shattuck a few years back)
Red Electric Trail East of SW Shattuck Rd	Portland Parks	5	Residents of Southwest Portland have the least sidewalk coverage, the least connected sidewalk network planned bike routes, and the worst transit coverage in Portland. Too many of our biggest roads, the collect The Red Electric Trail is already providing needed connectivity though the hills. The project is an especially It is worthy of investment.
Red Electric Trail East of SW Shattuck Rd	Portland Parks	5	We live in the Hayhurst school district. There are very few sidewalks in our area and would love a safe rout
Red Electric Trail East of SW Shattuck Rd	Portland Parks	5	with the development of the Alpenrose dairy site, this a crucial connector to the new neighborhoods north children of Hayhurst school. In addition, it's a keystone to broader red electric story. As a neighbor, creat easily funnel patron to the services there and avoiding the busy and often sidewalk less beaverton hillsday with unpaved or poorly maintained roads. This small section is a vital link to support a broader vision in the
Red Electric Trail East of SW Shattuck Rd	Portland Parks	5	The Alpenrose Project to build upwards 300+ (family-sized) Housing Units will result in large influx children do in support of the installation of a very high-density planned community. Shattuck will have no sidewa Store. Overall - the Development appears to have little to no walkability infrastructure to get from the Dev
Red Electric Trail East of SW Shattuck Rd	Portland Parks	5	It is much needed for safety in our area.
Red Electric Trail East of SW Shattuck Rd	Portland Parks	5	Given the new large housing development going in on Shattuck Road, and lack of sidewalks on Shattuck ar pedestrian link to Hayhurst School and other parts of the surrounding community. I am certain it would als and provide safe routes for kids.
Red Electric Trail East of SW Shattuck Rd	Portland Parks	5	This can be an essential and safe path for parents and students of Hayhurst Elementary School. Additiona do not have sidewalks for most of the roads: SW Vermont St. and SW Cameron Rd Thank you for your con
Red Electric Trail East of SW Shattuck Rd	Portland Parks	5	Biking would be safer and easier

rk, the least number of connected bike routes, the fewest ctors and arterials, lack sidewalks, and safe crossings. lly important section of the trail.

ute for pedestrians.

thern boundary. This is in the name of safety for commuters and ating safe routes to hillsdale would be a huge business boon to ayle highway and Vermost street. Recall too that this area is rife the neighborhood where I've lived for 28 years.

ren and a safe-walking-route to School is the least METRO can walk build out running north up to the nearby Albertsons Grocery evelopment to the future Raleigh Hills Town Center

and surrounding roads, this trail is critical for providing a also garner a lot of healthy walker, bicyclist and runner traffic

nally, the two main roads neighbors walk in this neighborhood onsideration of this important project.

Project Name	Applicant	Support Rating	Comment
Red Electric Trail East of SW Shattuck Rd	Portland Parks	5	The Red Electric is a must-have
Red Electric Trail East of SW Shattuck Rd	Portland Parks		 There is a significant lack of sidewalks and safe places to walk/ bike/ wheelchair in this area. Would be a regional benefit to connect the Fanno Creek trail, with this, the privately funded Alpenrose tr
Red Electric Trail East of SW Shattuck Rd	Portland Parks	5	I'm a high school runner who is always looking for new paths. I think this trail will make new areas more rea sidewalk next to a busy road. Its location will also connect up to the Fanno trail, giving more people access
Red Electric Trail East of SW Shattuck Rd	Portland Parks	5	The community regularly uses the stretch of unmaintained road at SW Fairvale Court and a muddy foot path elementary school on foot. SW Fairvale has poor drainage, is littered with potholes, and is overgrown with is benefit from upgrading this road and connecting Cameron with Shattuck. In addition, to school access, peo An upgrade would benefit many children and families in the Hayhurst community.
Red Electric Trail East of SW Shattuck Rd	Portland Parks	5	This project will connect with the future Raleigh Crest segment of the Red Electric trail across their property Creek Trail, providing a gap-free extension of this walking and cycling path that will serve residents, and sch
Red Electric Trail East of SW Shattuck Rd	Portland Parks		It provides an important link in the trail system of SW Portlandjust look at what it abutsa park, a comm time like the present to continue work on this wonderful concept of the Red Electric Trailsomething for b and active community.
Red Electric Trail East of SW Shattuck Rd	Portland Parks	5	Off street access is critical for gardens and schools in this neighborhood
Red Electric Trail East of SW Shattuck Rd	Portland Parks	5	This project combines a historical geographic feature (a former railroad right of way) with neighbors needs pieces, this project will allow the existing trails to join into a transportation option
Red Electric Trail East of SW Shattuck Rd	Portland Parks		To appreciate the importance of the Hayhurst segment of the Red Electric Regional Trail it is crucial to keep in mind that this neighborhood has very few sidewalks. Only 14% of area streets have a sidewalk, making Hayhurst one of the neighborhoods with the least sidewalk coverage in Portland. This means that schoolchildren walk to Hayhurst Elementary School in the road, alongside cars. And the problem will only become more urgent once the Raleigh Crest development builds 263 new residences on the Alpenrose site. Portland Parks & Recreation's proposed RFFA project connects the Alpenrose site to the elementary school and to Pendleton Park, and has the potential to become a car-free, safe route to school for many young children.
Red Electric Trail East of SW Shattuck Rd	Portland Parks	5	Creating safe pathways for the community s an amazing way to support the soul of the community
Red Electric Trail East of SW Shattuck Rd	Portland Parks		We need a safe alternative to reach Shattuck road and places west of Hayhurst. There are few safe places t
Red Electric Trail East of SW Shattuck Rd	Portland Parks	5	It has been in the planning stage for decades! We need safe routes in SW Portland!

trail, and all the way to the river and downtown.

eachable for others like me. It will give an option that isn't on a ss to our wonderful network.

ath at the end of the road as a route to access the local h ivy and blackberries. The entire Hayhurst community would people also frequently use this route to access Pendleton Park.

erty and anchor the western end of the Red Electric to the Fanno schoolchildren walking to Hayhurst Elementary School.

nmunity garden, an elementary school grounds. There is no bicyclists, walkers, hikers, runners....supportive of a healthy

Is for transportation, exercise and recreation. By connecting

es to walk in Hayhurst because of the lack of sidewalks.

Project Name	Applicant	Support Rating	Comment
Red Electric Trail East of SW Shattuck Rd	Portland Parks	5	I support this project because it would provide a critical interconnect on a vital, new non-vehicular pathwa I live in SW Portland (Markham neighborhood) and have frequently biked and walked through the impacted The Red Electric Trail adds a pedestrian/bike throughway to an area that is seriously deficient in safe sidew the fomer Alpenrose property. I am a member of the nonprofit group SWTrails. As it has advocated, residents of SW Portland live with a d coverage, the least number of planned bike routes that have actually been built, and the worst bus coverage roads, the collectors and arterials, have sidewalks. SWTrails has built and maintains our 55 miles of trails a The point is to avoid high crash corridors and intersections where possible. The Hillsdale-Hayhurst segmen Trail is a good example of this. It runs near, and parallel, to the Beaverton-Hillsdale Highway high crash cor cyclists will ride on BHH—no one else will; the Red Electric offers children and less confident riders the on Thank you very much for your consideration.
Red Electric Trail East of SW Shattuck Rd	Portland Parks	5	This trail would be a great asset to our neighborhood.
Red Electric Trail East of SW Shattuck Rd	Portland Parks	5	There are so few trails to allow for safe transportation without cars in this area! Everyone is so excited to ha consider this project ! Who will use this trail? Students walking or biking to Hayhurst and other schools in our area. Community members who need an ADA accessible route. Bicycle commuters who want to avoid SW Beaverton Hillsdale Hwy. Neighbors who want to walk or bike to Oleson Road to get to Raleigh Hills or Garden Home, where they can
Red Electric Trail East of SW Shattuck Rd	Portland Parks	5	This project is much needed. Having a safe accessible route getting through the neighborhood and to scho
Red Electric Trail East of SW Shattuck Rd	Portland Parks	5	It would greatly improve our neighborhood.
Red Electric Trail East of SW Shattuck Rd	Portland Parks	5	This trail would greatly enhance walkability in an established neighborhood with few sidewalks and ramblin
Red Electric Trail East of SW Shattuck Rd	Portland Parks	5	SW Portland is significantly underserved with sidewalks making goals of increased pedestrian activities dif only 17% coverage with sidewalks. The completion of this trail which has now been assisted by the develo developer should make this a priority project for funding.
Red Electric Trail East of SW Shattuck Rd	Portland Parks	5	Red Electric Regional Trail has been planned for decades to connect the Willamette River Greenway to the who relies on walking and biking, this would be incredibly helpful to have a safe path that connects through Hillsdale Hwy is important as it is extremely dangerous and overwhelming to have to bike on. Also, on snow would make it possible to to walk or bike to Oleson Road to get to Raleigh Hills or Garden Home I can get to
Red Electric Trail East of SW Shattuck Rd	Portland Parks	5	The lack of sidewalks in this area makes this infrastructure critical to the ability to safely walk or bike in this the elementary school and adjacent park. Biking or walking on Shattuck & Cameron is dangerous for all.

vay in SW Portland - the Red Electric Trail.

ed neighborhoods, including the Fanno Creek trail to the south. ewalks. It also provides a path for the large new development on

dearth of infrastructure—the area has the least sidewalk rage and frequency in Portland. Only **33%** of our biggest ls as a safe alternative to roads which lack basic infrastructure. nent of the Red Electric

corridor, which has a bike lane, but no sidewalks. Confident only alternative route.

have this new trail in an area without sidewalks! Please

an connect to the Fanno Creek Trail.

hool will be a real asset in the community

oling narrow roads.

difficult in many parts of the area. Hayhurst, in particuular, has elopment of the Alpenrose property and investment by the

e Tualatin River Greenway. As a member of the neighborhood Igh this section. As a bicycle commuter avoiding Beaverton ow days there is not way to walk to a grocery store. This trail to trader joe's and Ace Hardware

his area. The trail will connect a wide swath of homes safety to

Project Name	Applicant	Support Rating	Comment
Red Electric Trail East of SW Shattuck Rd	Portland Parks	5	We don't have any sidewalks in our neighborhood. Our streets are very narrow and poorly maintained (lots drive in the center of the road because of parked cars, making it very unsafe to walk). This trail would provid children trying to get to Hayhurst school. Our streets are also getting much busier because of Portland's in need to walk, and no safe place to do so.
Red Electric Trail East of SW Shattuck Rd	Portland Parks	5	Since there is a lack of sidewalks in this area, as well as the housing development going into the old Alpenr having to walk on the streets, including kids going to Hayhurst school.
Red Electric Trail East of SW Shattuck Rd	Portland Parks	5	In a part of the city with very few safe walking routes, this trail will be an essential east-west transportation the alpenrose site will be completing a significant portion of the trail to the west of SW Shattuck Rd. soon, the designed trail a high priority. The trail also provides an important "safe route to school" for Hayhurst stude funding this trail a high priority in your budget process.
Red Electric Trail East of SW Shattuck Rd	Portland Parks	5	This project is definitely needed to give pedestrians and bikers a safer place to recreate, especially kids. Th allow parents to feel safer with kids on bikes. Please fund this project soon.
Red Electric Trail East of SW Shattuck Rd	Portland Parks	5	Given the lack of bike paths and sidewalks in Hayhurst we need a safe way for people to travel
Red Electric Trail East of SW Shattuck Rd	Portland Parks	5	Making this trail usable would be a huge benefit to people who walk (+/- with their dogs) plus bicyclists and their children to Hayhurst Elementary School. Pendleton Park is such a great resource for this area and bei The alternative to the RET is driving, walking, cycling, etc. in city streets, many of which are quiet or very bu time. I know because I live on Vermont St. directly across from Gabriel Park. Additionally, once the Alpenro measurably! Having a trail to avoid the madness just makes so much sense. I appreciate your consideration. Linda Kimbrough
Red Electric Trail East of SW Shattuck Rd	Portland Parks	5	Having a safe car-free walking or bike route for kids and families connecting to Hayhurst School and Pendle especially considering the development on the former Alpenrose property which will dramatically increase sidewalks or other safe walking/biking routes and this would be incredibly helpful and increase safety in th
Red Electric Trail East of SW Shattuck Rd	Portland Parks	5	SW has no sidewalks and only very few marked crosswalks. Having an option for safe walking paths to sche
Red Electric Trail East of SW Shattuck Rd	Portland Parks	5	This is within the vibrant and family friendly neighborhood of Hayhurst. Completing this work would provide the park and school.
Red Electric Trail East of SW Shattuck Rd	Portland Parks	5	Cameron Rd and Shattuck Rd are incredibly unsafe for pedestrians. There are no sidewalks and speeding is through SW Portland.
Red Electric Trail East of SW Shattuck Rd	Portland Parks	5	This would be particularly beneficial because there aren't sidewalks in this area and a lot of kids and famili this. There is going to be a big development of homes going up on the Alpenrose property and this would pr where there are currently no sidewalks in the area.
Red Electric Trail East of SW Shattuck Rd	Portland Parks	5	Having this trail in this neighborhood will improve the ability of kids to get to and from school. I really think a bumpy, patchy, muddy mess. I don't like on this road, but it is not condusive to walking or biking and it wa Fix fair ale court and put in the path and the project would be helpful.

ts of potholes that cars need to swerve around, cars need to vide safe, walking passage for all ages, including school infill goal - new homes, being built, more people, and families

enrose property, this trail will help make it safer for people not

on route for pedestrians and bicyclists. Since the developers of n, the city should make completion of this section of the already lents and other local services and institutions. Please make

This will anchor the neighborhood for safer movement and

nd others who use electric scooters, etc. Parents can walk being able to access it from the Red Electric Trail would be great. ousy; Vermont Street, for example, is non-stop traffic all of the prose Dairy site is developed, traffic is going to increase

dleton Park in the SW area is vital for increased safety, se car traffic in this neighborhood. We do not currently have the area.

chool and parks is the least we deserve.

ide valuable connection between areas of the neighborhood to

g is a problem. This project will provide a safe way to travel

nilies who walk to a neighborhood school would be able to use provide a safer walking/biking route for the population increase

k that the road (SW Fairvale Ct) could also be improved as it is would be silly to connect it to a brand new trail.

Project Name	Applicant	Support Rating	Comment
Red Electric Trail East of SW Shattuck Rd	Portland Parks	5	This is a long-promised project, one that will help provide the southwest side of town with an off-street bicy parts of the city, but they have received little support in the southwest side of town. This is a good step in er treatment as other parts of town. The project will eventually hook up to the region's bicycle trail, helping to
Red Electric Trail East of SW Shattuck Rd	Portland Parks	5	I live on a separate part of the red electric trail and my child attends Hayhurst. This trail would be a wonder bridge in Hillsdale and the safe access to Hillsdale has completely changed how often I visit the shops. I wi
Red Electric Trail East of SW Shattuck Rd	Portland Parks	5	I support this project as our neighborhood has a lack of sidewalks and off-street bicycle trails. The old rail park, as well as our community garden, and would provide a safe corridor for the children and families of th community assets. Also, given the impending development of the former Alpenrose Dairy site, any improve would have a significant impact in mitigating the new development's impact on traffic and neighborhood sa network of bicycle trails by helping to link us to Washington County next door and hopefully allow us Hayhu Fanno Creek Trail.
Red Electric Trail East of SW Shattuck Rd	Portland Parks	5	Not only would this provide an excellent and safe route to Hayhurst school, but also much better access to problems near the school and park. Moreover it would provide a link between downtown Portland and the When our kids went to Hayhurst they had to ride their bicycles on the street, this would have been a much b
Red Electric Trail East of SW Shattuck Rd	Portland Parks	5	I would like sideways or safe walkable spaces for myself, pets, and children. I do not feel safe walking on th drivers drive well over 50 miles per hour past my children who have to walk and bike to school. It's honestly
Red Electric Trail East of SW Shattuck Rd	Portland Parks	5	This is very important for myself and my family. I do not feel safe walking and biking with my children on the per hour on the roads in the Hayhurst neighborhood.
Red Electric Trail East of SW Shattuck Rd	Portland Parks	5	This is extremely important for our neighborhood children and neighbors.
Red Electric Trail East of SW Shattuck Rd	Portland Parks	5	Only 17% of Hayhurst streets have sidewalks. This is a critical safety and recreation trail for the community
Red Electric Trail East of SW Shattuck Rd	Portland Parks	5	Since it was built, I regularly use the Hillsdale pedestrian bridge that is part of the Red Electric trail. I see of Home Rec Center to ride bikes on the trail there. If completed, kids like mine could ride bikes from Hillsdal transportation. SW barely has any sidewalks; volunteer labor fills the gap by building and maintaining trails
Red Electric Trail East of SW Shattuck Rd	Portland Parks	5	Leverages private funds for a trail segment in the proposed Alpenrose redevelopment to extend the trail fur Routes to Hayhurst Elementary and connects to Pendleton Park. Situated in SW Portland that lacks sidewa many boxes and is worthy of being prioritized in Regional Flexible Funding.
Red Electric Trail East of SW Shattuck Rd	Portland Parks	5	This is just part of the Red Electric Trail which has several segments. The completed trail will link the weste Hillsdale, the South Waterfront and Downtown on a family friendly safe and desireable ride experience. We become minor issues. Metro transportation planning models have forecast a huge pent up demand for a sa Portland to downtown. We urge approval of this important link in the vision of a completed trail.

cycle trail. Off-street bicycle trails have been built in other ensuring that the southwest neighborhoods receive similar o improve that system.

erful addition to the neighborhood. I live near the new walking wholeheartedly continue to support this trail!

ilroad right-of-way lies next to our neighborhood school and the Hayhurst neighborhood to reach these important evements to the walkability and bikeability of our neighborhood safety. It is also a key piece in the plan to expand our region's nursters and SW Portland bicyclists to ride all the down to the

to Pendelton park and could alleviate chronic parking e Fanno Creek trail into Beaverton, thus a truly regional project. h better option.

the side of the busy streets or Shattuck and Cameron where sly terrifying.

he side of these busy streets. Cars routinely drive over 50 miles

ity.

others using it as well. Meanwhile, my family drives to Garden ale and Multnomah Village, for free fun, exercise, and actual ils. Thank you.

urther east in an established right of way. Supports Safe valks and bike lanes. The Red Electric Trail project checks so

stern edge of Portland and eastern Washington Coiunty to With the advent of electric bicycles, the hills of SW Portland safe continuous bicycle, ADA, and pedestrain route from SW

Project Name	Applicant	Support Rating	Comment
Red Electric Trail East of SW Shattuck Rd	Portland Parks	5	I grew up in Northeast Portland, where the streets were on a perfect grid with nice sidewalks on every block his commute to Salem, we noticed the lack of sidewalks and swore we would move back to the east side b Southwest, and my husband still commutes to Salem but we still struggle with the lack of sidewalks. My da cones out on our street to slow traffic and make people aware when the kids are out riding bikes, but it wour ride on to make the experience safer. We're interested in being able to ride our bikes further through South downtown, but this trail would help us get to many places in Southwest where we like to go such as Pendle Southwest feel less neglected.
Red Electric Trail East of SW Shattuck Rd	Portland Parks	5	We need more areas to safely bike and walk in SW Portland as there are few sidewalks. Thank you.
Red Electric Trail East of SW Shattuck Rd	Portland Parks	5	This has been long needed and with the developer across from shattuck offering to construct the portion of to not build off this momentum and get nearly double the benefit vs project costs.
Red Electric Trail East of SW Shattuck Rd	Portland Parks	5	The Hayhurst neighborhood is sidewalk-deficient and lacks proper stormwater facilities. Please invest in the to the excelent trail system along fanno creek. I am a resident of the Fanno Creek Headwaters watershed a natural resources and access to nature recreation. It used to be an old, unincorporated rural Multnomah C Portland has never upgraded the old county ditch and road infrastructure. so we lack safe sidewalks and h trail network. I love to walk with my dog but this area is inaccesable currently and covered in weeds.
Red Electric Trail East of SW Shattuck Rd	Portland Parks	5	SW Portland is notoriously difficult to bike commute from due to hills and lack of safe cycling routes into de the city something comparable to the Springeater corridor to allow for safe transit and recreation. For too le improvement projects are deployed to other neighborhoods. As a tax base I have no doubt that the west ha dollars are continually diverted away. It has gotten to the point where it feels as if the city is not working for and leave for other cities such as LO, Tigard and Beaverton
Red Electric Trail East of SW Shattuck Rd	Portland Parks	5	This seems like a very important connector for pedestrians in an area of Portland that does not have safe p
Red Electric Trail East of SW Shattuck Rd	Portland Parks	5	Excited about expanding biking path for my commute to work
Red Electric Trail East of SW Shattuck Rd	Portland Parks	5	Sw area needs safe access to areas to promote bike riding. SW lacks sidewalks as compared to other quadrants of the city and this would facilitate walking and biking
Red Electric Trail East of SW Shattuck Rd	Portland Parks	5	This would be an amazing connector for me and my family to make it to Fanno Creek from Hillsdale and he
Red Electric Trail East of SW Shattuck Rd	Portland Parks	5	I think this would be a great addition to the area!
Red Electric Trail East of SW Shattuck Rd	Portland Parks	5	Creating a safe low traffic bike commuting route easy to west from the river to Beaverton is very much need appealing to cyclists with fast cars and high traffic. Please support the red electric route!
Red Electric Trail East of SW Shattuck Rd	Portland Parks	5	The SW trails are an essential network of walking (and running) paths in SW, an area with very few sidewall connectivity that we just don't have right now, and Metro would be establishing that connectivity for a barg pieces holding up the development of a truly great, useful, and healthy transportation alternative for south
Red Electric Trail East of SW Shattuck Rd	Portland Parks	5	A safer alternative for pedestrians than high traffic streets in this area.
Red Electric Trail East of SW Shattuck Rd	Portland Parks	5	This is an important piece to the magnificent Red Electric Trail project, and one that would make cycling in

ock. When my husband and I moved to Southwest to be closer to before our kids learned to ride bikes. Turns out we love living in daughters just learned how to ride their bikes and we put traffic ould be really helpful to have bike trails or paths to walk on or thwest as a green alternative to driving. We take the bus leton Park. I think these trails would go far to helping

of trail on their property with the subdivision it would be foolish

this communite asset of a trail, in order to provide connectivity area and this upper reach of the watershed is underinvested in County that was later converted into the City of Portland. have very limited riparian buffers. Please invest in our local

downtown and beyond. This project would give the west half of long the west half of the city has watched as public alf of the city contributes the majority of tax funds but those or SW Portland at all. It may be time for all of us to pull up roots

pedestrian access

ng with designated safe areas.

elp make the Red Electric trail a reality

eded. Biking on Beaverton Hillsdale's highway is not safe or

Iks. Completion of the Red Electric would provide east-west gain. The small section of trail highlighted is one of the final thwest Portland.

in the challenging SW area much safer.

Project Name	Applicant	Support Rating	Comment
Red Electric Trail East of SW Shattuck Rd	Portland Parks	5	This is a critical bike connection on the west side. There is ample room to also include some soft surface o TRANSPORTATION FUN!!
			Northwest Trail Alliance could get involved in creating optional lines to supplement the main transportatio
Red Electric Trail East of SW Shattuck Rd	Portland Parks	5	The more non-car improvements we can make, the better!
Red Electric Trail East of SW Shattuck Rd	Portland Parks	5	This project will provide the very needed safe and walkable path for the SW community. Right now only 179 years I need to push my stroller and walk around the neighborhood in car lane which is not safe at all. And Hayhurst Elementary, from Shattuck Road. With the construction of Raleigh Crest Development, there will walk to school, instead of taking a car ride. This shall be prioritized, and can bring in bigger regional impact property, connecting to the Beaverton neighborhoods.
Red Electric Trail East of SW Shattuck Rd	Portland Parks	5	Priority shall be building the segment from Shattuck Rd to Pendleton Park, so at least school kids can walk And that demand will increase due to the development of Raleigh Crest. This will be a much needed safe ro low percentage of sidewalks.
Red Electric Trail East of SW Shattuck Rd	Portland Parks	5	SW PDX is desperately in need of safe routes for pedestrians, bicyclists, and wheeled devices to access. T walk to school and the park on the road. Teens, cyclists and low income populations need access to safe r alternative to the frenetic Beaverton Hillsdale Highway. Please remember our neighborhood when conside community, especially with the impending influx of 263 residences directly impacting this neighborhood th
Red Electric Trail East of SW Shattuck Rd	Portland Parks	5	The Hayhurst neighborhood has very few sidewalks. This trail would prvoided a much needed safe way for
Red Electric Trail East of SW Shattuck Rd	Portland Parks	5	I want to be able to walk this trail every day to be out in nature and improve my health.
Red Electric Trail East of SW Shattuck Rd	Portland Parks	5	This would be such a beneficial project for locals and especially all the kids in the area who walk to hayhur
Red Electric Trail East of SW Shattuck Rd	Portland Parks	5	A safer crossing at Shattuck is essential for pedestrians. This trail would provide an important connection I the long term effort to have a functional regional trail along the Red Electric route.
Red Electric Trail East of SW Shattuck Rd	Portland Parks	5	This project is extremely important. The Raleigh Crest development on the Alpenrose dairy property will bri continuation of the Red Electric trail into the neighborhood from the new development will provide a safe v very dangerous for pedestrians and cyclists. The Hayhurst neighborhood does not have sidewalks. The Rec the neighborhood and will be the only safe pedestrian/cyclist route between Beaverton and Portland in this
Red Electric Trail East of SW Shattuck Rd	Portland Parks	5	Vital to successful community building/connection
Red Electric Trail East of SW Shattuck Rd	Portland Parks	5	It is much wanted and needed!
Red Electric Trail East of SW Shattuck Rd	Portland Parks	5	SW Portland lacks sidewalks and urban trails like this are a KEY piece of infrastructure to ensure equitable across Shattuck (250+ homes) is breaking ground and this also will be key to ensuring safe neighborhood a
Red Electric Trail East of SW Shattuck Rd	Portland Parks	5	This project would make a great impact for families and neighbors of all ages living in and visiting this area
Red Electric Trail East of SW Shattuck Rd	Portland Parks	5	It will create a safe walking path for the students to get to and from school. There will be one path to take ir it safe
Red Electric Trail East of SW Shattuck Rd	Portland Parks	5	This is an important project to provide safe access to the school from the alpenrose development as well a think it is also a good use of funds to work towards more car free/low traffic routes through our region.

e options that are more mountain bike focused. LETS MAKE

ion line.

.7% of the Hayhurst neighborhood has sidewalk, and for three d my elementary school kid has no safe route to walk to ill be even more school age kids need a direct and safe route to ct since Raleigh Crest is building part of the trail along their

alk and bike directly and safely to Hayhurst Elementary School. e route for the Hayhurst neighborhood, which suffer from a very

There are only sidewalks on 17% of roads in our area. Kids e routes that are not shared with vehicles, especially as an dering the allocation of funds. It would greatly enhance our little I that will also be connected to this trail.

or children to get to school and across neighborhood.

urst/pendleton park

on between and within neighborhoods. It's an essential piece of

bring hundreds of new residents into the Hayhurst. The e way path to school for the neighborhood children. Shattuck is Red Electric Trail is extremely important for connectivity within his area.

le and safe access to schools and parks. Large development d access.

ea of SW Portland.

instead of there being many, and it can be maintained to keep

l as connecting the development to the overall community. I

Project Name	Applicant	Support Rating	Comment
Red Electric Trail East of SW Shattuck Rd	Portland Parks	5	I live along the proposed route of the RED ELECTRIC TRAIL, am an active volunteer with the HAYHURST NEI efforts to develop this historic route for safe local transportation of our many neighbors (especially as a Sa Walker's Guide to the historic route of the 'Red Electrics' through SW Portland" (this is posted on the SW Tr and have worked closely with our many neighbors, PBOT, and Portland Parks to help develop a "Safety First routes along our very unsafe (for pedestrians and bikers) secondary and main auto routes. Our area of the 75%) have no sidewalks so we are forced to walk or ride in the street and risk being hit by a car. We also streets. PLEASE SEE THE REPORT SUBMITTED BY SW TRAILS VOLUNTEERS for all of the pertinent details a project is but a part of the much longer REGIONAL ROUTE that will provide a 16-mile, family friendly, walkin Willamette River and downtown Portland a dream we've had for the past 30 years!
Red Electric Trail East of SW Shattuck Rd	Portland Parks	5	I think it's important for communities to be connected, safely while exploring nature and some learning ab neighborhood and school. It would really be appreciated if Portland Parks could partner with Hayhurst ele partner with the Hayhurst elementary garden club to help restore the trail with native plants and habitat.
Red Electric Trail East of SW Shattuck Rd	Portland Parks	5	Once again, institutional bias, even unintended ones, get in the way of pedetsrian and bike safety in SW an projects assumes ALL projects are on a flat grid with multiple choices in how to get somewhere - indeed, w SW is a broken cobweb of heavily-trafficked connectors, often going from one car-centric area to another; topography or highways and nearly all of these roads lack sidewalks. So, no, some projects do not go som projects getting no points for 'connecting to transit' have no transit service to connect to! Last, many of th and unpleasant; a project like this which AVOIDS them may be a higher benefit than a sidewalk along one. Please stop assuming we all live in SE Portland, and view projects in different areas holistically, and on the a dense urban grid.
Red Electric Trail East of SW Shattuck Rd	Portland Parks	5	This project provides a safe connection for pedestrians in SW Portland, where sidewalks, paths, and trails fanno creek trail to other trails that eventually lead to downtown Portland and the waterfront. The neighbor completed in the near future.
Red Electric Trail East of SW Shattuck Rd	Portland Parks	5	This is a very important project, and I urge you to please fund it. We have practically no sidewalks in our ne neighborhood to get to school and bus stops so they are not walking in the road (which is what they current provide a safe crossing across busy Shattuck Road, which has been shown in studies that most people are twice. We also have many elderly neighbors, people who are blind and walk with a white cane, and disable trail - and especially one that is ADA compliant. Additionally, I want to note that this is part of a larger regio so car dependent. People will feel inclined to ride bikes and walk more with this safe trail. I would safely bi wouldn't consider now because there are no bike lanes and it's not safe. Our roads are clogged with cars b important trail will reduce greenhouse gas emissions and help our earth. I wholeheartedly support this pro community, but all of the Metro area because it's part of a larger regional trail network. Please fund it!
Red Electric Trail East of SW Shattuck Rd	Portland Parks	5	I feel like Southwest Portland often gets neglected when it comes to the walk ability and rideability of our n area too, and they are underserved.

EIGHBORHOOD ASSOCIATION, and have actively supported Safe Route to Schools). Back in May of 2014 I wrote up "A Trails website). I am former President of SW Trails (for 5 years) "irst" route through SW Portland and avoid our very unsafe he City has very few sidewalks -- most of our streets (some so have very few crosswalks to help people safely cross our busy and our concerns. And remember that this construction king and cycling route from Garden Home east to the

about human history. It will be a wonderful addition to Hayhurst ementary to create an arboretum along the trail. Additionally,

and some areas of east Portland. The study behind these with multiple somewheres to get to!

r; other roads do not connect to each other, are interrupted by omewhere like a business district, or a school, or park. Many the connector roads - even if they have a sidewalk - are loud e. Same for cyclists.

eir OWN terms, rather than if they check boxes geared towards

s are sparse. The walkway is a critical piece in connecting the orhood fully supports this project and hopes to see it

neighborhood, and this will be a safe route for children in our ently do because there are no sidewalks). Additionally, this will re speeding on - even though the speed limit has been lowered led individuals who would greatly benefit from a safe paved ional trail plan, and we need this connectivity to help us not be bike to the grocery store with the addition of this trail, which I because it's unsafe to walk and bike on our roads. This super roject. It will make a huge positive impact, and not just for our

neighborhoods. We have lots of walkers and bike riders in this

Project Name	Applicant	Support Rating	Comment
Red Electric Trail East of SW Shattuck Rd	Portland Parks	5	It is needed. A whole neighborhood is being built on the alpenrose site (west end) and there will be kids that
Red Electric Trail East of SW Shattuck Rd	Portland Parks	5	The Red Electric trail would provide a much-needed non-motorized corridor between the school and Alpen enjoy a vibrant natural area that is currently not well accessible.
Beaverton Creek Trail: Merlo Road Improvements	Beaverton	1	There are already sidewalks on Merlo, and the travel lanes extra wide, surely striping could accomplish add
Beaverton Creek Trail: Merlo Road Improvements	Beaverton	1	This road already has sidewalks, while much of Aloha does not. I would prefer sidewalks being added to mo already has sidewalks.
Beaverton Creek Trail: Merlo Road Improvements	Beaverton	2	build a cheap sidewalk along here instead just something functionable and safe. doesn't need a huge amo
Beaverton Creek Trail: Merlo Road Improvements	Beaverton	3	I urge decision-makers to recognize the critical need for a crosswalk at the intersection of SW Merlo Rd and students, and staff in the area. This intersection is frequently crossed by students, educators, and resident significant risks. Vehicles often fail to yield to pedestrians and routinely travel at speeds exceeding 30 mile crosswalk would greatly improve safety and promote a more pedestrian-friendly environment for all.
Beaverton Creek Trail: Merlo Road Improvements	Beaverton	4	This is a much needed trail section to connect our beautiful nature park and regional trail resources to the r by bike) the Westside and Beaverton Creek trails at this location, and that infrastructure can easily suppor opportunities to so many more families in the neighborhood to enjoy such a wonderful Beaverton resource
Beaverton Creek Trail: Merlo Road Improvements	Beaverton	4	Improving pedestrian flow to the MAX is great
Beaverton Creek Trail: Merlo Road Improvements	Beaverton	5	This is a critical link between the Westside Trail and Merlo MAX station and all neighborhoods west of 170th Elementary school. We would like to ride our bikes on the westside trail, but don't do it, because we don't f trucks drive at very high speeds, making it feel incredibly unsafe. Not only this there are often kids walking a and to Merlo High School. I am very much in support of funding this critical link for people walking and bikin
Beaverton Creek Trail: Merlo Road Improvements	Beaverton	5	This community deservers to have better walking and biking infrastructure!
Beaverton Creek Trail: Merlo Road Improvements	Beaverton	5	This would be a nice connection!
Beaverton Creek Trail: Merlo Road Improvements	Beaverton	5	I come to this area frequently, and filling this trail/connectivity gap would go a long way toward improving a and all pedestrians, to this important natural area. This is a no-brainer. Please fund it!
Beaverton Creek Trail: Merlo Road Improvements	Beaverton	5	This would provide a critical extension of the Beaverton Creek Trail that would connect schools, residential County has a planned complete street improvement project on 170th Ave that would bring sidewalk to this
Beaverton Creek Trail: Merlo Road Improvements	Beaverton	5	This is a great project to provide access to an elementary school and a trail system.
Beaverton Creek Trail: Merlo Road Improvements	Beaverton	5	This link between Trimet, Waterhouse Trail and the alternative high school, as well as the developing areas transportation in this area. Please help fill this need by funding this project.
Beaverton Creek Trail: Merlo Road Improvements	Beaverton	5	It would make non-auto life in the area more pleasant
Beaverton Creek Trail: Merlo Road Improvements	Beaverton	5	would fill a gap for biking, walking, access to transit. So important. Connects to longer trail lengths. Pleas

nat need to get to the elementary school (east end.)

enrose development. Additionally, it will help our community

dding bicycle lanes.

nore areas of Aloha before adding a trail to an street that

nount of effort put into it.

nd SW Merlo Drive to enhance safety for community members, ents, but the lack of a designated pedestrian crossing creates les per hour, which makes crossing unsafe. Installing a

ne nearby neighborhoods. I regularly use (at least twice a week oort more users. I think this additional trail section will open up ce and get exercise in the process.

Oth. My family and I live just west of 170th, near Beaver Acres t feel safe accessing it along this stretch of roadway. Cars and g along this stretch to get to Beaver Acres Elementary School king. Thank you.

access for families and people without cars, as well as bikers

ial areas, parks, and commercial amenities. Washington is connection.

as west of 170th Ave, have generated more demand for active

ase build!

Project Name	Applicant	Support Rating	Comment
Beaverton Creek Trail: Merlo Road Improvements	Beaverton	5	I support the completion of a multi-use path to complete this trail. It is important to have a robust and safe
Beaverton Creek Trail: Merlo Road Improvements	Beaverton	5	This project would greatly help the student at the Merlo Station Campus who travel by foot and bike from th and include a crosswalk/signal at the intersection of Merlo Rd and Merlo Dr.
Beaverton Creek Trail: Merlo Road Improvements	Beaverton	5	they should do it because when I ride this I feel very unsafe and this multipurpose road will be very helpful, and they should make this now because I don't wanna wait three more years for this to come when the idea merlo from the apartments so people are constantly running across the roads. also this road improvement
Beaverton Creek Trail: Merlo Road Improvements	Beaverton	5	ooh boy, oh boy. merlo really needs this road improvement. I feel very unsafe super close to the cars when please!
Beaverton Creek Trail: Merlo Road Improvements	Beaverton	5	Merlo Station HS is on Merlo Dr, off of Merlo Rd, and we have a lot of students who take transit, including yo this road safer for them is a plus. We also love to use the Tualitin Nature Park as a place for students to gain any safe travel we can provide for students, the better. Beaver Acres elementary students also use this path experience for our students.
Beaverton Creek Trail: Merlo Road Improvements	Beaverton	5	This is a very dangerous road and dark duing the Winter months. We have Merlo CommunitySchool at SW M drive fast, any improvements would be greatll appreciated for our studnets.
Beaverton Creek Trail: Merlo Road Improvements	Beaverton	5	For bike traffic a connecting lane to the Augusta Ln bridge would truly complete the trail. 170th is quite narr provides a way for bikes to avoid the rest of narrow, high speed 170th even if it is out of the way for some de
Beaverton Creek Trail: Merlo Road Improvements	Beaverton	5	There should be marked crosswalks and a signal at the corner of Merlo Drive so students can access the Me Road. We have a number of students who live in the apartment complex there, as well as students who wal
Beaverton Creek Trail: Merlo Road Improvements	Beaverton	5	Great project.
Beaverton Creek Trail: Merlo Road Improvements	Beaverton	5	Can we widen Merlo Road to 5 Lanes from 170th to 158th. Eliminate Railroad Crossings to a Grade Separat
Beaverton Creek Trail: Merlo Road Improvements	Beaverton	5	This will help people get downtown on the future parts of the Beaverton Creek Trail, making the entire area i
Beaverton Creek Trail: Merlo Road Improvements	Beaverton	5	This stretch is not bike-friendly, so it would be good to complete an update to help make better connection
Beaverton Creek Trail: Merlo Road Improvements	Beaverton	5	If this segment and 170th are both improved with protected bikes lanes, Aloha will finally have a safe bikew 185th (high speed arterial) or 170th (lower speed narrow road with no sidewalks, let alone bike lanes).
Beaverton Creek Trail: Merlo Road Improvements	Beaverton	5	Merlo is a nightmare to bike on for my daily commute. Please support this project and make it more pedest
Beaverton Creek Trail: Merlo Road Improvements	Beaverton	5	This is a short street, but it feels incredibly dangerous on a bicycle. And yet, it's the only semi-feasible east- Park. If this is completed, it would create a safer connection west into the neighborhoods and towards Hills connectivity is dramatically improved as well.
Beaverton Creek Trail: Merlo Road Improvements	Beaverton	5	GREAT PROJECT - Looking forward to this gap being closed in the off-street path and trail network. Thank yo

e area for people to walk, bike, and transit.

the Merlo Max Station to the school. Please fund this project

I, not towards only me but others. I will be very happy with this ea is so amazing. also they should make a cross walk going to nt will be the best. love yall

n riding my bike. make this happen!!!, if not now. do it sooner

young parents with their children. Anything we can do to make ain outdoor field experience in our life-sciences courses. Again, ath. Please support these projects to provide a better

Merlo, students are often walking from the Max to school, cars

arrow passing by the school. Fortunately the Augusta Ln bridge destinations.

Merlo Station Campus safely from the south side of Merlo alk from or take Max rather than district buses.

rated Overpass. Cause MAX is a Very Frequent Service.

a more walkable and bikable

ons for riders.

eway. Currently the options are: TV Hwy (high speed highway),

strian/bike friendly!

st-west route from the Westside Trail and Tualatin Hills Nature llsboro. By connecting with the Westside Trail, the regional

you.

Project Name	Applicant	Support Rating	Comment
Beaverton Creek Trail: Merlo Road Improvements	Beaverton	5	This is an example of those low hanging fruit that can have a big impact. Merlo is currently a fast, dangerous project would help improve access to dense neighborhoods, employment, and schools. It would connect w investments we've made will benefit. There's a gap in our safe bike network between Aloha and Beaverton, between them.
Beaverton Creek Trail: Merlo Road Improvements	Beaverton	5	I regularly ride my bike in this area and I concocted a weird route through neighborhoods specifically to avor station and the Augusta street footbridge over Beaverton Creek. Most people are not willing to go blocks ou sidewalk. Filling this gap and making the Augusta bridge more accessible would be a huge improvement for
Beaverton Creek Trail: Merlo Road Improvements	Beaverton	5	Washington County's greatest need for bike/ped infrastructure is in East/West connections. Routes to concurrently.
Beaverton Creek Trail: Merlo Road Improvements	Beaverton	5	This is a valuable trail link in so many ways, especially with 170th improvements (hopefully) also on the wa
Beaverton Creek Trail: Merlo Road Improvements	Beaverton	5	This would be a welcome connector from the MAX and Nature Park westward to 170th. Augusta is a nice bio
Beaverton Creek Trail: Merlo Road Improvements	Beaverton	5	I have been a volunteer in the THPRD for over 20 years. I especially volunteer at the Tualatin Hills Nature Pa Hills Nature Park. I have been a strong advocate of the trail network and have run/walked many of the trails Trail will be a huge benefit to the community. I look forward to connected safe Beaverton Creek Trail.
Beaverton Creek Trail: Merlo Road Improvements	Beaverton	5	Closing the gaps isn't necessary way to create safe passage for pedestrians and bicyclists in our communitithe road.
Beaverton Creek Trail: Merlo Road Improvements	Beaverton	5	This is an important connection between local schools, businesses, housing, the Nature Park, and the region would serve a diverse neighborhood.
Beaverton Creek Trail: Merlo Road Improvements	Beaverton	5	Can we widen this to 5 Lanes & a Roundabout on Merlo @ 170th?
Beaverton Creek Trail: Merlo Road Improvements	Beaverton	5	Put a Traffic Signal on Merlo Road at Merlo Drive
Beaverton Creek Trail: Merlo Road Improvements	Beaverton	5	Put a Roundabout on Merlo Road at 170th & widen 170th to 5 Lanes from Baseline to Alexander Street
Beaverton Creek Trail: Merlo Road Improvements	Beaverton	5	Build a Light Rail Bridge over Merlo Road. So the Intersections at a Bus Yard will stay Coordinating's or a Ter
Beaverton Downtown Loop: SW Hall Blvd – 3rd St to 5th St	Beaverton	1	Why on earth is this one block being prioritized when the surrounding area and crossings for Farmington an safer crossings? This block of beaverton already feels pretty safe so this feels like a HUGE waste of money.
Beaverton Downtown Loop: SW Hall Blvd – 3rd St to 5th St	Beaverton	1	Hard to find value in this as sidewalks and bike lanes exist.
Beaverton Downtown Loop: SW Hall Blvd – 3rd St to 5th St	Beaverton	2	I'm supportive of bike/ped improvements in downtown Beaverton but this seems extremely expensive for th
Beaverton Downtown Loop: SW Hall Blvd – 3rd St to 5th St	Beaverton	2	This seems really expensive for a very short segment. There are already sidewalks and a bike lane at this se would then dump cyclists right back onto the road after two blocks. Is it a part of a much bigger project? Are doesn't make a lot of sense to me.

us, and unpleasant road for people outside of cars. This well to the existing trail network, meaning the previous n, and this would start to build a good, safe connection

void riding on SW Merlo Road between the Merlo/158th MAX out of their way—they'll drive instead, or ride on the (narrow) for people walking and biking in Washington County.

onnect Hillsboro to Portland are frustratingly disconnected

vay.

picycle connection too with the new bridge in place.

Park, where I am current chairperson of the Friends of Tualatin ils. I feel completing another section of the Beaverton Creek

nity. Those safe passages give alternatives for people being on

gional trail. It's a key gap to fill in the existing trail network. It

emporarily Robot Sensors AI

and TV highway are just blocks away and desparately need

the space.

segment, I don't see why this would be the first priority. It Are the other segments under construction already? This

Project Name	Applicant	Support Rating	Comment
Beaverton Downtown Loop: SW Hall Blvd – 3rd St to 5th St	Beaverton	4	Good idea.
Beaverton Downtown Loop: SW Hall Blvd – 3rd St to 5th St	Beaverton	4	I think we need clear cross walks over anything at this stretch of Hall blvd, especially in the area between infrastructure. Spend the money elsewhere where there is no infrastructure for bikes and pedestrians
Beaverton Downtown Loop: SW Hall Blvd – 3rd St to 5th St	Beaverton	5	This can be a key project to demonstrate the value of the complete Loop project and jumpstart that effort
Beaverton Downtown Loop: SW Hall Blvd – 3rd St to 5th St	Beaverton	5	I think this could be one of the most important, impactful projects on this list to demonstrate our regional could be an example of what's possible for others to follow.
Beaverton Downtown Loop: SW Hall Blvd – 3rd St to 5th St	Beaverton	5	The Loop is one of the most exciting regional projects in development! This portion of Hall is not as safe a library, farmers market, and numerous other services people need on a daily basis.
Beaverton Downtown Loop: SW Hall Blvd – 3rd St to 5th St	Beaverton	5	This project is essential to saving lives and improving quality of life in Beaverton. Downtown Beaverton is long pedestrian delay at intersections, and a built environment that is entirely hostile to active transporta unacceptable situation.
Beaverton Downtown Loop: SW Hall Blvd – 3rd St to 5th St	Beaverton	5	This project is essential to both person safety, but also the economic vitality of the Downtown area.
Beaverton Downtown Loop: SW Hall Blvd – 3rd St to 5th St	Beaverton	5	I support this project but wish it was for a larger stretch! It sounds amazing and beneficial to our commun
Beaverton Downtown Loop: SW Hall Blvd – 3rd St to 5th St	Beaverton	5	Anything to improve access and walk ability to downtown Beaverton is good!
Beaverton Downtown Loop: SW Hall Blvd – 3rd St to 5th St	Beaverton	5	This project would greatly increase the walkability and bikeability of downtown Beaverton, as well as incr
Beaverton Downtown Loop: SW Hall Blvd – 3rd St to 5th St	Beaverton	5	I thought the Phase 1 is on Watson Street between Milikan Way to 1st Street. Downtown Beaverton does in Crossing Replacement. We need wider sidewalks and Bike Lanes.
Beaverton Downtown Loop: SW Hall Blvd – 3rd St to 5th St	Beaverton	5	This project will help be a catalyst for the downtown loop
Beaverton Downtown Loop: SW Hall Blvd – 3rd St to 5th St	Beaverton	5	This area gets a lot of bike and pedestrian traffic and it would be great to improve it for those users.
Beaverton Downtown Loop: SW Hall Blvd – 3rd St to 5th St	Beaverton	5	This is a highly-used walkway already; improvements will be noticed by many.
Beaverton Downtown Loop: SW Hall Blvd – 3rd St to 5th St	Beaverton	5	I live in Central Beaverton, and travel by walking or biking to downtown at least a few times every week. I a so that my young children and I will feel safer and more connected to our Beaverton community through r Beaverton. My young children are just starting to learn to ride bikes, and this Downtown Beaverton Loop F and accessible community than I ever imagined in our car-centric society. When my children are older I w independently riding their bikes and exploring our beautiful Beaverton downtown (Library, Parks, Farmer's invest in and complete this project for them and their entire generation of Beaverton residents.
Beaverton Downtown Loop: SW Hall Blvd – 3rd St to 5th St	Beaverton	5	I live and work in downtown Beaverton. I commute primarily by walking or biking. My husband and I would it feel unsafe in certain seasons/weather. This project is one I am very excited. A commitment to improvir emissions is an important step.

BHH and Canyon. I think instead of adding raised

l shift away from prioritizing cars in our downtown areas. This

s it needs to be and can provider safer access to the park,

currently deadly because of high vehicle speeds, dangerously ation. This project is one small step toward improving this

nity.

reasing safety and efficiency

need a Major Makeover. New Traffic Signals and Railroad

am so excited for this Downtown Loop project to be completed, more easily walkable/bike-able infrastructure in Downtown Project gives me such hope that they will live in a more open vill feel more secure in the knowledge that they will be safe s Market, Arcade, Restaurants, Performing Arts Center) if we

l love to bike more often but the lack of dedicated lanes makes ng safety and access for transportation with less carbon

Project Name	Applicant	Support Rating	Comment
Beaverton Downtown Loop: SW Hall Blvd – 3rd St to 5th St	Beaverton	5	I wouldn't call A green line on a map an image of what the project will look like. You would get more suppor planning to do. I don't like the idea of having bicycles and people in one area. Will there be lines to differen going to be allowed? (An accident waiting to happen)
Beaverton Downtown Loop: SW Hall Blvd – 3rd St to 5th St	Beaverton	5	Very supportive of this work for the loop project!
Beaverton Downtown Loop: SW Hall Blvd – 3rd St to 5th St	Beaverton	5	Downtown Beaverton's accessibility should be a priority
Beaverton Downtown Loop: SW Hall Blvd – 3rd St to 5th St	Beaverton	5	We need 100 more projects like this, that are dedicated people and bike only spaces. Nothing improves the
Beaverton Downtown Loop: SW Hall Blvd – 3rd St to 5th St	Beaverton	5	The total project cost shows just over \$5M, but the full build-out of the Loop is much more than that, poten of the project. With this phase complete, Hall Boulevard would be fully reconstructed between 5th to 1st, c
Beaverton Downtown Loop: SW Hall Blvd – 3rd St to 5th St	Beaverton	5	Why not all the way to Broadway? Very short.
Beaverton Downtown Loop: SW Hall Blvd – 3rd St to 5th St	Beaverton	5	I regularly ride my bike from Bethany to the Beaverton Farmers Market, and this portion of Hall is part of my This portion of Hall Blvd is a much needed improvement to the downtown Beaverton area. While of course once, even a small piece of it would be amazing. Yes. Do it.
Beaverton Downtown Loop: SW Hall Blvd – 3rd St to 5th St	Beaverton	5	Cars go way too fast here. I would love safer infrastructure around the library so that my 6 year old can safe
Beaverton Downtown Loop: SW Hall Blvd – 3rd St to 5th St	Beaverton	5	The Beaverton Loop project would be pivotal in our access to downtown Beaverton, including while frequer shops. Beaverton has so much to offer but getting to downtown is difficult and unsafe with the larger highw
Beaverton Downtown Loop: SW Hall Blvd – 3rd St to 5th St	Beaverton	5	The loop project is a key project for making downtown Beaverton more accessible and economically strong to our area. This starting project will help be a demonstration and a catalyst for what we can do to improve our downtow cars.

ort if there was an architectural rendition of what you are entiate people from bicycles. Are electric bicycles and scooters

the quality of life in a city more.

entially higher than \$100M. This is completing one more phase , completing a major portion of the Loop.

ny route from the market back to Millikan for my journey home. e I'd love to see the whole downtown loop project funded at

fely ride to and from the library.

enting the farmers market and downtown restaurants and ways running through.

ong. It will also help build out a badly missing safe bike network

towns into places that everyone can feel safe, not only those on

Project Name	Applicant	Support Rating	Comment
Beaverton Downtown Loop: SW Hall Blvd – 3rd St to 5th St	Beaverton	5	Dear City of Beaverton We do agree everything you said it before. Downtown Beaverton Streets on Hall & Watson both need a Maj many accidents. Starting on Phase 1 on Watson between Millikan Way to First Street. Extension to Millikan Way to Lombard or more. Downtown Beaverton Area is Unwelcoming & Dangerous to lots of Traffic. We need to make things Welcon We need Wider Sidewalks for Pedestrians, Bike Lanes on Green Paint, Additional to Streetlights & Trees. It Intersections & Rebuild Railroad Crossings. Both of them are Outdated & it needs a New Upgrading. Quiet Gates & Side Lights for Vehicles. Add a New Cantilever on the Leftside on Watson approaching Farmingtor trucks don't hit that crossing. Both on Hall & Watson needs to be rebuild with New Signals in a different sp We would like to Eliminate Railroad Crossings to Bridges or Tunnels. Unfortunately it won't be anytime soo Life's over Freight or Passenger Trains. Someday in the future is to change Farmington & Canyon Road into It always causing Major Problems & Heavy Traffic Congestions. Can Train Preempts to the Intersection be I will Eliminate Dangerous Railroad Crossings. We are looking forward to hearing from you to start on Construction in January 2027. I Appreciate, Thank You
Beaverton Downtown Loop: SW Hall Blvd – 3rd St to 5th St	Beaverton	5	Can we change Farmington and Canyon Road into a One Way Street Couplet between Hocken to Highway Road to be Westbound Traffic Only. Having 4 Travel Lanes with Transit & Right Turns in the Right Lane. We Separation Only 100%. Either Build a Bridge or Tunnels, in order to Ease Congestion, Saving Life's & Improv in the Future.
Beaverton Downtown Loop: SW Hall Blvd – 3rd St to 5th St	Beaverton	5	Pair this with some cheap demonstration improvements to complete the corridor and make this more con loop.
Beaverton Downtown Loop: SW Hall Blvd – 3rd St to 5th St	Beaverton	5	Can we Permanently Eliminate All Railroad Crossings? 100% to be replaced to a Grade Separated Bridges Trimet Trains. We don't want anyone to Die.
Beaverton Downtown Loop: SW Hall Blvd – 3rd St to 5th St	Beaverton	5	Construction will start Breaking Grounds for Downtown Beaverton Makeover in 2027 We need Wider Sidewalks and Bike Lanes.
Beaverton Downtown Loop: SW Hall Blvd – 3rd St to 5th St	Beaverton	5	5th Street needs 3 Lanes, One Travel Lane in each direction with a Center Turn Lane. Additionally a Flashir bottom.
Beaverton Downtown Loop: SW Hall Blvd – 3rd St to 5th St	Beaverton	5	Traffic Signals on each Block with a Automatic Walk Signals & Leading Pedestrian Intervals before Vehicles
Smart SW 185th Avenue ITS and Better Bus Project	Hillsboro	1	Do not use ai. This only ends badly when you let ai take over infrastructure

ajor Makeover. It is a Dangerous Intersection that involves so

rd & Hall can be a Last Project. It will expect up to 5 to 10 Years

oming & Freindly.

It will also include Bus Shelters & Rebuild to Traffic Signal et Zones on Freight Trains is OK as long is we add a Pedestrian on. On Hall Railroad Crossings is to add a Guardrails so heavy spot on Foundation. It should be moved next to a Sidewalk.

oon & it's Very Expensive. It's Very important to Save Humans to a One Way Street Couplet between Hocken to Highway 217. e Removed & to install a Light Rail Bridge over Hall Blvd. Which

ay 217? Farmington Road to be Eastbound Traffic Only & Canyon e would also like to Eliminate All Railroad Crossings to Grade roving the Environment. That should be a better Traffic Flowing

ontinuous/ impactful and really showcase the future of the

es Only. Cause we want everybody to be safe around Freight or

ning Yellow arrow sharing on Steady Yellow. Green Arrow on the

les get a Green Light.

Project Name	Applicant	Support Rating	Comment
Smart SW 185th Avenue ITS and Better Bus Project	Hillsboro	1	Al will cost infinitely more in the long term via water and energy shortages. Please don't steal more of our li likely continue growing crowded anyway. This isn't a sustainable decision. Sustainability means creating a transportation. That will ultimately decrease traffic on the streets and contributes to a greener society so This is a step backwards and doesn't reflect the Oregon I grew up in.
Smart SW 185th Avenue ITS and Better Bus Project	Hillsboro	1	Al powered ?? Seriously? Stop wasting tax payer money on hype. Build better infrastructure to support non This intersection is a nightmare to cross on foot or bike. "Al" will not help with this.
Smart SW 185th Avenue ITS and Better Bus Project	Hillsboro	1	Red light cameras increase accidents. This is a waste of money when a more permanent overpass solution the permanent solution.
Smart SW 185th Avenue ITS and Better Bus Project	Hillsboro	1	Max has disrupted every intersection since its inception. You should have built Max to go under or over the the best alternative.
Smart SW 185th Avenue ITS and Better Bus Project	Hillsboro	1	Inis is not a good project to spend our hard earned tax dollars for the following reasons. High Initial Investment: Implementing ITS requires significant upfront costs for infrastructure like sensors, cameras, data processi Ongoing Maintenance: Maintaining and upgrading these systems can be expensive, including regular repairs, replacements, and se Financial Burden: These costs can be a significant financial burden, especially for cities or regions with limited budgets. 2. Privacy Concerns: Data Collection and Surveillance: ITS systems collect vast amounts of data about vehicle movements and potentially individuals, raising com- personal information. Data Security Risks: The large volumes of data collected by ITS systems are vulnerable to cyberattacks and data breaches, pote 3. Security and Reliability Issues: Technical Glitches and Malfunctions: Like any digital system, ITS are susceptible to technical glitches and malfunctions, which can disrupt traffi Software Flaws in connected vehicle systems and ITS infrastructure can create security vulnerabilities and Cyberattacks: ITS systems are increasingly targets for cyberattacks, which could lead to traffic disruptions, accidents, or Interoperability Problems: Different ITS systems and technologies may not be designed to work together, leading to compatibility issues Reliance on Technology: ITS systems are heavily reliant on technology, and any failure or disruption of that technology could lead to 4. Other Challenges: Public Acceptance of ITS technologies can be a challenge, particularly if there are concerns about privacy of Redulatory Hurdles:

limited resources just to power a street that will more than a street that is more walkable and caters to public something Oregon has aspired to for my whole youth and 20's.

on-car-oriented travel, such as separated bike and ped paths.

on has been identified. I would prefer to move directly toward

ne intersections. I still believe that going over the intersection is

sing centers, and communication networks.

software updates.

oncerns about constant surveillance and potential misuse of

tentially compromising sensitive information.

fic flow and create chaos.

d potentially lead to system failures.

or even compromise critical infrastructure.

sues and reduced effectiveness.

to significant problems.

y or security.

Project Name	Applicant	Support Rating	Comment
Smart SW 185th Avenue ITS and Better Bus Project	Hillsboro	1	Machine learning typically happens through trial and error often requiring hundreds of thousands of error Considering this is only a short-term stop gap measure you will get the worst performance out of the AI. G will be difficult as well. Tech companies are also infamous for burying in the details of their terms and cor make more sense to get rid of the light on stepping stone and make a new road in the newly developing ar too close to baseline and doesn't allow many people to make a left hand turn if they're traveling northbou
Smart SW 185th Avenue ITS and Better Bus Project	Hillsboro	1	This was supposed to be a survey. One multiple choice question? If you don't even know how to create a millions of dollars wisely?
Smart SW 185th Avenue ITS and Better Bus Project	Hillsboro	1	Stop letting developers destroy the forest lands and make buildings on them and make the area more co Walker and built many many buildings that are causing all the congestion. How about NO more buildings
Smart SW 185th Avenue ITS and Better Bus Project	Hillsboro	1	What a waste of money. SW 185th avenue needs a cycle track and a light rail line; instead, you're proposi measure. Stop wasting our time and the region's resources on this BS.
Smart SW 185th Avenue ITS and Better Bus Project	Hillsboro	1	There is a lot of traffic on 185th and Baseline during a considerable number of hours of each day. This pro drivers and pedestrians.
Smart SW 185th Avenue ITS and Better Bus Project	Hillsboro	1	This sounds like a huge waste of 4.5 million dollars. Trimet is already losing billions of dollars a year. Thro
Smart SW 185th Avenue ITS and Better Bus Project	Hillsboro	1	Too expensive, minimal benefit. Let TriMet fund it.
Smart SW 185th Avenue ITS and Better Bus Project	Hillsboro	1	Get rid of the light rail. People are afraid to ride it
Smart SW 185th Avenue ITS and Better Bus Project	Hillsboro	1	the ridership is down 40% and so reduce the trains by 40%. Move the train stop away from 185th to keep down.
Smart SW 185th Avenue ITS and Better Bus Project	Hillsboro	2	Move the rail line to go above or below the street then your traffic congestion issues will be solved. The M
Smart SW 185th Avenue ITS and Better Bus Project	Hillsboro	2	Why waste money on this when you already know you need to rebuild the bridge that is next to 185th to go maintain all this high end equipment and the cost of ai associated with it.
Smart SW 185th Avenue ITS and Better Bus Project	Hillsboro	2	I would prefer to see money spent to raise the road or lower the max tracks to eliminate the jams at this ir not bus riders. Metro funding from car registration being applied to bus transportation feels like a misuse
Smart SW 185th Avenue ITS and Better Bus Project	Hillsboro	2	I'm leary of the fact that it is controlled by AI. Why does it have to be so fancy? And just what is " Transit S approaching, AI is going to interrupt traffic to let the train go through? That doesn't sound cool.
Smart SW 185th Avenue ITS and Better Bus Project	Hillsboro	2	I see nothing in this project that will help walkers or bikers. We should focus more on non-car issues in th
Smart SW 185th Avenue ITS and Better Bus Project	Hillsboro	2	A more needed solution is to elevate max line higher like Richmond BC's light rail lines so vehicle traffic a
Smart SW 185th Avenue ITS and Better Bus Project	Hillsboro	2	Why? So Tri-Met can run faster buses? If we want to improve public transportation, then we should run a l bus lines at TV Hwy, Cornell, Walker, Rock Creek Blvd, and West Union. Hop on and hop off for shoppers additional transit to Quatama MAX lines.

rs to get good at the job you're trying to program it for. Given that it's an emerging technology finding people to repair it nditions ways to steal data from the general public. It would rea now that the greenhouses are gone. Stepping stone is just und on 185th.

relevant survey why should I trust you knowing how to spend

ongested. All the beautiful trees and parks were destroyed on s? Prevention is the key.

ing this? No. This is milquetoast. This is a useless half-

pject would help ease the congestion and make it safer for

wing more money at it, will not fix it.

the speed of the train up. Stopping there makes the train slow

AX makes that intersection extremely unsafe.

o over it. These figure also do show what the upkeep will be to

ntersection. I also prefer to improve the experience for drivers, of funds.

Signal Priority"? Does that mean that every time a train is

e area.

and light rail line do not have to stop and wait for each other.

light rail from TV Hwy to PCC Rock Creek. Connect it to Tri-Met at Tanasbourne, students at Westview and PCC, and

Project Name	Applicant	Support Rating	Comment
Smart SW 185th Avenue ITS and Better Bus Project	Hillsboro	2	185th Ave. in Washington County has developed into one of the majou county roads in the area. The traffic Farmington Road. The multitude of traffic signals on 185th have not been aligned with others within the rou would include that all traffic signals would be programmed to permit as much constant traffic flow as possimanagement. I believe other cities/planners have done this in many other locations. being used but I have not seen any positive result. The area from NW Rock Creek to Baseline has so many either south or north bound. Washington County, Hillsboro and Beaverton have permitted extensive dev traffic improvements. The subject of public transportation in the area of Washington County is nearly non-relative rapid trips and many people actually used the system. One just needs to look at any Tri-Met bus or that the Tri-Met system in the region is a failure! In short, this Smart 185th Avenue Project will be studied construction that will start, the project will be obsolete due to technology advancements and the planners like is like hearding cats! I have purchased property more than fifty years ago and have seen the developm has worked on many utility, road and traffic projets in the past. I am not optomistic about this.
Smart SW 185th Avenue ITS and Better Bus Project	Hillsboro	3	It sounds interesting but I don't understand the AI element of this project and why that is needed for traffic
Smart SW 185th Avenue ITS and Better Bus Project	Hillsboro	3	The turning light facing West / turning south is almost always stalled due to the Max crossing. Turning right line.
Smart SW 185th Avenue ITS and Better Bus Project	Hillsboro	3	giving the bus's more access to the road would push cars back more in the right away
Smart SW 185th Avenue ITS and Better Bus Project	Hillsboro	3	please stop prioritizing the mostly empty transit system at the periphery of metro every time my car stop count the cars" game and usually its 3:1 cars vs people in transit, and frequently transit is totally empty!
Smart SW 185th Avenue ITS and Better Bus Project	Hillsboro	3	Especially the left turn onto baseline. It literally is green for 4 seconds. Traffic get supper clogged up there b
Smart SW 185th Avenue ITS and Better Bus Project	Hillsboro	3	No cameras
Smart SW 185th Avenue ITS and Better Bus Project	Hillsboro	3	Good to help light signals be intertwined but This seems like you are just kicking the can down the road for t shocking to find out that the traffic signals are not tied to get her in some way. Why was the better red line p development fees charged to the panzer nursery redevelopment project to help pay for the bridge anyways
Smart SW 185th Avenue ITS and Better Bus Project	Hillsboro	3	Is it fair for the City of Hillsboro to promote this via email blast (Mar 31, 2025, 10:36 AM) and web sites sayi government entity to endorse. See https://content.govdelivery.com/accounts/ORHILLSBORO/bulletins/3d factor due to the City of Hillsboro promoting its own local ones only.

fic management is essentially a failure from north of HWY 26 to route. A program to make 185 the major traffic path in this area ssible! This should be an extensive case study in traffic

I have heard of some coordinated projects that are ny signals but there is no real effort to permit a flow of traffic evelopment in the area (region) with no additional significant in-existant. I used to use Tri-Met prior to the MAX system with or MAX train at nealy any time of the day of the week to note ied for several years, designed and after another ten years rs realizing that directing people to do something they do not oment occur. I am also a Registered Professional Engineer that

c signals.

ht onto 185th from Baseline is always backed up due to the Max

ops for the max we play the "count the metro passengers, vs.

e because ony 2-3 cars can make it thru.

or trimet bridge that was to be built 20 yrs ago. It's also kind of e project before a bridge?! Side question why wasn't there ys?

lying "Voice Your Support"? It does not seem appropriate for a 3d91cbd. Please do not allow the number of comments to be a

Project Name	Applicant	Support Rating	Comment
Smart SW 185th Avenue ITS and Better Bus Project	Hillsboro	4	I am very concerned about the dedicated bus lane that is mentioned but not detailed. Y'all have a bad repu intersection and ignoring public feedback. All prior concerns raised have come to pass :(. Other than bein is: If you are installing smart train sensors, then put the left turn lane back into place and quit the stupid for baseline to north 185th) is that if a train comes, cars could get stuck in the intersection. Smart sensors can remove the cloverleaf (that would be expensive). Just reinstate the left turn lane along with the new sensor get onto 185th when their light is green because northbound 185th traffic isn't stopped early enough and the
Smart SW 185th Avenue ITS and Better Bus Project	Hillsboro	4	I know that 185th is a busy thoroughfare but sometimes the lights at Holly and Heritage to turn onto185th s trains really cause large backups at times (especially with the Red line addition and at times a double wait something is proposed to mitigate these issues
Smart SW 185th Avenue ITS and Better Bus Project	Hillsboro	4	There are often long lines at lights on 185th. This not only annoys drivers, it can limit access to business en project to enhance safety and productivity in our community.
Smart SW 185th Avenue ITS and Better Bus Project	Hillsboro	4	Badly needed to aid in congestion which caused frustration to drivers, bike riders and pedestrians. Frustra VERY unwise actions. Additionally, action at the intersection is slowed due to drivers moving forward to the lights, or making unwise changes within the intersection. Also bikers are frustrated resulting in their going Bottom line, everyone "pushes the window", esp if they think a MAX train is coming causing further delays.
Smart SW 185th Avenue ITS and Better Bus Project	Hillsboro	4	This is a major thoroughfare in Washington County, and it is also a bit of a mess. People who are traveling of little awareness or warning of the fact that they cannot turn north on 185th, which causes accidents. The N change the traffic lights, I have waited through 3 or 4 lights numerous times while simple traveling south to for the amount of traffic "exceptions" associated with it. There is also the consistent presence of pedestria mishaps/dangers for people. PLEASE make this project a priority, as we very much need better technology (which would cost so much more in money and traffic issues over a long period of time). Improvement at the congestion, and safety outcomes for both drivers and pedestrians. This problematic area only continues to hours. Please know that as a lifelong resident of Washington County, resolving safety and congestion issue
Smart SW 185th Avenue ITS and Better Bus Project	Hillsboro	4	Traffic along this corridor has been increasing. Enhancing the flow of traffic, and safety of pedestrian and b
Smart SW 185th Avenue ITS and Better Bus Project	Hillsboro	4	Priority should be placed on making this section safer for pedestrians and bicyclists. And improving bus se
Smart SW 185th Avenue ITS and Better Bus Project	Hillsboro	4	Would have been better to build an overpass for the max decades ago but improved signalling would also h This isn't my favorite project because I think the money could be better spent doing the hard work of buildin may not work at all and then a lot of money has been wasted.
Smart SW 185th Avenue ITS and Better Bus Project	Hillsboro	4	The intersection of Baseline and 185th itself seems to be the biggest issue, with the way the light rail track way there's not really much of a traffic issue, but the intersection at 185th and baseline northbound can so street taking several turns before allowing the northbound traffic.
Smart SW 185th Avenue ITS and Better Bus Project	Hillsboro	4	Pedestrians are being stranded when the cross lights don't work because a train came through. There need pedestrian wants to cross 185th, they're going the same direction as the train. Let them. Perhaps consider directions. This is painful, and I know the fix will be painful as well, but hoping for a better experience for th because of a MAX train crossing!

putation for pushing through TWO pet projects regarding this ing freaked out about the possible bus lane, my top suggestion orced cloverleaf. The problem with the left turn lane (east an prevent this from happening. You don't have to physically sor support. Half of the time, people in the cloverleaf cannot the intersection is full of cars.

seem to last red an extraordinarily long time. Also, the Trimet ait because there are trains crossing in both directions). Glad

entrances and encourage light-running. Please approve this

tration constantly leads to everyone taking chances, or making the intersections as they wait for "risk takers" plowing thru red ng against signals, not allowing drivers to deal with traffic. 'S.

eastbound on Baseline and are unfamiliar with the area have MAX goes through this intersection often, and with its ability to to north on 185th. The intersection is unclear and dangerous ans at this intersection, which causes additional potential y to manage this intersection, or an intersection revamp this intersection would improve efficiency, time, traffic to get worse each year at all times of the day, not just peak ues at this intersection is a major priority. Thank you.

bike traffic, is essential.

service throught this area. Lastly, lowering the speed limit.

help here. This intersection is often brought to a standstill. ling safer bike lanes/paths, multi-use nature trails, etc. The "Al"

k affects the signals. Once you get past the rail going either sometimes feel like it's stuck forever watching every other

eds to be better timing, or smarter crosswalks - if the der stopping all traffic in all ways and allow pedestrians in all those trying to GET to the MAX station not being stopped

Project Name	Applicant	Support Rating	Comment
Smart SW 185th Avenue ITS and Better Bus Project	Hillsboro	4	lane turn usthisto have so 185thon baseline of south Liv .turn a geteven not do you sometimes terrible is 1
Smart SW 185th Avenue ITS and Better Bus Project	Hillsboro	4	turn a get even not do you Sometimes
Smart SW 185th Avenue ITS and Better Bus Project	Hillsboro	4	There are too many traffic signals in such a short area
Smart SW 185th Avenue ITS and Better Bus Project	Hillsboro	4	The intersection at 185th and Baseline has historically been terrible for as long as I can remember. I've see takes forever to get through the intersection sometimes, mainly due to the timing of the lights with lightrail Baseline, it's not your normal take a left, so many people miss that. I basically avoid that intersection if I ca
Smart SW 185th Avenue ITS and Better Bus Project	Hillsboro	5	This is essential and needs to be prioritized
Smart SW 185th Avenue ITS and Better Bus Project	Hillsboro	5	I believe this project came about because something needs to be done about the backups at the MAX cros corridor.
Smart SW 185th Avenue ITS and Better Bus Project	Hillsboro	5	This project would help mitigate congestion on 185th Avenue by adding smart signal technology to the com This project will increase safety for pedestrians and cyclists by providing adequate crossing windows, whic inappropriate times.
Smart SW 185th Avenue ITS and Better Bus Project	Hillsboro	5	This intersection has a high volume of traffic both vehicular and pedestrians who would benefit from increa
Smart SW 185th Avenue ITS and Better Bus Project	Hillsboro	5	It's encouraging that county is willing to explore more innovative solutions before spending more \$\$\$ on co could be a great case study for Washington county and has the potential to make the whole traffic system with presence detection and alligning traffic lights accordingly will not only save waiting time, can also sav well!
Smart SW 185th Avenue ITS and Better Bus Project	Hillsboro	5	This is a key investment to help improve multimodal transit. N/S transit routes have been lacking in Hillsbo this long-standing issue by improving safety, transit reliability and overall reliabiliy improvements for all us
Smart SW 185th Avenue ITS and Better Bus Project	Hillsboro	5	Please prioritize cycling, the current eastbound Baseline configuration is a death trap. I've been cycling for on the east side of 185th always makes me wonder if I'll make it through. That is some horrible infrastructu
Smart SW 185th Avenue ITS and Better Bus Project	Hillsboro	5	Needed!
Smart SW 185th Avenue ITS and Better Bus Project	Hillsboro	5	185th is a nightmare at all hours of the day
Smart SW 185th Avenue ITS and Better Bus Project	Hillsboro	5	I would be so thankful if this went through. I'm beginning to loathe having to travel on 185th. The combinati Baseline.
Smart SW 185th Avenue ITS and Better Bus Project	Hillsboro	5	Good start but not sufficientneeds overpass for MAX
Smart SW 185th Avenue ITS and Better Bus Project	Hillsboro	5	Let's stay ahead of this looming problem before someone gets killed. This is a stopgap measure while the f rail line over 185th.
Smart SW 185th Avenue ITS and Better Bus Project	Hillsboro	5	I take this road several times a week. Better roads and a better bus system would help.
Smart SW 185th Avenue ITS and Better Bus Project	Hillsboro	5	Traffic flow is very "temperamental" up and down 185th due to multiple school accessways plus lots of inc

185th581 to baseline fromm lane turn Left

een so many accidents and even more almost accidents, plus it ail. Then there's the odd way of getting onto 185th from can now.

ossing. This project would be a huge benefit to heavily utilized

prridor to assist with bus preemption and pedestrian crossings. hich will deter them from crossing the train tracks at

reased safety.

construction. Although, this could be a temporary solution, it n much smarter and efficient. An AI powered intelligent system ave gas and it contributes to further improving our climate as

boro for some time and this investment can help to address isers.

or 40 years and am very comfortable in traffic and that merge ture, totally car centeric in design.

ation of the train and lights can really back up traffic at

e funds are found to install the actual solution of a raised grade

coming high volume east/west roads

Project Name	Applicant	Support Rating	Comment
Smart SW 185th Avenue ITS and Better Bus Project	Hillsboro	5	This is definitely needed, but it was predicted 15-20 years ago. Stop wasting money on Band-Aids and do the
Smart SW 185th Avenue ITS and Better Bus Project	Hillsboro	5	This project is key for the current and future growth of the region - seems like it really benefits all modes of
Smart SW 185th Avenue ITS and Better Bus Project	Hillsboro	5	With MAX Better Red, the increased trains has only made this more congested, and the Willow Creek apart intersection is highly appreciated, especially with South Hillsboro growing.
Smart SW 185th Avenue ITS and Better Bus Project	Hillsboro	5	I travel through this are frequently and the left turn from 185th onto Baseline is one of the longest waits in t improved signaling system would ease congestion and make it safer for pedestrians and cyclists crossing
Smart SW 185th Avenue ITS and Better Bus Project	Hillsboro	5	While I think this project is needed a better choice would be Baseline road from 185th to Cornelius Pass. T and have larger backup traffic times.
Smart SW 185th Avenue ITS and Better Bus Project	Hillsboro	5	185th is a very busy and crucial areas between hillsboro and beaverton. Traffic here can be an absolute nig of oncoming trains from the MAX. Having a smart sensor and real time traffic lights will reduce commute ti daily commute.
Smart SW 185th Avenue ITS and Better Bus Project	Hillsboro	5	I'd like to see this happen, as I live on 185th, and the traffic lights are terrible - they definitely do not allow fe
Smart SW 185th Avenue ITS and Better Bus Project	Hillsboro	5	185th can get extremely congested. I live right off of it and traveling just up the block during rush hour is a r long lights for only one or two cars to turn off of a side street, causing bottlenecks. This initiative would sigr businesses on nearby Walker or Baseline Roads.
Smart SW 185th Avenue ITS and Better Bus Project	Hillsboro	5	I attended the community involvement meeting where this was presented. It makes great sense to work or traffic needs to be stopped (possibly in half!). I have shared this with multiple neighbors and they are equa
Smart SW 185th Avenue ITS and Better Bus Project	Hillsboro	5	This project will make travelling the area quicker and safer. As a bike commuter the intersection at 185th a
Smart SW 185th Avenue ITS and Better Bus Project	Hillsboro	5	Quite often, when driving at this intersection, I've been left sitting at a red light while other sides get multip happen.
Smart SW 185th Avenue ITS and Better Bus Project	Hillsboro	5	The intersection of Baseline & 185th is quite a hassle, moving to the north and especially moving north tryin timing to the road would be greatly welcomed.
Smart SW 185th Avenue ITS and Better Bus Project	Hillsboro	5	My commute from below TV Hwy to Hwy 26 on 185th is the longest and most frustrating part. I get stuck at need to turn left from 185th onto Baseline to get to the Align and Shine business and I stop at this light, not 20 minutes just to get up 185th?
Smart SW 185th Avenue ITS and Better Bus Project	Hillsboro	5	These improvements are very necessary to improve traffic flow and safety on 185th.
Smart SW 185th Avenue ITS and Better Bus Project	Hillsboro	5	Make this a priority as it is needed urgently to fix the constant gridy
Smart SW 185th Avenue ITS and Better Bus Project	Hillsboro	5	There is no way to overstate the need for improvement here. Traffic along this corridor is heavy, and the exi unnecessary stops. Connecting all the dots to maximize overall flow will massively enhance commute for tattractive by lowering riding time. Please make this project a reality!
Smart SW 185th Avenue ITS and Better Bus Project	Hillsboro	5	The project improves the safety of people walking on 185th Avenue by reducing the walking delay to cross lemissions by improving the saturated flow of the 185th Avenue. Bus service along 185th Avenue also improf traffic.
Smart SW 185th Avenue ITS and Better Bus Project	Hillsboro	5	This is an unsafe area during high traffic times. I worry about pedestrians, children and bike riders navigatin and trains. There are apartments, a day care and a max station all right here, they deserve more safety.

the job properly.

of transit!

artments have added to this as well. Any help in improving this

the area, often worsened when the MAX comes through. An g through.

Those lights, especially at 205th are horrible at co-ordination

hightmare and it gets exacerbated due to short lights becomes times, prevent accidents, and overall help with the flow of the

for traffic flow.

massive headache. Many times it feels like you're waiting at ignificantly benefit not only nearby residents, but also

on the timing of the lightrail to reduce the number of times ually impressed with the possibility.

and baseline has always worried me and my safety.

iple greens before my light turns green. This project needs to

rying to turn onto westbound Baseline. Adding better stoplight

at this light, and then the max stop for up to 10 minutes. I often ot getting a green, sometimes for 3 cycles. Why does it take me

existing patchwork of traffic management creates many or thousands of people, and especially make public transit more

s Baseline Street. It also helps reduce greenhouse gas proves with this project. This project is a win-win for all modes

ating around the angry drivers who rage drive around the busses

Project Name	Applicant	Support Rating	Comment
Smart SW 185th Avenue ITS and Better Bus Project	Hillsboro	5	This project is extremely important for commuters like us. All the motorists suffer when they travel north bound on 185th Ave, and have to wait for extremely long time If a Max train passes then they'd lose a turn for the green left-turn signal, and the left-turn lane capacity is s
Smart SW 185th Avenue ITS and Better Bus Project	Hillsboro	5	This section of road is infuriating. With just a bit of timed lighting and adaptive traffic control it could be *m
Smart SW 185th Avenue ITS and Better Bus Project	Hillsboro	5	Traffic at this intersection is unpredictable and can cause significant backups. Drivers get frustrated, run re significant new housing going in next door and all down baseline, this intersection will only grow in traffic ve
Smart SW 185th Avenue ITS and Better Bus Project	Hillsboro	5	Please make this happen! The congestion in this area is only getting worse and it's a high-traffic area for pe residents on a daily basis it will be well worth the investment in our future.
Smart SW 185th Avenue ITS and Better Bus Project	Hillsboro	5	This spot is always so backed up with traffic.
Smart SW 185th Avenue ITS and Better Bus Project	Hillsboro	5	I commute to work daily during regular business hours and must cross at this intersection. It is the most fructiming/sequence of the lights appears to make no sense. Anything to improve this intersection would be grown to make and many others. If I were looking to move homes, living on the other side of this interse safety perspective, I've observed that, as drivers approach this intersection, many speed up (above the specific change appears very unpredictable and inconsistent with other traffic lights in the area. The size and laboration would be appeared to the size and laboration of the size and laboration of the size and laboration.
Smart SW 185th Avenue ITS and Better Bus Project	Hillsboro	5	As a daily commuter of both 185th and Baseline, including the intersection, I'm thrilled to see this getting a the jughandle removed so eastbound traffic on baseline can directly turn left onto northbound 185th.
Smart SW 185th Avenue ITS and Better Bus Project	Hillsboro	5	185th Avenue is often a clogged mess of traffic. This improvement would be a huge, positive enhancemen
Smart SW 185th Avenue ITS and Better Bus Project	Hillsboro	5	The MAX Red Line extension is great, but now that trains are coming every 3-4 minutes, we need to improve fix 185th!
Smart SW 185th Avenue ITS and Better Bus Project	Hillsboro	5	185th is a major bottleneck these days. Please make it more user friendly. The more you push traffic to the animals, as people speed through the neighborhoods.
Smart SW 185th Avenue ITS and Better Bus Project	Hillsboro	5	would love to see more integration of technology to help improve traffic flow around Hillsboro.
Smart SW 185th Avenue ITS and Better Bus Project	Hillsboro	5	This would greatly improve safety and efficiency at this critical intersection.
Smart SW 185th Avenue ITS and Better Bus Project	Hillsboro	5	This would streamline travel through 185th and give us a smoother option for traveling between Walker and
Smart SW 185th Avenue ITS and Better Bus Project	Hillsboro	5	This stretch of 185th is extremely congested at all times. light spacing and timing are not conducive to stre
Smart SW 185th Avenue ITS and Better Bus Project	Hillsboro	5	Traffic is very congested at this pinch point
Smart SW 185th Avenue ITS and Better Bus Project	Hillsboro	5	Excellent location to test intelligent signals for multimodal transportation

ne to turn left onto West bound of Baseline. severely under-sized for the the amount of traffic.

much* better. I'm very supportive of this.

red lights putting pedestrians and bicyclists at risk. With volume - updates need to occur soon

pedestrians. This will impact thousands of Washington county

frustrating intersection of my entire commute and the greatly appreciated and significantly improve the quality daily section to avoid it would be a consideration for me. From a peed limit) to avoid a red light because the timing of when it l layout of the intersection already create concern/confusion.

gattention and excited for the changes. I would also love to see

ent and increase traffic safety.

ve flow at the grade crossings. Please fund this project to help

he back streets, the less safe they become for pedestrians and

nd Baseline.

reamlining traffic.

Project Name	Applicant	Support Rating	Comment
Smart SW 185th Avenue ITS and Better Bus Project	Hillsboro	5	Please prioritize this project to reduce traffic congestion and increase safety in Hillsboro. I am hoping that Real-time traffic management to improve flow Coordinated, AI-powered traffic & rail signals to reduce delays Safer crossings for pedestrians & cyclists Priority access for TriMet buses
Smart SW 185th Avenue ITS and Better Bus Project	Hillsboro	5	I just moved to the area and the most frequent thing I see or hear about on the Ring Neighbors app is that the of lost pets, and that's a lot. I think anything we can do to improve the safety of pedestrians and motorists i have to bury a loved one due to infrastructure not keeping up with the city's growth.
Smart SW 185th Avenue ITS and Better Bus Project	Hillsboro	5	This intersection is so congested and unsafe and I work on the corner. It sometimes takes me over 15 minu Please approve and please get to work on this asap.
Smart SW 185th Avenue ITS and Better Bus Project	Hillsboro	5	I am supportive of any signaling/sensor improvements or grade separation done here. Regardless of that w frequency at 185th/Baseline? The turning phases are short, throughbound phases are long at I think 2min, on 185th. Traffic keeps building up over those two minutes, fills and backs up the lanes, and the short turn the frequency of signal changes outside when the MAX is crossing, it could help keep cars moving and cut o
Smart SW 185th Avenue ITS and Better Bus Project	Hillsboro	5	Keep humans in the loop and analyze the data carefully. AI can lie.
Smart SW 185th Avenue ITS and Better Bus Project	Hillsboro	5	This intersection is practically a roadblock during busy times. I've seen ambulances trapped, unable to mo causing north/south bound traffic on 185th to come to a complete halt.
Smart SW 185th Avenue ITS and Better Bus Project	Hillsboro	5	185 has been a nightmare ever since it went to 4/5 lanes. Too many traffic lights! Max seems to come just v I've waited thru multiple cycles countless times! I try to avoid 185th at all costs, not what you intend for a n
Smart SW 185th Avenue ITS and Better Bus Project	Hillsboro	5	I like the improvements you are making. If you are adding timing to the lights on 185th, is it possible to mak there's no traffic detected along that stretch of 185th? In the evenings or outside rush hour in daytime I sit t no cars passing on 185th.
Smart SW 185th Avenue ITS and Better Bus Project	Hillsboro	5	This is totally necessary and would eliminate the kind of traffic standstills we are now experiencing
Smart SW 185th Avenue ITS and Better Bus Project	Hillsboro	5	I've lived in the Tanasbrook neighborhood for 17 years, located on 185th and Cornell. Traffic here, from Bas been fairly-to-severely congested and seems to worsen each year. There have been more than several trag that could've been prevented or the risks of it greatly reduced, with improved infrastructure. When people of they typically get frustrated by the congestion, and then speed towards N towards Cornell or S towards Bas peak times. It's certainly unsafe for bicyclists, bus riders, and pedestrians, particularly at the Eider (where used to bicycle and walk a lot around here, and I don't anymore for safety reasons. I also used the 185th Ma anymore, instead preferring to use Elmonica. SW 185th ITS is long overdue for improvements.
Smart SW 185th Avenue ITS and Better Bus Project	Hillsboro	5	Definitely need safer and more efficient flow of traffic along this corridor. That overall cost is less than I wo entire area from both a residential and commercial point of view.
Smart SW 185th Avenue ITS and Better Bus Project	Hillsboro	5	As a first responder, I am both intrigued and invested in what precedent this technology can introduce. The connect the traffic signals to the MAX, which will help us getting through the area.

it it will include the following:

there was another accident on 185. It's up there with the posts s in that area would be beneficial to the city. Nobody should

nutes waiting to turn left to access willow creek crossing.

work, is it possible to increase the traffic light cycling n, and the frequent MAX trains cut the turning phases or travel rning phases don't clear out lanes completely. If you increase ut down on how many cars are stopped at that intersection.

nove forward. The max resets the lights every few minutes

t when NB 185th traffic should go, then the cycle starts over. major arterial.

ake the lights at Holly and Heritage change more often when it for 2-3 minutes at Holly waiting to taking a left when there's

Baseline to Cornell, particularly during peak times, has always agic, fatal collisions and hit & runs just in the last few years, e drive north or south on 185th between Walker and Baseline, aseline. To put it simply, it's unsafe. It's unsafe to drive during re there is a school)/Walker/Heritage/Salix/Baseline crossings. I MAX station fairly often, but I don't even bother driving there

rould have thought, and certainly beings important value to the

ne description seems a little vague, but it seems like this will

Project Name	Applicant	Support Rating	Comment
Smart SW 185th Avenue ITS and Better Bus Project	Hillsboro	5	Please help prioritize this project! Traffic snarls at this intersection are scary and even during non-rush-ho while driving through this intersection. It's also very non-intuitive where drivers who are heading east on Ba in the right hand lane of Baseline, cross past 185th, and then take the cloverleaf to turn them around for m trying to make last-minute lane changes which only adds to the danger, and because traffic jams up so bac the cloverleaf. This intersection desperately needs improvement!
Smart SW 185th Avenue ITS and Better Bus Project	Hillsboro	5	Hillsboro's population has grown and is still increasing. This improvement will help us get around more eff
Smart SW 185th Avenue ITS and Better Bus Project	Hillsboro	5	This would help us reduce traffic, it would coordinate signals and we'll make driving much easier and acce
Smart SW 185th Avenue ITS and Better Bus Project	Hillsboro	5	This intersection is problematic with long waits. It seems very unsafe for pedestrians too. I'm for anything t
Smart SW 185th Avenue ITS and Better Bus Project	Hillsboro	5	Reducing congestion here would help in more than obviously tangible ways. The frustration it can cause le patience making less than wise choices. With PCC and the MAX stations so close to the intersection, we v and reducing congestion and making it easier to get where needed would also help with that., as well as im
Smart SW 185th Avenue ITS and Better Bus Project	Hillsboro	5	This is a very busy corridor and safety for all is needed. Better alignment of lights and max would create be
Smart SW 185th Avenue ITS and Better Bus Project	Hillsboro	5	It is very much needed as this is a busy traffic corridor and many intersections, especially around where th traffic tie-ups
Smart SW 185th Avenue ITS and Better Bus Project	Hillsboro	5	The constant congestion in this section of 185th inhibits me and my neighbors from driving to the Willow C pedestrian and bike safety. It will be a boon to the many small businesses along this route. My husband a dollars spent where the majority of people in our County will benefit. Vote Yes.
Smart SW 185th Avenue ITS and Better Bus Project	Hillsboro	5	As South Hillsboro continues to develop, the north-south arterials are becoming increasingly important in congested, even during non peak hours.
Smart SW 185th Avenue ITS and Better Bus Project	Hillsboro	5	there is even MORE single/multi-level housing being built in this area that is so congested! It is terrible with with lights in sync, etc. It is only going to get worse and worse!
Smart SW 185th Avenue ITS and Better Bus Project	Hillsboro	5	Allow better timing and space for vehicles that want to turn left in the 185th and baseline intersection.
Smart SW 185th Avenue ITS and Better Bus Project	Hillsboro	5	Would like to see this as well as an improvement to the 185th/OR-8 (TV Hwy) as well as that is also a huge
Smart SW 185th Avenue ITS and Better Bus Project	Hillsboro	5	This project was promised as part of the original agreement with MAX, please do !
Smart SW 185th Avenue ITS and Better Bus Project	Hillsboro	5	185th seems like a road that has long outgrown the population growth around it. There is always an odd, ur simply modernized without the traffic improvements. This would be a great addition and I'd really like to se
Smart SW 185th Avenue ITS and Better Bus Project	Hillsboro	5	185th is a vital throughway that is often congested with a high volume of vehicles.
Smart SW 185th Avenue ITS and Better Bus Project	Hillsboro	5	The intersection at 185th and west baseline is THE most awful light to wait at especially when going west o often have to wait 2-3 cycles of lights before it's my turn to to turn west coming from the south. I hope this and drop off

nour times it is not safe. I've had several near miss accidents Baseline and want to turn north onto 185th actually need to be merging onto 185th going northbound. Lots of folks end up adly it is very hard to merge back onto 185h after you traverse

efficiently and safer for cyclists, pedestrians and motorists

essibel

that can reduce congestion and improve safety.

leads to unsafe driving maneuvers and drivers short on want to do all possible to maximize the use of those things, mprove safety.

better flow and not strand pedestrians in vulnerable areas.

the MAX line crosses 185th, is very prone to accidents and

Creek MAX station. Creating a free flow of traffic will improve and I are strong supporters of this project. We'd like to see tax

n moving traffic to Highway 26. 185th gets incredibly

ith no end in sight! PLEASE at least fix some of the congestion

e bottleneck

unorganized amount of traffic in this stretch and the area has see it come to life as a nearby resident.

on west baseline waiting for the light . If a trimet max goes by, s project goes through! I take that road daily for daycare pick up

Project Name	Applicant	Support Rating	Comment
Smart SW 185th Avenue ITS and Better Bus Project	Hillsboro	5	For 25 years I lived just off 185th between Walker and Baseline, much of that time being when it was a two moving closer to the center of Hillsboro, I continued to work in that immediate area. My son still lives and v congestion awful, but the traffic signals at intersections seem like they're designed to impede the flow of the for the signal to change, there's little traffic on 185th. As soon as a flood of traffic comes along, THAT's when traffic. If ever there was a project that begged for timed lights and predictive AI, the project on 185th is it.
Smart SW 185th Avenue ITS and Better Bus Project	Hillsboro	5	This is a key piece of traffic flow for my own commute to work, as well as many others for not only work, bu maximize efficiency would be appreciated.
Smart SW 185th Avenue ITS and Better Bus Project	Hillsboro	5	This intersection is highly in need of this type of improvement, as it is extremely congested frequently. This improvements would help tremendously.
Smart SW 185th Avenue ITS and Better Bus Project	Hillsboro	5	 This is an area of high congestion during multiple parts of the day and week. Coordinating the stoplights to on will help the flow, especially with South Hillsboro coming online in 2025 and beyond. As these areas growthese improvements, we will see congestion like what we see in Cedar Mills area. As Hillsboro continues to grow, we need to ensure all people in different modes of transit (car, bike, walkin travel 185th. The construction to build this will be a small pain point, but will help to alleviate a growing pain for those transit. Not only an immediate effect just on 185th but improvements will be felt on TV highway and Farmington. H Highway and Farmington if there continues to be bottlenecks on 185th. This would impact the greater Was 185th exit to get down to Aloha.
Smart SW 185th Avenue ITS and Better Bus Project	Hillsboro	5	It regularly takes me 10+ minutes to get through the Baseline/185th intersection going northbound around and the line of people waiting to get through just gets longer and longer.
Smart SW 185th Avenue ITS and Better Bus Project	Hillsboro	5	This transportation project will significantly improve traffic flow on 185th.
Smart SW 185th Avenue ITS and Better Bus Project	Hillsboro	5	This is a much needed project on 185th Ave. many times I find myself waiting in the turn lane to turn onto be max signals and the signal on 185th and baseline are not coordinated well there's a lot of waiting a lot of comake traffic more streamlined on 185th Ave.
Smart SW 185th Avenue ITS and Better Bus Project	Hillsboro	5	This is a busy road and the traffic is always a problem, at all times of day and night. As the area gets busier
Smart SW 185th Avenue ITS and Better Bus Project	Hillsboro	5	This will improve traffic flow in one of the busiest sections of Hillsboro Beaverton area.
Smart SW 185th Avenue ITS and Better Bus Project	Hillsboro	5	Git 'er done!
Smart SW 185th Avenue ITS and Better Bus Project	Hillsboro	5	This partnership with TriMet, County, and 2 cities is an opportunity to be innovative, applying technology to Will set an example that can be applied all over the region. Significant benefits to emissions on the corridor Transit/Frequent Service. This project may not fit in conventional categories, but it should be embraced as location for all modes. It is also located adjacent to a large low income housing development and anticipathe transportation issues at this location.
Smart SW 185th Avenue ITS and Better Bus Project	Hillsboro	5	This project is great and the intersection is totally packed with cars, bicyclists and pedestrians who can't g should go to the top of the funding priority list!!!!

o lane road with stop signs and no traffic signals. Even after works there, and I hate driving on 185th to visit. Not only is the traffic. A lot of the time spent sitting on a side street waiting nen the light changes, just in time to stop the major flow of

out many other errands. Increased use of technology to

is area is only increasing constantly in population and these

to help traffic flow rather than on the traditional timers they are grow, Tanasborne will continue to see increased traffic. Without

ing, bus, light rail, etc.) have safe and predictable ways to

traveling down 185th.

How? GPS will start to send people down 217 and through TV ashington County area. Keep people on Highway 26 to get to the

d 5:30pm. The train signals mess up the traffic lights entirely

baseline Road and it makes no sense the way that the railway congestion and I fully support this project moving forward to

er this really needs to be addressed.

to solve problems more cost effectively than infrastructure. dor and would support future plans for High Capacity as a cost effective and innovative solution to a challenging pated transit oriented developments that will bear the brunt of

get to where they want to go due to light rail trains. This project

Project Name	Applicant	Support Rating	Comment
Smart SW 185th Avenue ITS and Better Bus Project	Hillsboro	5	Reduce congestion along with increasing pedestrian and bike safety. Metro needs to be more forthcoming Seems like not all proposals align at all. Public interest is very high for this one. That should make for very and not base it off some random rubix. Listen to the people. This project needs to happen. This intersection
Smart SW 185th Avenue ITS and Better Bus Project	Hillsboro	5	integration of rail and road signals is well overdue, thank you
Smart SW 185th Avenue ITS and Better Bus Project	Hillsboro	5	This is extremely necessary due to the new houses and apartments in the area
Smart SW 185th Avenue ITS and Better Bus Project	Hillsboro	5	My wife and I drive through the baseline 185th intersection daily. We have gotten stuck traveling North on 1
Smart SW 185th Avenue ITS and Better Bus Project	Hillsboro	5	This is such a busy area all along 185th and improving traffic flow and pedestrian access should be a priorit
Smart SW 185th Avenue ITS and Better Bus Project	Hillsboro	5	i need this, almost every time i pass that light i have to stop. it's ridiculous
Smart SW 185th Avenue ITS and Better Bus Project	Hillsboro	5	I lived near 185th and Baseline for several years, 6 years ago. I went through this intersection daily. So many intersection as much as possible because of the accidents I had experienced. I would love to see improven From what I remember the east/west bound signals for Baseline were regularly interrupted by the max cross westbound turn lane would continuously get skipped leading to frustrated drivers making illegal u-turns at a lot of running of red lights. I'm not sure if this is still a problem but I always thought it would be great for the hours to limit the frequency the 185th & Baseline signal got interrupted for the train. Or maybe I'm dreaming
Smart SW 185th Avenue ITS and Better Bus Project	Hillsboro	5	This is an intersection that I use multiple times a day, and it is inefficient and dangerous on several levels.
Smart SW 185th Avenue ITS and Better Bus Project	Hillsboro	5	Having grown up in this area, I've seen the transformation of this intersection over the years and it has beco it's very confusing, and dangerous. I feel bad for the businesses in the mall on the sw corner as I intentional out back on to the roads and/or concerned with how much time it will take to get out. Altogether, this inters and it needs all of the help it can get to make it work well. Humans have made this situation worse, hopeful designs.
Smart SW 185th Avenue ITS and Better Bus Project	Hillsboro	5	The traffic on 185th is horrible in general between Hyw 26 and Baseline not just that intersection with Bas about as bad. It sometimes takes 15min to go 2 miles unacceptable.
Smart SW 185th Avenue ITS and Better Bus Project	Hillsboro	5	easier and safer cross walks will be better for all members of the community.
Smart SW 185th Avenue ITS and Better Bus Project	Hillsboro	5	The system in place now has been pretty bad for the past decade I've lived here. The lights definitely don't u with so many more people here this is such a big hold up of an area A smarter system would do everyone h to 185th it's only gonna get worse if nothing gets done
Smart SW 185th Avenue ITS and Better Bus Project	Hillsboro	5	The City of Hillsboro has been wanting to improve this intersection for a long time and this seems like an eff creates even more pedestrian and car travel in the near future.
Smart SW 185th Avenue ITS and Better Bus Project	Hillsboro	5	185th at Baseline is a Bad Intersection, Light Rail Bridge needs to be Build

ng regarding what type of project is appropriate for this grant. y high points as your constituents obviously approve of this tion is horrible.

185th for up to 15 minutes. We 100% support this proposal.

ority

any accidents here. I live in Orenco now and avoid this ements here!

ossing. During rush hour the max came often enough that the It a red light. Eastbound would also get short cycles leading to a e max trains to synchronize their crossing of 185th during rush ing... but build a bridge for the max like Cornelius Pass Rd!

come a terrible intersection. This intersection is not intuitive, nally avoid going to shop there because I'm scared to try driving rsection is one of the strangest and dysfunctional in the county fully AI can find a better solution to save us from our bad

aseline. The intersection of 185th and Evergreen rd is just

t understand what cars are at which side of the street. Now here a huge favor. With the new housing developments next

efficient way to do it, especially as future infill development

Project Name	Applicant	Support Rating	Comment
Smart SW 185th Avenue ITS and Better Bus Project	Hillsboro	5	Public transportation investment will help in the flight against climate change. It'll also help reduce traffic multiple areas of society!
Smart SW 185th Avenue ITS and Better Bus Project	Hillsboro	5	This road is really congested these day.
Smart SW 185th Avenue ITS and Better Bus Project	Hillsboro	5	I live 1/2 mile from this 185th problem. The backups become a significant problem because we have the 2 lights, creating huge backups. This has become a much more significant problem the past few years as additional housing has been built problem would be a good use of funds. Thank-you
Smart SW 185th Avenue ITS and Better Bus Project	Hillsboro	5	We need to make safety happen for everyone. All Intersections need to stay Coordination's. Train Preempt Radar Camera. It is the Worst Intersection ever and its Dangerous and Hazardous. Once we get the Money Light Rail Bridge. A Grade Separation Project needs to be made right now.
Smart SW 185th Avenue ITS and Better Bus Project	Hillsboro	5	Yes please!
Smart SW 185th Avenue ITS and Better Bus Project	Hillsboro	5	I would like to see this area better prioritize people who are biking, walking and rolling, as well as accessing
Smart SW 185th Avenue ITS and Better Bus Project	Hillsboro	5	I live nearby and strongly support better traffic management in this area.
Smart SW 185th Avenue ITS and Better Bus Project	Hillsboro	5	Help to declutter 185th Ave. closer to the freeway would be helpful as well
Smart SW 185th Avenue ITS and Better Bus Project	Hillsboro	5	Wait time for signals here is very, very long. I have seen people make dangerous u-turns as well as drive int
Smart SW 185th Avenue ITS and Better Bus Project	Hillsboro	5	Public transportation investments helps to alleviate traffic, and meet our climate change goals. Making pu vehicles sharing the road will help both stakeholders.
Smart SW 185th Avenue ITS and Better Bus Project	Hillsboro	5	It will be great to have this project. Are there any simulations on how would this project improve traffic com
Smart SW 185th Avenue ITS and Better Bus Project	Hillsboro	5	185th is a major artery off Hwy 26 into suburbs of Hillsboro and Beaverton. These areas are growing by lea safe walkability will keep these areas desirable and much safer places to live. The Smart SW 185th Ave ITS and Better Bus Project is desperately needed to keep these two important Por
Smart SW 185th Avenue ITS and Better Bus Project	Hillsboro	5	The max line creates a backup of traffic in all directions during high peak travel times. Ideally, the max wou traffic
Smart SW 185th Avenue ITS and Better Bus Project	Hillsboro	5	This intersection is a bummer with the MAX impacting traffic flow all too often
Smart SW 185th Avenue ITS and Better Bus Project	Hillsboro	5	I would like to report that 185th is Very Unsafe and Dangerous, Vehicles are Fast and Hazardous. We need 26 to Farmington Road. 185th at Baseline is a Very Bad Intersection and We need to Build a Light Rail Bridg Railroad Crossings to be Removed is 185th. We would like to Permanently Eliminate All Railroad Crossings Separation Bridges Only 100%. Cause we don't want anyone to get Hit or Killed.
Smart SW 185th Avenue ITS and Better Bus Project	Hillsboro	5	They are building LOTS new housing along baseline that will be adding to congestion, anything to ease wha
Smart SW 185th Avenue ITS and Better Bus Project	Hillsboro	5	This is an essential project for transportation in a complex corridor. By utilizing new technology we have an all who travel through this area. Part of building safe and effective public transportation system is dealing v don't continue to impact people and change their opinions of our Trimet services. The longer this issue goe Trimet.

c congestion. Investment towards pubic transit benefits

e 185th and Baseline lights dafaulting to the MAX crossing

ilt where all the tenants use 185th so addressing this growing

pts on 185th at Baseline needs to be Eliminated to a Smart ey by the Federal Government. We definitely need to Build a

ing transit options.

nto oncoming traffic out of frustration for wait time.

public transportation easier to use and less disruptive to private

mpared for example to a bridge construction?

eaps and bounds. Maintaining smooth traffic flow balanced by

Portland Metro cities safe for its citizens. ould have a bridge to go over 185th to minimize impacts to

ed to Coordinate All Timing to Traffic Signals between Highway dge. Start on Grade Separation Projects Immediately. First gs 100% on Trimet Property. All to be replaced to Grade

nat is coming for all who live in the area and commute.

an opportunity to make this stretch more efficient and safe for with challenges as they arise, so that negative experiences bes unresolved, the more dissatisfaction people will have with

Smart SW 185th Avenue ITS and Better Bus ProjectHillsboro5I like that it doesn't have much road widening and it makes bus travel better.Smart SW 185th Avenue ITS and Better Bus ProjectHillsboro5Solumes, and many whicles are often stopped to just Item on or two cross the main roads. Optimizing flow to allow high traffic volumes to pass with far fever stops will reduce fuel consumption, ve accidents.Smart SW 185th Avenue ITS and Better Bus ProjectHillsboro5This project well better flow on HillsboroSmart SW 185th Avenue ITS and Better Bus ProjectHillsboro5This project well provide needed relief to a traffic snarl created by too many trains crossing an important me ensare certainty for public transportation and for communers silke.Smart SW 185th Avenue ITS and Better Bus ProjectHillsboro5This project will provide needed relief to a traffic snarl created by too many trains crossing an important me important me ins area experiences significant congestion. The traffic light at Baseline and 185th frequently causes back to North 185th exacerbates the issue. Additionally, a planter on 185th just south of Baseline limits the nu intert-two means for the many meters allow.Smart SW 185th Avenue ITS and Better Bus ProjectHillsboro5Any kind of intelligence added to this intersection would be greatSmart SW 185th Avenue ITS and Better Bus ProjectHillsboro5IB5th and Baseline traffic is unbearable in the mornings I have waited 3 full traffic lights for one left true s iget through one block. Pain point Mornings and Afternoon rush hourSmart SW 185th Avenue ITS and Better Bus ProjectHillsboro5IB5th and Baseline traffic is unbearable in the mornings I	Project Name	Applicant	Support Rating	Comment
Smart SW 185th Avenue ITS and Better Bus ProjectHillsboroSmart	Smart SW 185th Avenue ITS and Better Bus Project	Hillsboro	5	We need to make the MAX go over 185th. The county keeps approving these hideous apt complexes, and d
Smart SW 185th Avenue ITS and Better Bus ProjectHillsboroSovolumes, and many vehicles are often stopped to just let one or two cross the main roads. Optimizing flow to allow high traffic volumes to pass with far fewer stops will reduce fuel consumption, we accidents.Smart SW 185th Avenue ITS and Better Bus ProjectHillsboroSoThis project needs to include traffic light timing all the way from Baseline to Hwy 26. The area between Co ensure certainty for public transportation and for communetrs alke.Smart SW 185th Avenue ITS and Better Bus ProjectHillsboroSoThis project needs to include traffic light at Baseline and 185th frequently causes back 	Smart SW 185th Avenue ITS and Better Bus Project	Hillsboro	5	I like that it doesn't have much road widening and it makes bus travel better.
Smart SW 185th Avenue ITS and Better Bus ProjectHillsboro5This project will provide needed relief to a traffic snart created by too many trains crossing an important of ensure certainty for public transportation and for communters alike. his area experiences significant congestion. The traffic light at Baseline and 185th frequently causes back to North 185th exacerbates the issue. Additionally, a planter on 185th just south of Baseline limits the nur west.Smart SW 185th Avenue ITS and Better Bus ProjectHillsboro5Any kind of intelligence added to this intersection would be greatSmart SW 185th Avenue ITS and Better Bus ProjectHillsboro5Get TriMet to fund this project, WAY TOO EXPENSIVE for minimal improvements.Smart SW 185th Avenue ITS and Better Bus ProjectHillsboro5IB5th and Baseline traffic is unbearable in the mornings I have waited 3 full traffic lights for one left turns or get through one block. Pain point Mornings and Afternoon rush hourSmart SW 185th Avenue ITS and Better Bus ProjectHillsboro5Improve this areaSmart SW 185th Avenue ITS and Better Bus ProjectHillsboro5Improve this areaSmart SW 185th Avenue ITS and Better Bus ProjectHillsboro5Improve this areaSmart SW 185th Avenue ITS and Better Bus ProjectHillsboro5Improve this areaSmart SW 185th Avenue ITS and Better Bus ProjectHillsboro5Improve this areaSmart SW 185th Avenue ITS and Better Bus ProjectHillsboro5Improve this areaSmart SW 185th Avenue ITS and Better Bus ProjectHillsboro5Improve this areaSmart SW 185th Avenue ITS and Better Bus Project<	Smart SW 185th Avenue ITS and Better Bus Project	Hillsboro	5	Optimizing flow to allow high traffic volumes to pass with far fewer stops will reduce fuel consumption, veh
Smart SW 185th Avenue ITS and Better Bus ProjectHillsboro5ensure certainty for public transportation and for communters alike.Smart SW 185th Avenue ITS and Better Bus ProjectHillsboro5his area experiences significant congestion. The traffic light at Baseline and 185th frequently causes back to North 185th exacerbates the issue. Additionally, a planter on 185th just south of Baseline limits the nur the left-turn light is red, but 185th northbound is green. An overpass for the MAX would be ideal, but it may west.Smart SW 185th Avenue ITS and Better Bus ProjectHillsboro5Any kind of intelligence added to this intersection would be greatSmart SW 185th Avenue ITS and Better Bus ProjectHillsboro5Get TriMet to fund this project, WAY TOO EXPENSIVE for minimal improvements.Smart SW 185th Avenue ITS and Better Bus ProjectHillsboro5IBSth and Baseline traffic is unbearable in the mornings I have waited 3 full traffic lights for one left turn spectro more get through one block. Pain point Mornings and Afternoon rush hourSmart SW 185th Avenue ITS and Better Bus ProjectHillsboro5Improve this areaSmart SW 185th Avenue ITS and Better Bus ProjectHillsboro5Improve this areaSmart SW 185th Avenue ITS and Better Bus ProjectHillsboro5Improve this areaSmart SW 185th Avenue ITS and Better Bus ProjectHillsboro5Improve this areaSmart SW 185th Avenue ITS and Better Bus ProjectHillsboro5Improve this areaSmart SW 185th Avenue ITS and Better Bus ProjectHillsboro5Improve this areaSmart SW 185th Avenue ITS and Better Bus ProjectHillsb	Smart SW 185th Avenue ITS and Better Bus Project	Hillsboro	5	This project needs to include traffic light timing all the way from Baseline to Hwy 26. The area between Cor
Smart SW 185th Avenue ITS and Better Bus ProjectHillsboro5to North 185th exacerbates the issue. Additionally, a planter on 185th just south of Baseline limits the number of the left-turn light is red, but 185th northbound is green. An overpass for the MAX would be ideal, but it may west.Smart SW 185th Avenue ITS and Better Bus ProjectHillsboro5Any kind of intelligence added to this intersection would be greatSmart SW 185th Avenue ITS and Better Bus ProjectHillsboro5Get TriMet to fund this project, WAY TOO EXPENSIVE for minimal improvements.Smart SW 185th Avenue ITS and Better Bus ProjectHillsboro5I85th and Baseline traffic is unbearable in the mornings I have waited 3 full traffic lights for one left turn so use through one block. Pain point Mornings and Afternoon rush hourSmart SW 185th Avenue ITS and Better Bus ProjectHillsboro5Improve this areaSmart SW 185th Avenue ITS and Better Bus ProjectHillsboro5This intersection is the WORST. I live right by it and everyday it takes up so many people's time and patient of the societ and patie	Smart SW 185th Avenue ITS and Better Bus Project	Hillsboro	5	This project will provide needed relief to a traffic snarl created by too many trains crossing an important no ensure certainty for public transportation and for communters alike.
Smart SW 185th Avenue ITS and Better Bus ProjectHillsboro5Get TriMet to fund this project, WAY TOO EXPENSIVE for minimal improvements.Smart SW 185th Avenue ITS and Better Bus ProjectHillsboro5I85th and Baseline traffic is unbearable in the mornings I have waited 3 full traffic lights for one left turn s line and area needs reevaluated and monitored better for improvements there is a gridlock here every mor get through one block. Pain point Mornings and Afternoon rush hourSmart SW 185th Avenue ITS and Better Bus ProjectHillsboro5Improve this areaSmart SW 185th Avenue ITS and Better Bus ProjectHillsboro5This intersection is the WORST. I live right by it and everyday it takes up so many people's time and patient Smart SW 185th Avenue ITS and Better Bus ProjectHillsboro5Smart SW 185th Avenue ITS and Better Bus ProjectHillsboro5Critical road connecting cooper mountain to Hillsboro and Intel. This becomes even more critical with all the second s	Smart SW 185th Avenue ITS and Better Bus Project	Hillsboro	5	his area experiences significant congestion. The traffic light at Baseline and 185th frequently causes back to North 185th exacerbates the issue. Additionally, a planter on 185th just south of Baseline limits the num the left-turn light is red, but 185th northbound is green. An overpass for the MAX would be ideal, but it may west.
Smart SW 185th Avenue ITS and Better Bus ProjectHillsboro5185th and Baseline traffic is unbearable in the mornings I have waited 3 full traffic lights for one left turn s line and area needs reevaluated and monitored better for improvements there is a gridlock here every mor get through one block. Pain point Mornings and Afternoon rush hourSmart SW 185th Avenue ITS and Better Bus ProjectHillsboro5Improve this areaSmart SW 185th Avenue ITS and Better Bus ProjectHillsboro5This intersection is the WORST. I live right by it and everyday it takes up so many people's time and patientSmart SW 185th Avenue ITS and Better Bus ProjectHillsboro5Critical road connecting cooper mountain to Hillsboro and Intel. This becomes even more critical with all	Smart SW 185th Avenue ITS and Better Bus Project	Hillsboro	5	Any kind of intelligence added to this intersection would be great
Smart SW 185th Avenue ITS and Better Bus ProjectHillsboro5line and area needs reevaluated and monitored better for improvements there is a gridlock here every mon get through one block. Pain point Mornings and Afternoon rush hourSmart SW 185th Avenue ITS and Better Bus ProjectHillsboro5Improve this areaSmart SW 185th Avenue ITS and Better Bus ProjectHillsboro5This intersection is the WORST. I live right by it and everyday it takes up so many people's time and patientSmart SW 185th Avenue ITS and Better Bus ProjectHillsboro5Critical road connecting cooper mountain to Hillsboro and Intel. This becomes even more critical with all the second	Smart SW 185th Avenue ITS and Better Bus Project	Hillsboro	5	Get TriMet to fund this project, WAY TOO EXPENSIVE for minimal improvements.
Smart SW 185th Avenue ITS and Better Bus Project Hillsboro 5 This intersection is the WORST. I live right by it and everyday it takes up so many people's time and patient Smart SW 185th Avenue ITS and Better Bus Project Hillsboro 5 Critical road connecting cooper mountain to Hillsboro and Intel. This becomes even more critical with all the component of the co	Smart SW 185th Avenue ITS and Better Bus Project	Hillsboro	5	185th and Baseline traffic is unbearable in the mornings I have waited 3 full traffic lights for one left turn sig line and area needs reevaluated and monitored better for improvements there is a gridlock here every morn get through one block. Pain point Mornings and Afternoon rush hour
Smart SW 185th Avenue ITS and Better Bus Project Hillsboro Hillsboro S Critical road connecting cooper mountain to Hillsboro and Intel. This becomes even more critical with all	Smart SW 185th Avenue ITS and Better Bus Project	Hillsboro	5	Improve this area
	Smart SW 185th Avenue ITS and Better Bus Project	Hillsboro	5	This intersection is the WORST. I live right by it and everyday it takes up so many people's time and patienc
Smart SW 185th Avenue ITS and Better Bus Project Hillsboro 5 Baseline/185th is a sore spot when trying to get anywhere, cleaning it up, even partially, would be a boon.	Smart SW 185th Avenue ITS and Better Bus Project	Hillsboro	5	Critical road connecting cooper mountain to Hillsboro and Intel. This becomes even more critical with all t
	Smart SW 185th Avenue ITS and Better Bus Project	Hillsboro	5	Baseline/185th is a sore spot when trying to get anywhere, cleaning it up, even partially, would be a boon.
Smart SW 185th Avenue ITS and Better Bus ProjectHillsboro5Baseline to travel west, I often have to wait several traffic cycles before the light turns green. The MAX trai	Smart SW 185th Avenue ITS and Better Bus Project	Hillsboro	5	I drive this about 4 times a week and am constantly frustrated with the intersection of Baseline and 185th. Baseline to travel west, I often have to wait several traffic cycles before the light turns green. The MAX train cycle. So the traffic sits there for several cycles and backs up the traffic going straight through the light tra would make sense that while the MAX is going through to allow the traffic to turn left since there is no onco out, perhaps AI detection and sensors can figure this out and relieve some of the traffic nightmare.
Smart SW 185th Avenue ITS and Better Bus Project Hillsboro 5 This area is a nightmare during busy traffic times. There is no close freeway/highway. Free up this congest	Smart SW 185th Avenue ITS and Better Bus Project	Hillsboro	5	This area is a nightmare during busy traffic times. There is no close freeway/highway. Free up this congestion
Smart SW 185th Avenue ITS and Better Bus Project Hillsboro 5 Smart traffic signals are needed to prevent accidents in this very dangerous intersection-185th and Basel	Smart SW 185th Avenue ITS and Better Bus Project	Hillsboro	5	Smart traffic signals are needed to prevent accidents in this very dangerous intersection-185th and Baselin

I don't do anything for the traffic

ized for the volume of traffic, especially during high traffic

wehicle wear, and pollution. It may also reduce the likelihood of

ornell and the Hwy also suffers.

north/south route for the traveling public. Relief is needed to

ckups due to suboptimal settings. The loop from East Baseline Imber of cars in the left-turn lane, causing further delays when y be too close to 185th unless the station is relocated further

signal onto baseline from 185th this whole intersection, bus orning and afternoon that can take extended periods of time to

nce. Please do something!!

the planned housing projects in copper mountain.

n. When I am traveling north on 185th and want to turn left onto in will come through and will cause the left turn light to miss its raveling north because the left-hand turn lane is backed up. It coming traffic. Since it seems like no one has reasoned this

stion.

line.

Project Name	Applicant	Support Rating	Comment
Smart SW 185th Avenue ITS and Better Bus Project	Hillsboro	5	I believe that this project needs to be prioritized over other projects, as during rush hours, it becomes extre together with the MAX crossing signals.
Smart SW 185th Avenue ITS and Better Bus Project	Hillsboro	5	It is a boondoggle. Poor management light rail should've been put underground. I live 185 and Heritage Pa line, we could forget our time points to Willow Creek because of the trains poorly designed.
Smart SW 185th Avenue ITS and Better Bus Project	Hillsboro	5	I live off 197th Ave, so 185th Ave is crucial for travel in my area. There have been WAY too many deaths and improvements are an absolute necessity!
Smart SW 185th Avenue ITS and Better Bus Project	Hillsboro	5	Being a bicyclist, getting stranded on the corner when you know the light pattern and it gets interrupted by t
Smart SW 185th Avenue ITS and Better Bus Project	Hillsboro	5	PLEASE do this ASAP!!!! I have been rear-ended while waiting for the MAX. I have been nearly hit multiple ti for the Baseline roundabout turn is basically useless. No one stops where they are supposed to. This area i it.
Smart SW 185th Avenue ITS and Better Bus Project	Hillsboro	5	This has been necessary for a longtime.
Smart SW 185th Avenue ITS and Better Bus Project	Hillsboro	5	Anything that would help traffic is great.
Smart SW 185th Avenue ITS and Better Bus Project	Hillsboro	5	I'm thankful you are looking at the project from Baseline to Walker, but what about north to Hwy 26?
Smart SW 185th Avenue ITS and Better Bus Project	Hillsboro	5	One option that could ease traffic would be to hold a train if the opposite train is within 2 minutes of the Wi short period of time is just stupid. Also, the traffic at the light trying to enter 185th north just gets stuck ther
Smart SW 185th Avenue ITS and Better Bus Project	Hillsboro	5	It is LONG overdue! There have been times I have sat in the Northbound left turn lane on 185th for over 10 r train goes by. The east and westbound lanes on Baseline both get green lights, a train goes by again, and it lights while we just sit there. The logical thing would be to have the lights set so the northbound left turn light direction because it's stopped by the train but the lights aren't set up to work that way. I've seen the left tur
Smart SW 185th Avenue ITS and Better Bus Project	Hillsboro	5	Please support better traffic flow and increased bicycle and pedestrian safety by supporting this project. A
Smart SW 185th Avenue ITS and Better Bus Project	Hillsboro	5	185th is already a nightmare for cyclists and pedestrians. North/south lights are green but no walk light. Bu improve traffic flow.
Smart SW 185th Avenue ITS and Better Bus Project	Hillsboro	5	Traffic also continues north to 185th and Cornell, this could continue further north.
Smart SW 185th Avenue ITS and Better Bus Project	Hillsboro	5	Trying to turn left from 185th onto baseline by the goodwill is ridiculous. You sometimes have to wait 3-4 tir Only a few cars get through at a time. Also trying to exit out of goodwill back onto 185th is dangerous if tryin
Smart SW 185th Avenue ITS and Better Bus Project	Hillsboro	5	I drive through this area along 185th on my way to/from work three days a week. It is not uncommon for it to Baseline/185th intersection, especially while heading northbound in the morning. Improvements are defin
Smart SW 185th Avenue ITS and Better Bus Project	Hillsboro	5	Really needs a grade separation between the tracks and the road
Smart SW 185th Avenue ITS and Better Bus Project	Hillsboro	5	I pass thru this intersection every day and is by far the worst. The max line really disrupts the flow and we n Please consider this project

remely congested and obvious that the lights don't work

Parkway. And when I was driving for Tri Met, the 52 line or 88

nd serious injuries on this stretch over the last few years. These

y the passing trains is not very pleasant in the rainy weather.

times by vehicles rushing to beat the MAX. The light on 185th a is a hazard and has been for the 30+ years I have lived within

Willow Creek stop. Stopping north/south 185th traffic twice in a ere. That has to be looked at as well.

) minutes because the timing of the lights resets every time the it starts over with the east and westbound lanes getting green ight on 185th turns green when no traffic is coming the other urn lane backed up at least 20 cars at times

Accessibility is important!

Buses crossing into bike lanes. Please do what it takes to

times to get through the light. The light changes extremely fast. ing to turn left back onto 185th.

t to take over 5 minutes and 4-5 light cycles to get through the initely needed.

need a better way to get cars thru the intersection faster.

Project Name	Applicant	Support Rating	Comment
Smart SW 185th Avenue ITS and Better Bus Project	Hillsboro	5	Currenttly The MAX frequency clogs traffic at baseline and 185th. I see this as a way to fix that snarl.
Smart SW 185th Avenue ITS and Better Bus Project	Hillsboro	5	Even though the shopping areas are geographically closer to me, I will stay out of the region because it take
Smart SW 185th Avenue ITS and Better Bus Project	Hillsboro	5	The traffic lights at that intersection and regular max disruption cause significant delays and backup. The tr hard intersection to avoid to get where you need to go, not being able to turn left onto 185th from baseline f
Smart SW 185th Avenue ITS and Better Bus Project	Hillsboro	5	One of the reasons we moved from this area was how bad the traffic lights are. The timing is off so you have We lived just on the north side of 26 and getting to Aloha down 185th was so annoying that we didn't want t via 26. It should be a smooth access road that connects 26 to the 8 quickly and efficiently. Also, there are many lig yellow so you can proceed when safe, but the turning arrow lights only go red and green. This causes extra h safe to turn. These issues effect the whole area, however 185th is especially bad. I am convinced the poor h running, and road rage.
Smart SW 185th Avenue ITS and Better Bus Project	Hillsboro	5	As a central hub the Max rail changes the lights frequently and backs up 1 direction rapidly. Causing excess great.
Smart SW 185th Avenue ITS and Better Bus Project	Hillsboro	5	Please consider increasing the bus bump outs on this stretch - this alone causes tremendous backup wher Edgeway and 185th be moved to around the corner off of 185th since the bus already turns to the Sunset Tr flow it creates chaos and especially when lightrail then stops the flow immediately following this intersectiv travel over the road rather than disrupt flow so often? Once additional lines were activated, the backup in th Lumber to Baseline. Timing of the lightrail during peak rush hour also needs to be considered. We know cor timing for this area can help with the inherent limitations for vehicle traffic flow in the area. With more hous orchestration. Holding trains for crossing 185th at same time will benefit the vehicle flow for all lanes at the and then the green light changes only allowing two cars through before the lightrail signal triggers because entire intersection to improve vehicle flow.
Smart SW 185th Avenue ITS and Better Bus Project	Hillsboro	5	I am thrilled to see that the traffic issues on 185th are being addressed. I drive this almost daily and have be through in between trains! While I wouldn't normally be excited about an AI driven project, this is an area of and prioritizing the bus service is a necessary part of the plan as well. The only way to reduce traffic is to ma

kes me longer to commute into the area.

traffic control lights being synchronized would help this. It's a e further complicated things.

ve to stop at every. Single. Light. And there's SO MANY LIGHTS. t to visit business in that area. It was easier to visit Beaverton

lights that have a left turn lane where the arrow should turn ra hold up waiting for a whole light cycle when it was clear and or light and traffic timing creates excessive frustration, light

essive time. If they can merge light rail time with traffic would be

en buses block traffic flow in one lane. Can the bus stop at Transit Center? When the light is green and the bus stops the ction. Why can't a bridge over 185th be installed for lightrail to this area can push southbound traffic to a standstill from Parr ommuters on the train deserve efficient flow but orchestrated using being built, this needs to be a priority zone for he Baseline/185th intersection. Too often one train crosses se of the opposite direction train. This is a must need for that

been stuck on 185th northbound for 3 light cycles trying to get of use that this type of system is perfectly suited for. Improving nake public transportation accessible and reliable.

Project Name	Applicant	Support Rating	Comment
Smart SW 185th Avenue ITS and Better Bus Project	Hillsboro	5	Grade Separation Project on 185th @ Baseline is to Build Light Kall Bridge. It is the Worst Intersection ever. Railroad Crossings are No Longer going to be Working After Red Line Extension. Vehicles travel on 185th 10 Electric Rail Freight Train used to travel here but not anymore since 1994. It's not Freight Train it's Light Rai County, TriMet and the City of Hillsboro have been working on solutions to improve safety and mobility at th extension, we recognize this has the potential for more disruption, congestion, and crash exposure. The pro- construction contractors is to bring the light-rail tracks up and over 185th. This will allow the traffic signal to disruption of train preempts that overrides normal operation frequently out there. This rail up and over proj- did not pass this past November (see below). The local agencies are working with Metro and ODOT to have aid infrastructure funding, but time will tell with that. We have a plan B lower cost technology solution to try balance between congestion relief and need for rapid transit, but it's a problem of not enough space and to MAX was extended to Hillsboro since September 12th 1998 & Red Line was extended since August 25th 20 Every 20 Minutes on Weekends. Red Line Same Thing. Better Red Project is here It does mean 185th Traffic Corridor. It's not good to have Railroad Crossings on a Busy Street, it needs to be a Crazy Stop Sign there too Government. Instead they just flat a Crossing. Jug Handle Stepping Stone Drive for making around on North was Prohibited after they messed up on a Grade Separation Project. It used to be a Farmland of Only 2 Land with a Steep Hill on 185th @ Baseline Intersections. That's the History of Oregon of a Bad Intersection. Nov Busy Street. Railroad Crossings aren't going to be Working anymore. Railroad Crossing Activations of Every Sometime in a Future. It's going to get more worst then to get better. It'll only be down to One Lane each Dir Replaced to Shuttle Buses from Hatfield to Merlo Station. Plan Ahead of 45 Minutes to
Smart SW 185th Avenue ITS and Better Bus Project	Hillsboro	5	185th @ Baseline is a Dangerous Intersection for Railroad Crossings, Light Rail Bridge needs to be Built, Gr REPLACE TRAINS TO BUSES. RAILROAD CROSSINGS NEED TO BE GONE FOREVER.
Smart SW 185th Avenue ITS and Better Bus Project	Hillsboro	5	The lights on 185th currently make no sense resulting in backups and unsafe driving.
Smart SW 185th Avenue ITS and Better Bus Project	Hillsboro	5	Fix the max interruptions. They need to remove the surface crossing immediately and enforce the no left tu
Smart SW 185th Avenue ITS and Better Bus Project	Hillsboro	5	I drive through there often and if the Max goes by you are going to be stuck at a light longer because they are
Smart SW 185th Avenue ITS and Better Bus Project	Hillsboro	5	The Baseline Rd crossing needs to be optimized. I've driven this route consistently on weekdays for the pase baseline is a real headache during morning and evening rush hours. You can sit at that light for 5-15 minute multiple times in favor of east-west traffic on Baseline. I'd be happy with just consistently waiting 5 minutes done. Especially before the new developments come up and more traffic arrives in the coming decade. I do invested in, thank you for improving Hillsboro.
Smart SW 185th Avenue ITS and Better Bus Project	Hillsboro	5	It seems like a good idea. The functionality of that intersection seems pretty questionable at times.

er. Treatments on a Busy Intersection. We've Notice that 100,000 Times a Day & 1,000 People on Public Transit. Oregon ail MAX. Regarding 185th/Baseline, a team from Washington the 185th/Baseline crossing. With the coming red line preferred solution, based on traffic analysis and input for to operate only based on traffic demands without the pject was a part of the Metro transportation bond package that e the project included in candidates to receive future federal try to regulate train flow across 185th to try to allow a better too much traffic demand with all modes at grade. Blue Line 2024. Blue Line MAX runs Every 15 Minutes on Weekdays & ic, It's already causing Congestion, Collisions & High Crash lding a Light Rail Bridge. Grade Separation to Railroad Crossing po. Poorly they didn't have enough Funds to Project of Federal thbound 185th from Eastbound on Baseline. Left Turn Signal nes of One Travel Lane in each Direction. A Crazy Stop Sign ow a Traffic Signal is Good, but Railroad Crossing is Bad. It's a ry 30 seconds to 2 minutes is Not Good at All. Every 5 to 10 learing Southbound Vehicles & Start Non Conflict on Baseline /ate Every 6 Minutes is GOOD. Red Line Extension Railroad nly Base of Traffic Demands. MAX Train is flying over a Street r-Crossing Construction Contractors is expected to be here Direction Temporarily during Construction. MAX Trains will be Ites on Shuttle Buses will be on Washington, Baseline, 12th, Baseline & 158th. Construction will last Approximately Up to 315 Million to \$84 Million Dollars. Construction Contractors will ilding Willow Creek TC by Elevation to Elevator, Stairs & Even o Red Line will heln Fase Congestion on Customers hoarding a Grade Separation Project RIGHT NOW, IT'S VERY UNSAFE,

turns.

are two systems aren't connected.

ast 3 years and the northbound left turn lane on 185th at ites depending on the timing of the MAX, and get skipped over es, but something about the timing of that left turn needs to be do appreciate that this route is being evaluated and seriously

Project Name	Applicant	Support Rating	Comment
Smart SW 185th Avenue ITS and Better Bus Project	Hillsboro	5	Can we Permanently Eliminate All Railroad Crossings on Trimet Property? 100% to be replaced to Grade Se don't want people to die.
Smart SW 185th Avenue ITS and Better Bus Project	Hillsboro	5	185th at Baseline is a Bad Intersection, Light Rail Bridge needs to be Bulit
Smart SW 185th Avenue ITS and Better Bus Project	Hillsboro	5	185th at Baseline is a Dangerous Intersection, Grade Separation Project needs to be Right Now. They were back in 2020. Very Urgent to Build a Light Rail Bridge. RAILROAD CROSSINGS TO BE GONE FOR GOOD. AI STraffic Moving.
Smart SW 185th Avenue ITS and Better Bus Project	Hillsboro	5	We need to widen 185th to 7 Lanes from Cornell to Baseline. Goodwill Entrance needs to be Right In & Righ Intersections on 185th at Baseline. NE Right Turn Lane & Pedestrian Island. Add a Eastbound Right Turn La be Build, RXR Crossings to be Removed Permanently. Add 2nd Northbound Left Turn Lanes on 185th at Wa & Westbound 2 Left Turn Lane & Right Turn Lane on Walker at 185th.
Smart SW 185th Avenue ITS and Better Bus Project	Hillsboro	5	Railroad Crossings & Jug Handle on Stepping Stone Drive needs to be Removed Permanently cause it's Uni between Johnson to TV Highway.
Smart SW 185th Avenue ITS and Better Bus Project	Hillsboro	5	We need to Permanently Eliminate All Train Preempts at a nearby Railroad Crossings on Trimet Property. A Intersections that is Dangerous need to be Fixed. Intersections on 185th at Baseline, 205th at Quatama, C at Hocken & Hall at Crescent. Once we get the Federal Government fundings is to do Grade Separation Pro Trimet Property need to be replaced to Bridges Only. We went Everybody to Save Life's & Ease Congestion.
Smart SW 185th Avenue ITS and Better Bus Project	Hillsboro	5	We need to Permanently Eliminate All Train Preempts at an Intersections at nearby Railroad Crossings on 1 185th at Baseline, Cherry at Century, 205th at Quatama, Merlo Road at Bus Yard, Hocken at Milikan Way &
Smart SW 185th Avenue ITS and Better Bus Project	Hillsboro	5	We need to Get rid of All Railroad Crossings on Trimet Property. 100% to be Grade Separated Bridges Only.
Smart SW 185th Avenue ITS and Better Bus Project	Hillsboro	5	That intersection is horrible. I travel it 5 mornings a week and it takes at least 10 minutes to get through it. T northbound traffic gets skipped multiple times because of the max.
Smart SW 185th Avenue ITS and Better Bus Project	Hillsboro	5	Having lived 20 years on the street at the base of this prject, I have seen traffic and traffic jams back up traf into the area with increasing traffic. More often than not, traffic is backed to my neighbor forcing us to drive anywhere when I really just want to go north. With thenew housing at the baseline & 185th intersection as w point of a Max station there if you can't get to it? My shopping takes place in Beaverton because that is the having crossings between Baseline and Johnson road. Fixing the traffic here has been discussed for years w projects that compound the traffic The traffic is going through neighborhoods, many without sidewalks for time we get some help.
Smart SW 185th Avenue ITS and Better Bus Project	Hillsboro	5	Add a Bus Only Lane is a Good Idea to get away for Congestions. I wonder if we can add a Bike Signal & Bus Thru. Train Preempts does need to be Eliminated First before Railroad Crossings. We definitely need a Ligh in 2028.
Smart SW 185th Avenue ITS and Better Bus Project	Hillsboro	5	All Railroad Crossings in the Entire State of Oregon 100% need to be Gone for Good. Cause we don't want F Tunnels Only. Rather an Overpass or Underpass.
Smart SW 185th Avenue ITS and Better Bus Project	Hillsboro	5	185th at Baseline is a Bad Intersection, Light Rail Bridge needs to be Built.

Separation Bridges Only. Cause it's a Frequent Service & We

re supposed to start Construction before Red Line Extension I Smart Technology Robots will help make sure to keep the

ght Out Only. We need 2 Left Turn Lanes on each corner of the ane. 2 Eastbound Left Turn Lanes. A Bridge for MAX needs to /alker, Cornell & Evergreen. Add Southbound 2 Left Turn Lanes

nnecessary. Add a 3rd Southbound Travel Lane on 185th

An Al Sensors Robots can help Reduce Congestions. The Cherry at Century, Merlo at Trimet Bus Yard, Milikan Way Way roject. Start with 185th & All of the Railroad Crossings on n.

Trimet Property. 100% AI Technology with Robot Sensors. On & Hall at Crescent.

ly. Cause we don't want People to Die.

The max messes up traffic signals and sometimes the

raffic continue to increase. More and more housing is jammed ve south and through neighborhood backstreets to go s well as that east on Baseline it will only get worse. What is the ne only way I can drive. Bus service is out of the question by not s with people acknowledging the problem, but only passing or pedestrians, just trying to get through a normal day. Its past

IS Signal. Crosswalks need to come on, When Train Passes th Rail Bridge. Construction was expected in 2025 ow it will be

t People to Die. All of them to be Grade Separated Bridges or

Project Name	Applicant	Support Rating	Comment
Smart SW 185th Avenue ITS and Better Bus Project	Hillsboro	5	185th at Baseline is a Dangerous Intersection, Light Rail Bridge needs to be Built.
Smart SW 185th Avenue ITS and Better Bus Project	Hillsboro	5	185th at Baseline is a Terrible Intersection, Light Rail Bridge needs to be Built.
Smart SW 185th Avenue ITS and Better Bus Project	Hillsboro	5	185th at Baseline is a Horrible Intersection, Light Rail Bridge needs to be Built.
Smart SW 185th Avenue ITS and Better Bus Project	Hillsboro	5	185th at Baseline is the Worst Intersection ever, Light Rail Bridge needs to be Built.
Smart SW 185th Avenue ITS and Better Bus Project	Hillsboro	5	it's not Good to have Railroad Crossings on Busy Street, which is 185th at Baseline. We need a Light Rail Bi
Smart SW 185th Avenue ITS and Better Bus Project	Hillsboro	5	Can We disrupt the MAX Trains on the Westside of Hillsboro between Hatfeild to Merlo Station. 10 Stations Project on 185th at Baseline. Shuttle Buses can run up to 2 years at the time of Construction.
Smart SW 185th Avenue ITS and Better Bus Project	Hillsboro	5	185th Traffic is Extremely Bad during the Rush Hour. There is way too many MAX Trains it's a Frequently Se Every 30 seconds to 2 minutes. Railroad Crossings & Train Preempts need to be Eliminated Permanently. A Now. Start Construction as soon is possible. Temporarily suspend MAX in Hillsboro between Hatfeild to Me
Westside Trail Segment 1 - King City	King City	1	This trail is of no benefit at all to my community, king city. This will increase traffic to an already congested The plan includes construction of a community park which we already have. It is not a need at all for the co developer . I beg you not to fund Westside trail. Thank you
Westside Trail Segment 1 - King City	King City	1	It is widely voted against by the residents of King City. Current City manager, Legal Counsel, and several sin not be there very much longer. Washington County should spend funds on realistic projects that have a ch
Westside Trail Segment 1 - King City	King City	1	I live in Edgewater, so I will be directly affected by this Westside trail. Traffic and parking is already a nightr facilities directly across residential houses does not increase the value of any residential house at all. In s neighborhood. We already have a park with the same facilities they want to build. We do not need another Westside trail be put to better use, where there is a need.
Westside Trail Segment 1 - King City	King City	1	The City would have to use Eminent Domain to complete the project. The City does not own the properties.
Westside Trail Segment 1 - King City	King City	2	This looks like a nice project but would like to see it connected to an overall master plan for King City that a
Westside Trail Segment 1 - King City	King City	3	This probably would have been a 5 if the question had zoomed into the correct location. I can't tell where it transportation options.
Westside Trail Segment 1 - King City	King City	3	I'm in favor of power line trails on principle, and it would be great to be able to bike from Tualatin to Bethan ecologically destructive and badly-planned expansionary ambitions out to Roy Rogers Rd. This stretch of the protected.
Westside Trail Segment 1 - King City	King City	5	This new trail segment would provide crucially important connectivity in a rapidly-developing part of the mo

Bridge Immediately Built.

ns to be Closed for 2 Years while we do Grade Separation

Service Every 7 Minutes. Causing Railroad Crossings to activate A Grade Separation Light Rail Bridge needs to be Build Right Merlo Station. Shuttle Buses to run at 10 Closed MAX Stations.

ed small community. More traffic brings more noise and crime. community. The only beneficiary in this project will be the

sitting Councilors who continue to push the King City TSP will chance to go through.

ntmare for us and this trail is going to make it worse. Park play short, the trail is going to bring very negative effects to the er park. I am asking that the grant money intended for the

es. This is very controversial in the area.

accounts for future growth. e it is but am generally in favor of increasing active

any someday, but I worry this is going to enable King City's the river and the natural resources around it need to be

metro area. This is a vital improvement.

Project Name	Applicant	Support Rating	Comment
Westside Trail Segment 1 - King City	King City	5	The West Side Trail is great and should be extended/expanded as much as possible. Connection to the Tua
Westside Trail Segment 1 - King City	King City	5	Great project, let's get r' done!
Westside Trail Segment 1 - King City	King City	5	With the UGB recently expanded to the west side of this corridor and new urban development on the way, reprovide an important N-S extension of the Westside Trail, it will include important short E-W crossings. In transportation route between Beef Bend Rd. and Tualatin River. 99W still has several serious gaps for pede
Westside Trail Segment 1 - King City	King City	5	Important connection to the King City Park and contributes to closing gaps in our regional multi-use trail ne
Westside Trail Segment 1 - King City	King City	5	I am very excited to see this happen!
Westside Trail Segment 1 - King City	King City	5	I would love to see this project happen! I live off of 131st on Bedford St. It would be so nice to have safer pa connect all the way with the trail to Wilsonville!!!
Westside Trail Segment 1 - King City	King City	5	Would love a fenced in dog park area
Westside Trail Segment 1 - King City	King City	5	The linked connection between beef bend and the KC park is a great idea. The upgrades to the space that i community is very exciting.
Westside Trail Segment 1 - King City	King City	5	This will be an essential link to the exisiting trail system.
Westside Trail Segment 1 - King City	King City	5	Here's another GREAT opportunity to create a new off road trail and enhance connections to a park, the rive quality of life and recreational opportunity serving local residents!
Westside Trail Segment 1 - King City	King City	5	More North south connections to the Tualatin River are needed. The more connections and public access a wonderful asset it is to our regional community.
Westside Trail Segment 1 - King City	King City	5	Would love to see this project happen. I think it would allow so many of us both bicycle and pedestrian acc walking/biking along 99W, which I would be afraid to do. Seems like so many could benefit from this.
Cedar Creek/Ice Age Tonquin Trail: Roy Rogers - OR 99W	Sherwoord	1	Nice to have but more pressing problems to solve/alleviate.
Cedar Creek/Ice Age Tonquin Trail: Roy Rogers - OR 99W	Sherwoord	2	how does a walking path cost \$9m? Is that really good use of Tax Payer funds? Is there an alternative way to
Cedar Creek/Ice Age Tonquin Trail: Roy Rogers - OR 99W	Sherwoord	4	This is a great trail project and would connect neighborhoods and schools.
Cedar Creek/Ice Age Tonquin Trail: Roy Rogers - OR 99W	Sherwoord	4	Sure why not although spending on a park is more important than the 185th traffic it seems
Cedar Creek/Ice Age Tonquin Trail: Roy Rogers - OR 99W	Sherwoord	4	I take it this is a standalone trail. It doesn't connect to any other existing trails. They need something in thi be covered.
Cedar Creek/Ice Age Tonquin Trail: Roy Rogers - OR 99W	Sherwoord	4	This trail will help connections to nature and neighborhoods for people walking and biking quickly and safe
Cedar Creek/Ice Age Tonquin Trail: Roy Rogers - OR 99W	Sherwoord	4	As an active runner and cyclist, I am always for construction of trails
Cedar Creek/Ice Age Tonquin Trail: Roy Rogers - OR 99W	Sherwoord	5	Please, please fund this new trail segment. This area desperately needs new trail connectivity, and this prochildren, as well as all bikers and pedestrians, to recreate. Please fund.
Cedar Creek/Ice Age Tonquin Trail: Roy Rogers - OR 99W	Sherwoord	5	This trail would provide a critical link through the City, enabling peds and bikes to traverse north-south with collector roadways. This trail connection would provide direct access to schools and parks, and would link other amenities.
Cedar Creek/Ice Age Tonquin Trail: Roy Rogers - OR 99W	Sherwoord	5	I think making it easier to get around by non-motorized transportation is very important for pleasure and ut

ualatin River Greenway ideal.

r, now is a perfect time to fund this project. Not only will it In King City, it would be the only continuous active edestrians and cyclists.

network.

paths to walk and ride bikes on. I hope to someday see it

at include walk ability, and more useable space for the growing

river and local neighborhoods! This one is a no brainer for

is added to the riverfront, the more people will realize what a

ccess to parks and trails that would otherwise require driving or

to construct this?

his area, but there is a gap in the financing, hopefully that can

afely limiting vehicle trips within the neighborhood

project would provide an invaluable, safe place for families and

vithout having to be on the heavily trafficked arterial and nk up with other city trails to provide access to commercial and

utility.

Project Name	Applicant	Support Rating	Comment
Cedar Creek/Ice Age Tonquin Trail: Roy Rogers - OR 99W	Sherwoord	5	Good project, let's make it happen.
Cedar Creek/Ice Age Tonquin Trail: Roy Rogers - OR 99W	Sherwoord	5	I strongly support the proposed trail project. This new trail would provide valuable recreational opportunition health through outdoor activity, and enhance our community's connection to nature. It will connect neight kids to take bikes to school. One improvement to this project could be made if it included a pedestrian cro connecting now disconnected part of Sherwood.
Cedar Creek/Ice Age Tonquin Trail: Roy Rogers - OR 99W	Sherwoord	5	What makes THIS project GREAT is that it connects with two other off road trails, lengthening the opportun road. It may also provide an off road connection for cyclists, too, using road ways. I think this really serves Let's make this one happen!
North Dakota Street (FannoCreek) Bridge Replacement	Tigard	1	There is already access to Fanno Creek trail less than 1,000 ' south of this intersection on SW Tigard St, AN downtown Tigarrd. This proposed project is an \$8,000,000 boondoggle. Repair our existing infrastructure i have a broader benefit, don't build new infrastructure that will benefit very few when an acceptable alterna
North Dakota Street (FannoCreek) Bridge Replacement	Tigard	1	this is infrastructure for cars not for people
North Dakota Street (FannoCreek) Bridge Replacement	Tigard	3	A full cycle track would be preferable to a bike lane.
North Dakota Street (FannoCreek) Bridge Replacement	Tigard	4	As the City of Tigards close proximity to Portland continues to drive growth, building upon infrastructure su
North Dakota Street (FannoCreek) Bridge Replacement	Tigard	5	The Fanno Creek Trail is a vital connection for bikes and pedestrians, and rebuilding this bridge to accomn
North Dakota Street (FannoCreek) Bridge Replacement	Tigard	5	This is a critical piece of infrastructure in the city's bike/ped network.
North Dakota Street (FannoCreek) Bridge Replacement	Tigard	5	Increased pedestrian and bike mobility is so good for citizens! It improves our health and motor vehicle sa
North Dakota Street (FannoCreek) Bridge Replacement	Tigard	5	yes, please! And thank you!
North Dakota Street (FannoCreek) Bridge Replacement	Tigard	5	that this bridge needs to be replaced
North Dakota Street (FannoCreek) Bridge Replacement	Tigard	5	pls replace dis bridge it so bad
North Dakota Street (FannoCreek) Bridge Replacement	Tigard	5	replace the bridge!
North Dakota Street (FannoCreek) Bridge Replacement	Tigard	5	This is a wooden bridge that has little life remaining. It is also a gateway to the heavily used Franno Creek p biking. Failure to replace this wooden bridge would result in significant impacts to the community.
North Dakota Street (FannoCreek) Bridge Replacement	Tigard	5	Can we Build a Pedestrian Bridge over North Dakota with the Ramps. Also to Eliminate Railroad Crossings
North Dakota Street (FannoCreek) Bridge Replacement	Tigard	5	The Fanno Creek trail is by far the best trail in the region. This will improve it.
North Dakota Street (FannoCreek) Bridge Replacement	Tigard	5	Please add in bike lanes! This is too narrow currently for pedestrians and bikers

ities for residents of all ages and abilities, promote physical hborhoods via now missing walking and biking paths and allow rosswalk with traffic lights through Roy Rogers Road,

unity for people to really get out and walk a good distance off es the quality of life and recreational needs of local residents.

AND via the paved pedestrian path from SW Tiedman Ave to e in the form of pothole repair and pavement overlays that will mative already exists.

such as the Dakota St bridge replacement is critical

nmodate bike lanes is crucial. Please fund this project.

safety.

providing north and south connections to those walking and

gs to an Grade Separated Underpass.

Project Name	Applicant	Support Rating	Comment
North Dakota Street (FannoCreek) Bridge Replacement	Tigard	5	This is a frequently used route for all modes of transportation.
North Dakota Street (FannoCreek) Bridge Replacement	Tigard	5	This bridge needs improvements to allow safe usage by automobiles, pedestrians and cyclists. Today it's a community.
North Dakota Street (FannoCreek) Bridge Replacement	Tigard	5	This is currently a dangerous place for cars and pedestrians, prone to flooding and heavily used by vehicles appreciated and are overdue.
North Dakota Street (FannoCreek) Bridge Replacement	Tigard	5	This bridge is our only direct line into Tigard's downtown. The bridge is narrow, only has pedestrian and safe
North Dakota Street (FannoCreek) Bridge Replacement	Tigard	5	This will serve as a key enhancement to the fanno creek greenway trail and is desperately needed!
North Dakota Street (FannoCreek) Bridge Replacement	Tigard	5	This area is used by bike riders and pedestrians. When my kids were little, we rode bikes to the trail and cro frightening. But the trail, park, and playgrounds were worth it. Please make it safer to get there!
North Dakota Street (FannoCreek) Bridge Replacement	Tigard	5	This section is so dangerous for bikes and pedestrians
North Dakota Street (FannoCreek) Bridge Replacement	Tigard	5	Sidewalks. Area safety.
North Dakota Street (FannoCreek) Bridge Replacement	Tigard	5	This is a critically necessary projet!
North Dakota Street (FannoCreek) Bridge Replacement	Tigard	5	It is necessary to keep this area safe and accessible.
North Dakota Street (FannoCreek) Bridge Replacement	Tigard	5	Critical link of the greenway trail supporting bikes and pedestrians.
North Dakota Street (FannoCreek) Bridge Replacement	Tigard	5	This crossing has a lot of traffic, but is confusing and unsafe. It would be wise to create a safer crossing for
North Dakota Street (FannoCreek) Bridge Replacement	Tigard	5	This project is long overdue with a temporary fix that was supposed to last 5 years, which it has exceeded. before it collapses, resulting in hundreds of commuters and residents having to find long detours. This proj
North Dakota Street (FannoCreek) Bridge Replacement	Tigard	5	the addition of pedestrian safety features would make this trail crossing so much safer. When I bike or wall across. In the winter time, if the rains are heavy, this area floods and debris has been known to flow down a time and fuel to do so.
North Dakota Street (FannoCreek) Bridge Replacement	Tigard	5	Bridge is too small and needs sidewalks on both sides.
			I have loved off of North Dakota St. Since 1987 (38 years). These old and narrow bridges are a true hazard to on the outside of the bridge helps, but it's not a permanent solution, and it's only on one side of the road, for hill. Especially dangerous at night.
North Dakota Street (FannoCreek) Bridge Replacement	Tigard 5		I have seen other bridge replacements in the area that were done right and I have been patiently waiting for time! Let's not lose this chance to upgrade this important artery road and make it safer for all. And by the v trail which intersects the road a few hundred feet west of the bridge.

a hodgepodge solution that could benefit our Tigard

es, bikers, and pedestrians. Any improvements would be

afe bike space on one side. It is also flood prone.

rossing the bridge and riding on the road without sidewalk was

for Fanno Creek bike path users.

. If it is not funded the bridge may need to be closed, hopefully oject should be a given and not have to undergo public opinion.

alk across with my dog, I'm ultra cautious and eager to get and hit the bridge. I try to go around it, even though it adds

d to both cars and bikes. The addition of the wooden bike lane , forcing bikers and pedestrians to cross the street on a blind

for the North Dakota bridge to be addressed. And NOW is the e way, it will also act as a safe "off ramp" for the Fanno Creek

Project Name	Applicant	Support Rating	Comment
North Dakota Street (FannoCreek) Bridge Replacement	Tigard	5	Improved Safety and decreasing Enviromental impact are the greatest issues this project will address, The west on the North Dakota over the train tracks, you are often blind of pedestrian traffic or stopped cars at there. The Fanno Creek trail is a major foot traffic arterial that crosses this road, near the bridge. The wetla improved crossing., drainage and water management.
North Dakota Street (FannoCreek) Bridge Replacement	Tigard	5	North Dakota Street is EXTREMLY dangerous at the bridge. Pedestrians & cyclists have NO safe way to get a there (that I know if)
North Dakota Street (FannoCreek) Bridge Replacement	Tigard	5	Pedestrians, bikers, dog walkers etc walk the bridge right now without a bike path or sidewalk and it's extre
North Dakota Street (FannoCreek) Bridge Replacement	Tigard	5	There is a significant amount of bicycles and pedestrians who use this space. Updating it would improve th
North Dakota Street (FannoCreek) Bridge Replacement	Tigard	5	Long overdue, also, warning lights on the pedestrian crossing in front of the bridge a critical safety need, VI
North Dakota Street (FannoCreek) Bridge Replacement	Tigard	5	Hundreds of pedestrians, and their dogs, walk or bike across North Dakota daily at the Fanno Creek trail/N most dangerous in the area because pedestrians walking or bicycling on Fanno Creek trail must walk along they can walk across the cross walk to reconnect to the trail on the other side. This crosswalk does NOT had directly across the road from each other as you can see from the map. There are no sidewalks on North Da the side of the road, right at the exit of this busy narrow bridge. If the new bridge includes an under path/pa separate from the road traffic (much like the Fanno Creek Trail underpass below Scholl's Ferry Rd.), on No Fanno Creek Trail much safer for everyone.
North Dakota Street (FannoCreek) Bridge Replacement	Tigard	5	This project would address a severely lacking safety situation on North Dakota steer. The limited (zero) sho and vehicles are right on top of each other. I live off of SW 106th street, just one block away from this space needs. If it hasn't happened already, this area is ripe for a terrible accident and should be a top priority to a corner of greenburg and Tiedman (where N Dakota meets), a lengthy left turn lane and a railroad crossing, cycle traffic to safely navigate the area and access the Fanno Creek trail. The bridge is narrow and low-lying and dark mornings, increasing the danger immensely, A new bridge an cycle paths would liven up the road trail and access the area.
North Dakota Street (FannoCreek) Bridge Replacement	Tigard	5	Biggest piece is to make sure to add a sidewalk to connect the north side of the bridge/street up all the way to the crosswalks and lights.
North Dakota Street (FannoCreek) Bridge Replacement	Tigard	5	This is a primary artery that carries many daily cars from downtown Tigard and the Washington Square Mall likely reroute by a major park and church or thru downtown Tigard. This will stress other already busy traffic well. Additionally the additions of Walking and Biking connections will significantly reduce foot traffic that North Dakota is a more direct connection than is Tigard Street. Finally, provided this bridge is not fixed or ir from the only easily accessible thru road to get to downtown Tigard and to Highway 217.

e gridge and road here is quite narrow and if you are headed the crossing. Many accidents and near misses occur annually and, creek and Tualatin River will benefit greatly from an

t across the bridge. I am surprised no one has been hit by a car

remely dangerous.

the safety of those who are already using it.

VERY dangerous!

North Dakota road "crosswalk". This crosswalk is one of the ng North Dakota'a narrow street for approximately 100 ft before nave a flashing yield/caution sign. The trail heads are not akota here so pedestrians end up walking or bicycling along bass for the Fanno creek pedestrians to remain on the trail and North Dakota, this project would make both North Dakota and

nould and only partial wooden. foot bridge mean pedestrians ce and can personally vouch for the improvements this area address. Further, with weekend stores and events on the , this area is tightly congested with no opportunity for foot or ng, adding to the danger level, especially during cold, foggy, d while making it more safe and welcoming for folks to use the

ay to Greenburg road. Making it safe for people to walk/bike up

all to the cross street of 121st. Without this bridge traffic will ic corridors that take significant bike and walking traffic as t cuts from the Fanno Creek trail over to Main Street because improved, it will cut off most homeowners along North Dakota

Project Name	Applicant	Support Rating	Comment
North Dakota Street (FannoCreek) Bridge Replacement	Tigard	5	North Dakota Street is a major daily thru street for people living between 121st street and Tiedeman. Witho be land locked and forced to use more residential streets to access Highway 217. Additionally the daily traf Scholls Ferry and gain access to 121st would be forced to reroute around this bridge and would put major t significantly more residential and foot traffic oriented. Finally, it would add a more direct connection to dow time requires pedestrians to walk on the street or on incomplete sidewalks. It is a common occurrence to h location. Better connection here to the Fanno Creek and downtown Tigard trail would be welcome for safet 121st carries significant daily traffic (thousands of daily cars) which without this bridge would be forced to connector bridge before it is no longer structurally sound and safe for passage.
North Dakota Street (FannoCreek) Bridge Replacement	Tigard	5	It would not only support the neighborhood, but allows better throughfare for emergency services, not just
North Dakota Street (FannoCreek) Bridge Replacement	Tigard	5	The successful funding of this project is crucial to the progress of Tigard and the surrounding areas.
North Dakota Street (FannoCreek) Bridge Replacement	Tigard	5	The North Dakota Fanno Creek bridge is an absolutely critical bridge, and losing vehicular traffic over it wou and most importantly, increase emergency response times. Please fully fund this bridge's replacement at t
North Dakota Street (FannoCreek) Bridge Replacement	Tigard	5	North Dakota is a major traffic street in the neighborhood. Closure of this street out onto greenburg would H significant traffic congestion to the surrounding roads I worry that the lack of this bridge would prolong eme
North Dakota Street (FannoCreek) Bridge Replacement	Tigard	5	If this bridge closes to auto traffic, the congestion on Scholls Ferry Road and Tiedeman will be a nightmare! during rush hour/ school buses/ and train crossing delays!
North Dakota Street (FannoCreek) Bridge Replacement	Tigard	5	Replacement of this bridge is of utmost importance to continue to support appropriate efficiency of travel a will create traffic bottlenecks; overcongestion in some parts of the city, and longer travel times for all. Pleas livability in our community.
North Dakota Street (FannoCreek) Bridge Replacement	Tigard	5	Bridge is unsafe. Too often vehicles use the middle of the bridge taking both lanes to cross creating near minearby Fanno Creek trail.
North Dakota Street (FannoCreek) Bridge Replacement	Tigard	5	This project would have a great impact on the immediate and surrounding communities.
North Dakota Street (FannoCreek) Bridge Replacement	Tigard	5	This would greatly make the community better for our children and safety.
North Dakota Street (FannoCreek) Bridge Replacement	Tigard	5	Build a Pedestrian Bridge and Railroad Bridges. RAILROAD CROSSINGS NEED TO BE GONE FOR GOOD, WE
North Dakota Street (FannoCreek) Bridge Replacement	Tigard	5	The current bridge needs to be replaced as it's just waiting for a tragedy to happen. Either a pedestrrian will narrow.
North Dakota Street (FannoCreek) Bridge Replacement	Tigard	5	There is a lot of pedestrian traffic as well as car traffic. We need to keep everyone safe.
North Dakota Street (FannoCreek) Bridge Replacement	Tigard	5	While i've heard that some people are apprehensive to support this project because of its "excessive" cost those involved that there are very few other alternates to this bridge if not approved. And if weight restrictio residents, both young children and elderly individuals will have to travel even further out of the way to get w unnecessary stress on the other parts of the transportation system. The City of Tigard has proven to be one projects, i find it best to trust the experts when making decisions like this, and Tigard has proven time and t

nout it most people living between Tiedeman and 121st would affic for commuters exiting Highway 217 to avoid traffic on r traffic burden on Tiagrd St as an alternate route which is owntown Tigard and the the Fanno Creek trail which at this have people walking at night in the dark on the road in this ety. North Dakota as a connector street between 217 and to congest other less efficient streets. Please fix this vital

t improving lives, but saving them as well.

ould exacerbate already bad congestion in surrounding areas t the earliest possible opportunity. Thank you!

Heavily impact the surrounding area. In addition the nergency responser response times.

re! Tiedeman and Scholls Ferry are already a mess - more so

l and appropriate traffic flow. If the bridge is not replaced, it ease place high priority on this project to promote continued

misses with incoming traffic. Also it does not connect to the

VE DON'T WANT PEOPLE TO DIE.

ill get hit or a head on collision will happen since it is so

st and "extra" and "unnecessary" features, i want to remind ions are put into place and alternates have to be exercised, city where they need to go, inconveniencing them and also adding e of the best stewards of their dollars, budgets, and CIP I time again to be the experts.

Project Name	Applicant	Support Rating	Comment
North Dakota Street (FannoCreek) Bridge Replacement	Tigard	5	This would help keep our community safe since it is so close to the local library and park.
North Dakota Street (FannoCreek) Bridge Replacement	Tigard	5	The bridge too narrow to accommodate bicycles and two lanes of cars simultaneously. A lot of pedestrians from the Fanno creek trail to nearby bus routes and to the heritage trail for quick access to downtown Tigard during very high water events.
North Dakota Street (FannoCreek) Bridge Replacement	Tigard	5	I think this project would be very helpful in making Tigard more walking-and biking-friendly, and believe it w pedestrian/bicycle traffic and this project could alleviate that, as well as provide a transition to the Fanno C
North Dakota Street (FannoCreek) Bridge Replacement	Tigard	5	This bridge has needed to be widened and made safer for years! As a motorist, it is too narrow for two larger anxiety for clipping side mirrors (which can cost plenty to replace). But the worst is that a person who uses road, I have had several near misses from motorists. It will make biking much safer, aid in being eco-friendl Metro to help Tigard fix this bridge and make it safer!
North Dakota Street (FannoCreek) Bridge Replacement	Tigard	5	The bridge is used by vehicle, bike, and pedestrian traffic and saftey and integrity are vital.
North Dakota Street (FannoCreek) Bridge Replacement	Tigard	5	The neighborhood surrounding this bridge has grown exponentially in recent years. Traffic has increased, al pass cars have to wait. When wide trucks go over it the other direction can't fit. Not to mention the huge am each month when the estate sales are happening. Please help make this road safer for our neighborhood a
North Dakota Street (FannoCreek) Bridge Replacement	Tigard	5	This bridge is dangerous and needs to be replaced. It's scary to drive across. How has this not been replace
North Dakota Street (FannoCreek) Bridge Replacement	Tigard	5	The bridge lanes are too narrow for most cars to drive over it and stay in their lane.
North Dakota Street (FannoCreek) Bridge Replacement	Tigard	5	This is a main road that would cause major disruption if the bridge fails or needs to be removed.
North Dakota Street (FannoCreek) Bridge Replacement	Tigard	5	I live just up the street from this bridge. I have two small children and we like to go out walking and biking. A bridge is currently very narrow and buses have to drive in the center to get accross safely. This would make
North Dakota Street (FannoCreek) Bridge Replacement	Tigard	5	Very heavily used area near school and park. Could definitely use improvement, some additional space and
North Dakota Street (FannoCreek) Bridge Replacement	Tigard	5	Highly utilized industrial, residential and commercial area.

ns and cyclists travel along this section of ND as it connects ard. Also the bridge is low and floods every few years or so

would be well-used. I feel this area is currently not very safe for Creek Greenway trail. I would enjoy using it!

ger trucks/SUVs to cross at the same time. There is plenty of es it for other modalities. As a cyclist and pedestrian on this ndly, and keep a car off the road for small local errands. I urge

and the bridge cannot accommodate it. When bikes try to amounts of walking traffic the road sees on the first weekend and the people who use this road daily

ced?

. Additionally, I drive along this route multiple times a day. The ke a big impact on our community if this bridge was replaced.

and safety improvements. Did I mention it's very heavily used??

Project Name	Applicant	Support Rating	Comment
North Dakota Street (FannoCreek) Bridge Replacement	Tigard	5	The Fanno Creek Bridge being considered for replacement is very narrow for just cars to use, and it is also a route to nearby communities via the Fanno Creek Trail and from nearby neighborhoods. The lack of sidew a serious safety issue for all users, in particular for people and bicyclists sharing the road with the high volu schools, businesses and accessing nearby highway 217. Pedestrians have no sidewalk on either side and fast moving cars rolling by. Bikes have to share the narrow lanes with cars too, which is risky especially at the North Dakota has the high volume of traffic as it is one of the major feeder routes from the commiunities to Please consider this project as a priority for neighborhood safety.
North Dakota Street (FannoCreek) Bridge Replacement	Tigard	5	This is a heavily traveled street and the bridge creates a safety issue for pedestrians walking or biking as the hitting the pedestrian or getting hit by on coming traffic
North Dakota Street (FannoCreek) Bridge Replacement	Tigard	5	much needed improvement for this heavily used thoroughfare whicj at present is dangerous for pedestrian
, , ,	Tualatin Hills Parks and Recreation District	1	Too expensive to make. Consider alternatives. How many pedestrians will walk this 30 million project?
Westside Trail Pedestrian and Bicycle Bridge Over Highway 26	Tualatin Hills Parks and Recreation District	1	WASTE TAX PAYERS HARD EARNING MONEY.
, ,	Tualatin Hills Parks and Recreation District	1	I use the THPRD Trail System extensively for my exercise while riding my bicycles (I have 3). One route take Road, then to the Rock Creek Trail and traveling under Hwy 26, along the Rock Creek Blvd. to the east-wes then West Union to Bethany Road, and across Hwy. 26 toward home. Having the Westside Trail Pedestriar my exercises. I'm retired, and 79, and my bicycling is my "anti-aging" machine. The trail system is a huge a -
Westside Trail Pedestrian and Bicycle Bridge Over Highway 26	Tualatin Hills Parks and Recreation District	1	this is in a little use area, and perhaps specific to a few in the nearby HS. location does not justify the use c
Westside Trail Pedestrian and Bicycle Bridge Over Highway 26	Tualatin Hills Parks and Recreation District	2	\$30m for a bridge? Dont we have surfact streets now to cross highway 26? Do we really need to add anothe outragious. Lets try to find a cheaper alternative. Yes I do use walking and biking paths. I am a cyclist, so it o
Westside Trail Pedestrian and Bicycle Bridge Over Highway 26	Tualatin Hills Parks and Recreation District	2	I would like to support this project but it is missing a key connection from the east end of Greenbriar PKWY fails to link neighborhoods south of the highway to Sunset HS. Users will still have to go out of direction to N link is created.
, ,	Tualatin Hills Parks and Recreation District	3	While this project would be really cool I don't think I'd use it much as Greenbrier is not a destination for me though and if legal and signed would add value and usage.

o used by all types of vehicles, pedestrians and bicyclists en ewalks there and the extreme narrowness of the road/ bridge is olume of vehicle traffic traveling down North Dakota Road to nd have to walk next to the bridge railing and very close to the at the rate of speed the vehicles are traveling at that point. to the tigard business area and the freeways.

there is no safe way to cross the bridge and cars risk either

ans and cyclists of whom there are many

kes me from my address just off Mission Oaks Drive to Walker est Rock Creek Trail, and take it to the Waterhouse Trail south, an and Bicycle Bridge would greatly facilitate another route for advantage for me and my wife, which we use almost daily.

e of funds.

her. Making a personalized path at a cost of \$30M is it effects me aswell.

VY to NW Meadow Drive. Without that connector the project o Murray or 158th. The network is still incomplete unless that

ne. Cutting thru parking lots to 150th and Pioneer is possible

Project Name	Applicant	Support Rating	Comment
Westside Trail Pedestrian and Bicycle Bridge Over Highway 26	Tualatin Hills Parks and Recreation District	4	I think I am in favor of this project. Anything to cut down on the congestion in Beaverton is a good thing!
Westside Trail Pedestrian and Bicycle Bridge Over Highway 26	Tualatin Hills Parks and Recreation District	4	While we continue trying to make increase housing in these areas this could be a main thoroughfare for pe
Westside Trail Pedestrian and Bicycle Bridge Over Highway 26	Tualatin Hills Parks and Recreation District	4	Why is this so far East? By having the bridge go over Hwy26 near NW 174th and Bronson you can not only c Oaks) but also allow people to be close enough to walk to all off the Tanasabourne services. Once you get nothing but neighborhood for miles.
Westside Trail Pedestrian and Bicycle Bridge Over Highway 26	Tualatin Hills Parks and Recreation District	4	While an active cyclist and runner, this seems really expensive for a bike/ped bridge. I also disagree with th marginalized communities & improving safety/access to transit, schools. These aren't marginalize comm children would not use it since Hwy 26 is a boundary and are served by buses
Westside Trail Pedestrian and Bicycle Bridge Over Highway 26	Tualatin Hills Parks and Recreation District	4	We need more safe pedestrian crossings of Hwy 26 to encourage recreational cycling and bike commuting expand access to parks and schools on both sides of the freeway without getting in a car.
Westside Trail Pedestrian and Bicycle Bridge Over Highway 26	Tualatin Hills Parks and Recreation District	4	I think this is a good way to connect communities across 26, but am wondering how this will connect to wa then it seems like a lower priority project since there are other crossings across 26.
Westside Trail Pedestrian and Bicycle Bridge Over Highway 26	Tualatin Hills Parks and Recreation District	4	This actually seems like a good idea. Reduce school traffic on Cornell for Sunset HS.
Westside Trail Pedestrian and Bicycle Bridge Over Highway 26	Tualatin Hills Parks and Recreation District	5	This project provides a much needed safe crossing of the 26. I would use this bridge a lot!
Westside Trail Pedestrian and Bicycle Bridge Over Highway 26	Tualatin Hills Parks and Recreation District	5	Fills a major active transportation network gap
Westside Trail Pedestrian and Bicycle Bridge Over Highway 26	Tualatin Hills Parks and Recreation District	5	This would immensely improve bike and pedestrian safety imo. All other bike and pedestrian crossings are
Westside Trail Pedestrian and Bicycle Bridge Over Highway 26	Tualatin Hills Parks and Recreation District	5	There just aren't enough crossings over Hwy 26 that don't involve bicycles and pedestrians navigating traff
Westside Trail Pedestrian and Bicycle Bridge Over Highway 26	Tualatin Hills Parks and Recreation District	5	If this project was completed I would ride my bike on it regularly. The area that I could safely ride my bike v
Westside Trail Pedestrian and Bicycle Bridge Over Highway 26	Tualatin Hills Parks and Recreation District	5	This is a key connection! We lack safe Hwy. 26 crossings. This would be an excellent alternative to Cornell
Westside Trail Pedestrian and Bicycle Bridge Over Highway 26	Tualatin Hills Parks and Recreation District	5	This crossing is vitally important for safety, to protect pedestrians and bicyclists on this treacherous cross

people who don't drive.

y connect kids who could now bike to their Middle School. (Five get over the freeway at the currently proposed spot you end up in

n the comment that this project would serve historically munities and doesn't really connect with transit. And school

ing. This project would connect pre-existing trail systems to

waterhouse trail etc. If does not connect into the trail system,

are shared with high speed auto traffic

affic.

e would be dramatically increased.

ell and Murray, which are hostile to bike on.

ssing of US 26. This is imperative to fund. Thank you.

Applicant	Support Rating	Comment
Tualatin Hills Parks and Recreation District	5	This project would provide a critical bike/ped connection over Hwy 26 and connect the Westside Trail segr
Tualatin Hills Parks and Recreation District	5	This is a great project to provide a link in our trail system. I'm excited to ride my bike across it someday.
Tualatin Hills Parks and Recreation District	5	Pedestrian/bicyclist access is important to me. I am especially invested in this because it helps historicall
Tualatin Hills Parks and Recreation District	5	Absolute necessity for safe bicycle and pedestrian use between Bethany/Rock Creek THPRD trail system a
Tualatin Hills Parks and Recreation District	5	safety! critical infrastructure to get folks to work and play!
Tualatin Hills Parks and Recreation District	5	There are very few bike options to get across Hwy. 26. I think this would really increase quality of life.
Tualatin Hills Parks and Recreation District	5	Yes! Please make this access safer!!
Tualatin Hills Parks and Recreation District	5	Community should/will support anything that improves alternative transportation means and safety of cor types of routes
Tualatin Hills Parks and Recreation District	5	I ride my bike as often as possible so I can commute to places in the community. I support all planning pro and pedestrians. This is a very important topic and I'm glad to see it is being addressed.
Tualatin Hills Parks and Recreation District	5	This is a great project that will connect the pedestrian path North and South of 26. I think this is a great ide
Tualatin Hills Parks and Recreation District	5	This would help pedestrians to better access transpiration and services
	Tualatin Hills Parks and Recreation DistrictTualatin Hills Parks 	ApplicantRatingTualatin Hills Parks and Recreation District5Tualatin Hills Parks and Recreation District5

egments north and south of the freeway.

ally marginalized populations.

and Waterhouse etc trails. Great idea.

commuters and leisure riders/pedestrians and expands these

projects that increases access and improves safety for bikers

dea and one that has been needed for a long time.

Project Name	Applicant	Support Rating	Comment
Westside Trail Pedestrian and Bicycle Bridge Over Highway 26	Tualatin Hills Parks and Recreation District	5	I would like to start off by saying that this is a very important project for connecting the multi-use paths that this project. Creating a more connected trail network not only has the potential to increase the health/weldriving. Having viable alternatives to driving is important for people who cannot afford a car, people who wand for people who drive (having more people biking = less people on the road = less traffic). I would like the important to people who bike and walk these trails that they are connected with a network of trails, and the high-traffic intersections. We feel much safer when we can go on a bike ride without needing to have a rou arterial roads and high speed motor traffic, and having an interconnected multi use path network is a big s and south ends of this proposed crossing bridge. It is very important that the north end of this bridge conterving the species of the south ends of the bridge, again, gett minimal car exposure is very important. Whether it is a part of this project or another project in the future, bridge to the southbound portion of the Waterhouse trail or Westside trail. If the bridge is not a part of an ir and more people will see nobody using it and ask why the city spent all this money on building a bridge that connected with the waterhouse/westside trail is have a section of the trail on greenbrier pkwy or on walker that whatever decision is made, having bike lanes separated from traffic and having intersections that are feel safe on these multi-use paths. You should be able to feel good about letting your kid ride on these path for the separated from traffic and having intersections that are feel safe on these multi-use paths. You should be able to feel good about letting your kid ride on these path for the separated from traffic and having intersections that are feel safe on these multi-use paths. You should be able to feel good about letting your kid ride on these path for the separated from traffic and having intersections that are feel safe on these multi-use paths.
Westside Trail Pedestrian and Bicycle Bridge Over Highway 26	Tualatin Hills Parks and Recreation District	5	I love another safe way to bike across Hwy 26 especially since the Rock Creek Trail underpass is frequently
Westside Trail Pedestrian and Bicycle Bridge Over Highway 26	Tualatin Hills Parks and Recreation District	5	It will connect communities. Is super important. Will encourage walking and biking; and less car driving.
Westside Trail Pedestrian and Bicycle Bridge Over Highway 26	Tualatin Hills Parks and Recreation District	5	Very needed.
Westside Trail Pedestrian and Bicycle Bridge Over Highway 26	Tualatin Hills Parks and Recreation District	5	Great idea
Westside Trail Pedestrian and Bicycle Bridge Over Highway 26	Tualatin Hills Parks and Recreation District	5	Fantastic! This is the type of project the region needs more of!
Westside Trail Pedestrian and Bicycle Bridge Over Highway 26	Tualatin Hills Parks and Recreation District	5	Many of our local youth, especially Sunset HS students who participate in running sports, have to cross th those who commute by bicycle. A pedestrian bridge would decrease their risk. (Side note: I'd love to see a dangerous overpass for pedestrians and many students have to cross it on their way to school).

hat we have in Washington County and I am highly supportive of ellbeing of residents, but it gives residents viable alternatives to want to improve their health by using active transportation, the decision makers of this project to know that it is very that the trails minimize the amount of exposure to car traffic and oute pre-planned that minimizes exposure to routes with large step in increasing safety. Now i'd like to comment on the north nects with the segment of the Westside trail that ends on Oak the trail, have to plan on taking detours on roads, and will be etting it connected with the rest of the Westside trail with e, there has to be a trail that connects the south end of this interconnected bike/walking network, less people will use it, hat nobody uses. It seems that the only way to get the bridge xer/158th that connects it with the rest of the trail. I would ask re safe to cross is made the highest priority. Everyone should aths without fearing for their safety.

itly impassable do to high water

this dangerous overpass. Also, this is a dangerous crossing for a similar pedestrian bridge on Murray crossing 26 - this is also a

Project Name	Applicant	Support Rating	Comment
Westside Trail Pedestrian and Bicycle Bridge Over Highway 26	Tualatin Hills Parks and Recreation District	5	Every fall and spring, Sunset High School cross country and track runners (100+ students) run in this vicinit Cornell Rd overpasses during rush hour traffic. Construction of this pedestrian bridge over Hwy 26 would c certain the bridge would also be utilized by the greater community as biking, walking, and running our com The project should also include construction of trails that extend north and south of the proposed bridge lo
Westside Trail Pedestrian and Bicycle Bridge Over Highway 26	Tualatin Hills Parks and Recreation District	5	This project will make a big difference in the ability of commuters, students, and people recreating to walk a crucial connection for the Westside Trail as it goes from Portland down to King City. So much of the West walking and biking on the inner west side
Westside Trail Pedestrian and Bicycle Bridge Over Highway 26	Tualatin Hills Parks and Recreation District	5	A big deterrent and challenge in cycling or moving through the city on foot is having to rework your route for money to not have to ask cyclists and pedestrians to go miles and miles out of their way. This is brilliant.
Westside Trail Pedestrian and Bicycle Bridge Over Highway 26	Tualatin Hills Parks and Recreation District	5	Over due and desperately needed in the area.
Westside Trail Pedestrian and Bicycle Bridge Over Highway 26	Tualatin Hills Parks and Recreation District	5	A bridge over 26 would be a critical connection for bicyclists and pedestrians in this area.
Westside Trail Pedestrian and Bicycle Bridge Over Highway 26	Tualatin Hills Parks and Recreation District		Read the StreetLight Travel Data Analysis report out at https://www.thprd.org/pdfs2/document4633.pdf. The data indicate that an active transportation bridge in the study area could offer a valuable transportation asset. Many trips in the area are already made by walking and biking, showing that people do trips crossed the highway, however. Many of the motor vehicle trips originated from less than 3 miles from of the highway, and the high number of work, shopping and recreational opportunities in the study area, the highway may therefore be a barrier for people making non-motorized trips. An active transportation link across US Hwy 26 could create a safer, more comfortable connection, allowin south. By making a more direct connection, the bridge may also attract other people who would have other south of the highway. The available trail network, recreational facilities, schools and commercial districts near and in the study area are other indicators that a connected and safe active t make active transportation choices.
Westside Trail Pedestrian and Bicycle Bridge Over Highway 26	Tualatin Hills Parks and Recreation District	5	This is essential. It will connect to existing trails and provide a safe way for pedestrians to cross a currently
Westside Trail Pedestrian and Bicycle Bridge Over Highway 26	Tualatin Hills Parks and Recreation District	5	A dedicated bridge for walkers and bikers across the highway would be so awesome, particularly in a locati schools, recreation/parks, retail and businesses on either side of the highway. I believe that it will encoura highway instead of using a car. It will also get kids safely across the highway to attend school or recreation
Westside Trail Pedestrian and Bicycle Bridge Over Highway 26	Tualatin Hills Parks and Recreation District	5	Being able to use my bike to get around would provide a massive quality of life increase

inity, their routes often taking them across the Murray Rd or create a much safer alternate route for these students. I'm mmon activities throughout the trail systems north of Hwy 26. location within the power corridor.

lk and bike to important destinations on the west side. It is also stside Trail has already been built, this would transform

for miles and miles. This bridge solves that! It's well worth the

do use active transportation. Very few active transportation m the destination. Given the population density on both sides the team expected more trips by walking and biking. The

ing people who already walk and bike to easily go north and erwise driven between origins and destinations north and

e transportation network could increase people's propensity to

/ith low incomes.

tly impassable area.

ation that is highly populated, has quite a few amenities like rage more people to walk or bike to locations across the on/sports that they may be participating in.

Project Name	Applicant	Support Rating	Comment
Westside Trail Pedestrian and Bicycle Bridge Over Highway 26	Tualatin Hills Parks and Recreation District	5	There is very limited safe ped/ bikeaccess across HWy 26. The vehicle overpasses are not safe for peda an in our network- and connect with a lot of the regional trails. Strongly support
Westside Trail Pedestrian and Bicycle Bridge Over Highway 26	Tualatin Hills Parks and Recreation District	5	I have a daughter that goes to Sunset High and we live near Pioneer Park. Both me and my husband work, a make it safe and easier for her to walk to and from school.
Westside Trail Pedestrian and Bicycle Bridge Over Highway 26	Tualatin Hills Parks and Recreation District	5	While I don't live very close to this project, I think creating a Highway 26 Bicycle and Pedestrian bridge, to c entire metro. With this project's completion, the Westside and Waterhouse regional trails will become so r crossings of Cornell or Murray Blvd are so unsafe for biking currently, and also not a fun pavement walk new either side of these nature trails to keep enjoying our beautiful natural resources. This overpass will also fir Tigard/Tualatin (their trail expansion has been so successful) riding a bike all the way up to Rock Creek, ma That just sounds like such an idyllic Summer Saturday that I think people would even travel to our region to
Westside Trail Pedestrian and Bicycle Bridge Over Highway 26	Tualatin Hills Parks and Recreation District	5	Please ensure that plenty of signage and path wayfinding is part of this.
Westside Trail Pedestrian and Bicycle Bridge Over Highway 26	Tualatin Hills Parks and Recreation District	5	This area has increased in size and population with no improvements to support the growth.
Westside Trail Pedestrian and Bicycle Bridge Over Highway 26	Tualatin Hills Parks and Recreation District	5	This would be an incredible connection for the westside, providing access to the great trails north of the hig dangerous task that I would not feel comfortable with my children riding. This would provide a safe continu the THPRD trail network.
Westside Trail Pedestrian and Bicycle Bridge Over Highway 26	Tualatin Hills Parks and Recreation District	5	This should have happened a long time ago. This will be so valuable for the community
Westside Trail Pedestrian and Bicycle Bridge Over Highway 26	Tualatin Hills Parks and Recreation District	5	Nothing is more important than providing safe, segregated trails for people and bikes. While this project is make a dent in this car-centric city.
Westside Trail Pedestrian and Bicycle Bridge Over Highway 26	Tualatin Hills Parks and Recreation District	5	Like the rug in The Big Lebowski, this project would help tie the room together by linking the regional trail sy
Westside Trail Pedestrian and Bicycle Bridge Over Highway 26	Tualatin Hills Parks and Recreation District	5	Would this Project be connected with a path that runs along the connected power lines? If there was an es
Westside Trail Pedestrian and Bicycle Bridge Over Highway 26	Tualatin Hills Parks and Recreation District	5	There is absolutely no safe north-south connection for people walking and rolling. This is essential for con Beaverton south of 26.
Westside Trail Pedestrian and Bicycle Bridge Over Highway 26	Tualatin Hills Parks and Recreation District	5	A ped/bike bridge over 26 would help communities south of 26 take advantage of the amazing trails we hav get to and use the incredible THPRD complex and beyond to the THPRD Nature Park. It would also allow us quite a few Nike employees who live north of the highway would be delighted to be able to bike to work.

nd pikes with so many turning lanes. It would fill a crucial gap

and struggle to drop her off and pick her up. This bridge will

connect large existing trail networks, will be a boon for the much more integrated and so much safer! The existing 26 ear all that traffic for at least a mile or so just to get back onto finally make it possible from people all the way down to naybe even Forest park, and the beautiful views from that area? to experience.

highway. Currently trying to cross the highway is a very nuation of the power line park, which would help to complete

is an improvement, we need a dozen more like it to begin to

system. Please consider funding this project!

established path I would be more likely to use this bridge.

nnecting north Beaverton and Bethany with the rest of

ave in the Bethany area. It would also help those north of 26 us to get to a larger grocery store (Fred Meyer) and I'm guessing

Project Name	Applicant	Support Rating	Comment
Westside Trail Pedestrian and Bicycle Bridge Over Highway 26	Tualatin Hills Parks and Recreation District	5	Great project - please include advance planning/design to link this project to the south with the recently constrained in the south of powerlines trail alignment and 1300' of side path along Walker Road to fill this gap. Hills Nature Park and Beaverton Creek Trail. An alternative paths to the Rec Center via Pioneer Road, 153 replace the off-street shared use path linkage the ties the trail network together. Trails through the rec center completing the system link to Walker/158th via the powerlines should be planned and established with this 158th, the Westside Trail and Tualatin Nature Park and Beaverton Creek Trails are all built waiting for this go overpassbut do not let the opportunity to close the gap be lost and do at least some preliminary work to getting it ready for the next funding opportunity with enough detail to have a good cost estimate.
Westside Trail Pedestrian and Bicycle Bridge Over Highway 26	Tualatin Hills Parks and Recreation District	5	This would allow my 8,9 and 13 yo children to bike to Sunset High School
Westside Trail Pedestrian and Bicycle Bridge Over Highway 26	Tualatin Hills Parks and Recreation District	5	This would be a truly transformative project for letting people move without cars. Some of the most danger intersect on & off ramps to highways. Highway 26 acts as a major barrier to people traveling north south as there are only a few crossings. In this speeding traffic. Providing a safe, relaxing crossing will give more people the ability to make trips outside of businesses, schools, parks. Etc. This is the biggest challenge to closing a gap in our regional trail system, and building this bridge will remov construction will make previous investments even more valuable.
Westside Trail Pedestrian and Bicycle Bridge Over Highway 26	Tualatin Hills Parks and Recreation District	5	I would like to see this project completed, but I would like to see access from NW Meadow Dr. or Pioneer P Leopold campus and that causes us not to be able to access trails, walking paths, etc. without having to go there were access either from Pioneer Park or NW Meadow Dr.
Westside Trail Pedestrian and Bicycle Bridge Over Highway 26	Tualatin Hills Parks and Recreation District	5	This would enhance so much more pedestrian traffic crossing Hwy 26. I would love to see this project com
Westside Trail Pedestrian and Bicycle Bridge Over Highway 26	Tualatin Hills Parks and Recreation District	5	Project is important for safety of area bike and pedestrian in an area with little connectivity. Also this will p
Westside Trail Pedestrian and Bicycle Bridge Over Highway 26	Tualatin Hills Parks and Recreation District	5	Fixing the north/south discontinuities in our trail system across 26 is key to safety for runners, walkers, and followed or combined with a connection through oak hills to the north end of west trail.
Westside Trail Pedestrian and Bicycle Bridge Over Highway 26	Tualatin Hills Parks and Recreation District	5	Improve bike and pedestrian access and link to existing trails. Will improve non vehicle community to Suns

completed side path on the north side of Walker Road east of ap linking the network to the the Rec Center at 158th, Tualatin Brd Court and Trenton Court are complementary but DO NOT enter supplement the network but are not THE network and this RAFA project as the existing side path along Walker and s gap to be filled. The RAFA project is the BIG link with the US 26 to frame up how the last gap would be designed and built -

erous places for people walking and biking are a long roads that

is area the only options are highspeed arterial roads with of their car. This will connect more people to jobs, housing,

ove the largest barrier to completing the network. This new

r Park. We're completely cut off from the area due to the go miles out of our way. It would serve our community better if

me to completion!

provide a critical link to completing the Westside Trail.

nd bikers (including commuters). I hope that this will be

inset HS and area.

Project Name	Applicant	Support Rating	Comment
Westside Trail Pedestrian and Bicycle Bridge Over Highway 26	Tualatin Hills Parks and Recreation District	5	The Bethany and Cedar Mill areas are essentially an island for people walking or riding bikes. Crossing US 2 anyone not in a car. The current crossings at 185th, at Bethany/Cornell, and at Murray, are dangerous and r would enhance transportation for high school students at sunset high school, and for me, provide safer bik regular bike commuter from Bethany to downtown Portland using the Waterhouse Trail. I've nearly been hit though I am covered in lights and reflective gear. This crossing is in no way welcoming to less confident cyc dangerous. If our regional goal is to encourage less car use, this bridge would be a fantastic opportunity to communication.
Westside Trail Pedestrian and Bicycle Bridge Over Highway 26	Tualatin Hills Parks and Recreation District	5	Crossing 26 in this area on the main roads is dangerous for pedestrians and cyclists. This project will increa proximity to Sunset High School and Columbia Sportswear will certainly improve commutes for employees area since we moved here 10 years ago!
Westside Trail Pedestrian and Bicycle Bridge Over Highway 26	Tualatin Hills Parks and Recreation District	5	This will connect residents to school, work, THPRD parks, and grocery.
Westside Trail Pedestrian and Bicycle Bridge Over Highway 26	Tualatin Hills Parks and Recreation District	5	We need safe ways to get kids to school on foot and bike!
Westside Trail Pedestrian and Bicycle Bridge Over Highway 26	Tualatin Hills Parks and Recreation District	5	This is an important buildout of the Westside Trail that will provide a safe off-street route bridging the existin we enjoy the various bike trails in Washington County and especially appreciate the miles and miles of safe that we in the tri-county area enjoy and should all support.
Westside Trail Pedestrian and Bicycle Bridge Over Highway 26	Tualatin Hills Parks and Recreation District	5	This is a much-needed alternative to navigating the Cornell Road Hywy 26 crossing. This will allow a safe co Trail. I have run/walked the South Westside trail from Cornell Rd all the way to Tigard a number of times. I w pedestrian safety of crossing the complex Cornell Rd 26 interchange. I was very excited when I first heard a crossing.
Westside Trail Pedestrian and Bicycle Bridge Over Highway 26	Tualatin Hills Parks and Recreation District	5	I strongly support funding for the proposed pedestrian and bicycle bridge project. This initiative represents infrastructure, community connectivity, and public safety. By creating a dedicated, safe crossing for pedestrians and cyclists, the bridge will reduce conflicts betweer transportation, and make our community more accessible for people of all ages and abilities. It will also se families—especially those who rely on walking or biking as their primary means of transportation. In addition to its practical benefits, this project will contribute to healthier lifestyles, reduced traffic conges local and regional goals for climate action, public health, and equity in transportation planning.
Westside Trail Pedestrian and Bicycle Bridge Over Highway 26	Tualatin Hills Parks and Recreation District	5	We drive to and from Bethany area to THPRD 4 times a day for kids extra curricular activities. This would be would also provide Sunset high's track team an alternative training route. Get it done!
Westside Trail Pedestrian and Bicycle Bridge Over Highway 26	Tualatin Hills Parks and Recreation District	5	As someone who walks and runs in this area, a pedestrian bridge here would be incredible! Much better tha
Westside Trail Pedestrian and Bicycle Bridge Over Highway 26	Tualatin Hills Parks and Recreation District	5	This would alleviate the issue of using the Cornell overpass which is high speed and high volume of traffic.

5 26 is loud, frightening, full of cars, and not welcoming at all to d not welcoming to anyone. Building this pedestrian bridge ike transportation to the Merlo/158th MAX station. I am a nit by cars on the Bethany Blvd crossing over US26. Even yclists, to families with children... it's frankly terrifying and o encourage cycling for everyone, not just brave and fit adults.

rease access for people on both sides of the freeway. Its es and students. I have been waiting for a footbridge in this

sting trail over Highway 26. While we live in Multnomah County ife off-street trails. They are truly a wonderful regional asset

connection of the South Westside Trail to the North Westside want to connect to the northside, but I do not trust the l about this project, and I look forward to using the new

ts a vital investment in sustainable transportation

en vehicles and non-motorized travelers, promote active serve as a crucial link for commuters, students, and

estion, and lower greenhouse gas emissions. It aligns with

be an awesome alternative as we enjoy biking a lot. Plus it

han going all the way up to the existing Cornell overpass!

Project Name	Applicant	Support Rating	Comment
Westside Trail Pedestrian and Bicycle Bridge Over Highway 26	Tualatin Hills Parks and Recreation District	5	This would make it easier for kids and adults to walk and or ride bikes between residential and commercial being forced to bus or parents provide rides
Westside Trail Pedestrian and Bicycle Bridge Over Highway 26	Tualatin Hills Parks and Recreation District	5	All about connecting north and south
Westside Trail Pedestrian and Bicycle Bridge Over Highway 26	Tualatin Hills Parks and Recreation District	5	Safe paths for pedestrians and bicyclists or desperately needed especially across busy roads and highway
Westside Trail Pedestrian and Bicycle Bridge Over Highway 26	Tualatin Hills Parks and Recreation District	5	This will do a great job in providing exercise opportunities for local residents - specifically walking and incre highway.
Westside Trail Pedestrian and Bicycle Bridge Over Highway 26	Tualatin Hills Parks and Recreation District	5	It will connect a lot of jobs with the actual location of where those jobs are - meaning folks living north of 26 or bike to work
Westside Trail Pedestrian and Bicycle Bridge Over Highway 26	Tualatin Hills Parks and Recreation District	5	Please review Metro's Westside Trail master plan: https://www.oregonmetro.gov/westside-trail-master-pla essential linkpin found to be "the most crucial section for functional regional trail".
Westside Trail Pedestrian and Bicycle Bridge Over Highway 26	Tualatin Hills Parks and Recreation District	5	This project is critically important for completing a missing gap in the Metro Westside Regional Trail throug would connect underserved neighborhoods to key destinations across Hwy 26, such as schools, parks, she project will expand recreation opportunities for the community by providing equitable, accessible alternati important project!
Westside Trail Pedestrian and Bicycle Bridge Over Highway 26	Tualatin Hills Parks and Recreation District	5	This project will be such an important trail and highway connector for people who live in the area!
Westside Trail Pedestrian and Bicycle Bridge Over Highway 26	Tualatin Hills Parks and Recreation District	5	Add a 2nd Pedestrian Bridge on Cornelius Pass to access to Rock Creek Trail & Bethany.
Cedar Mill Better Bus and Access to Transit Enhancements	Washington County	1	Project will likely cause more overflow of traffic into neighborhoods and put additional pedestrians at risk o designed and a choke point. Bike lanes already exist and I have had no issues using them. If anything, the c area.
Cedar Mill Better Bus and Access to Transit Enhancements	Washington County	1	Why are we focused on improvement projects when one of the projects is for a bridge that may collapse?! issue of safety? Why doesn't TriMet fund projects that will improve its ridership?
Cedar Mill Better Bus and Access to Transit Enhancements	Washington County	2	what is the current ridership of busses? What was it last year and previous years? If we are on a decline, as funds. I see many busses partially, if not 1 or 2 riders in my area of west Beaverton - Hillsboro - FG.
Cedar Mill Better Bus and Access to Transit Enhancements	Washington County	2	This project should also contribute to increased bicycle network connectivity in the region. WashCo, go bar reduces car capacity in order to increase bicycle and transit network connectivity.

al communities. Even walk to schools kids are zoned in va

ays.

creasing the ROI of all the trail systems on both sides of the

26 yet working on the other side - enabling them to either walk

plan and read that this is the highest priority NEAR-term

ugh THPRD. A bicycle and pedestrian bridge at this location hopping, employment centers, transit and much more. The ative transportation options across Hwy 26. Please support this

c of impatient motorist. This area of cedar mill is already poorly e on street parking should be removed from this congested

Why is that project even subject to this process as it's an

as said in the media, this would not be good use of tax payer

ack to the drawing board and come back with a project that

Project Name	Applicant	Support Rating	Comment
Cedar Mill Better Bus and Access to Transit Enhancements	Washington County	3	The town center design with on-street parking and only one lane each direction has severely limited the ca decent start, but I grew up in this area and these folks like their cars. I don't see most of them using a trans basically useless. I've happily used transit in NYC, Paris and London, and it was nearby, frequent and relia such a system. And we don't seem to have the forethought to adequately fund it for the future.
Cedar Mill Better Bus and Access to Transit Enhancements	Washington County	3	How about improving traffic at the same time over cornell and murray?
Cedar Mill Better Bus and Access to Transit Enhancements	Washington County	3	While bus & quality public transit is very important, pedestrian and bike infrastructure is very poor in this a
Cedar Mill Better Bus and Access to Transit Enhancements	Washington County	4	With growth and development in this area, it has become less pedestrian-friendly. Any improvements to C However, improving access to the Target Market is not a good idea, since it is the frequent site of shopliftin certainly gone downhill since Target opened.
Cedar Mill Better Bus and Access to Transit Enhancements	Washington County	4	Improving bus service from town center to Cedar Hills/Cornell would benefit our household. Most of this li has infrequent service). However, even improvements within the project scope would be welcome.
Cedar Mill Better Bus and Access to Transit Enhancements	Washington County	4	This is an important part of the Transit network in Washington County. By making transit more reliable in the area, but for everyone who rides on any part of the 48 (all the way to Hillsboro), and 62 (down to South Bear TriMet has recently updated their long range planning for bus improvements they'd like to make, and one of that allow for easy connections. This is the foundation of a strong bus network. The 48 and 62 are two key be that they are reliable is key to making transit a viable option for people to use. I grew up taking the bus to the Cedar Mill library, and I know first hand how much the delays can impact the neighborhood center feel of Cedar Mill. Currently Cornell road between Saltzman and Murray is narrower t giant 5-lane monstrosities that the county has been building not only hurt our communities, but are setting maintained, and every acre the county takes for road expansions removes land from the tax roles. This solution.
Cedar Mill Better Bus and Access to Transit Enhancements	Washington County	5	Love this idea. It's always bottleneck during my commute.
Cedar Mill Better Bus and Access to Transit Enhancements	Washington County	5	This is a highly congested area that needs improved access to transit, biking and pedestrian improvement
Cedar Mill Better Bus and Access to Transit Enhancements	Washington County	5	This project would address safety and congestion, as well as greenhouse issues by encouraging transit us
Cedar Mill Better Bus and Access to Transit Enhancements	Washington County	5	As someone who walks around this area frequently, I'm very supportive of the proposal. Prioritizing the bus don't use the bus partly because it gets stuck in congestion.
Cedar Mill Better Bus and Access to Transit Enhancements	Washington County	5	Transit delays are common, and we need more transit infrastructure and ridership in Washington county to
Cedar Mill Better Bus and Access to Transit Enhancements	Washington County	5	This area is underserved and would benefit greatly from faster, safer transit.
Cedar Mill Better Bus and Access to Transit Enhancements	Washington County	5	This is a critical safety project to improve conditions for peds/bikes in this corridor. This area links schools

capacity of Cornell Rd in this area. Improved bus service is a nsit system that is so spread out in time and location, as to be liable. We do not yet have the density to successfully support

area. More needs to be done.

Cedar Mill that reduce car dependence will be welcome! ing and police presence in general. The neighborhood has

lies with TriMet and their changes on the 48 and 62 routes (62

this area, we'd but improving transit service not only in this eaverton/Northern Tigard).

of the key aspects is the idea of a grid of intersecting bus lines / bus lines in Washington Couny's bus grid, and making sure

he bus lines there. I also think it's key that we maintain the than most of the main county roads. This is a good thing. The ng us up for financial ruin. Every lane we add will need to be lution of using tools within the space that we already have is

ts.

ise.

usses would make me more likely to use the bus. I currently

to meet regional goals.

ls, employment areas and commercial amenities.

Project Name	Applicant	Support Rating	Comment
Cedar Mill Better Bus and Access to Transit Enhancements	Washington County	5	This project provides great benefits to the community by providing better access to transit and better trans these funds and provides cost effective improvements.
Cedar Mill Better Bus and Access to Transit Enhancements	Washington County	5	This is an area long overdue for improvements for transit.
Cedar Mill Better Bus and Access to Transit Enhancements	Washington County	5	Improving transit access in town centers is important
Cedar Mill Better Bus and Access to Transit Enhancements	Washington County	5	Much needed!
Cedar Mill Better Bus and Access to Transit Enhancements	Washington County	5	Population has increased significantly over the last 20 years with no changes to traffic operations. Google Barnes road and Cornell road although there is more congestion due to the schools and residents.
Cedar Mill Better Bus and Access to Transit Enhancements	Washington County	5	This would be great for folks along this corridor, which is dense for mostly single family homes with a good
Cedar Mill Better Bus and Access to Transit Enhancements	Washington County	5	This seems like a win for the community as it may encourage more use of public transportation. Hopefully, run frequency needs for passengers.
Cedar Mill Better Bus and Access to Transit Enhancements	Washington County	5	Improving bus access on Cornell Road is extremely important for this neighborhood. The bus service on Be Cornell Road is the most frequent in the area, and improvements to crossings and shelters would add grea
Cedar Mill Better Bus and Access to Transit Enhancements	Washington County	5	I live in this area and am supportive of any work to make it more walkable and transit-friendly.
SW 175th Design: SW Condor Lane to SW Kemmer Road	Washington County	1	Straight roads encourage people to drive fast. I'd prefer to leave this turn in there to force people drive slow
SW 175th Design: SW Condor Lane to SW Kemmer Road	Washington County	1	This just looks like a study to figure out how to build a too-wide road up the hill
SW 175th Design: SW Condor Lane to SW Kemmer Road	Washington County	1	No. This project just supports more sprawl. Cancel it.
SW 175th Design: SW Condor Lane to SW Kemmer Road	Washington County	1	Wait for the area to develop and require the developers to do some of this work so the taxpayers don't have
SW 175th Design: SW Condor Lane to SW Kemmer Road	Washington County	1	Sounds like the plan is to straighten out the road, which would mean going through residents' property. No
SW 175th Design: SW Condor Lane to SW Kemmer Road	Washington County	2	Would this support active transit?
SW 175th Design: SW Condor Lane to SW Kemmer Road	Washington County	3	I used to drive this section regularly to pick up grandma, and it wasn't pleasant to drive this narrow road. I t words about the incompleteness of this segment!
SW 175th Design: SW Condor Lane to SW Kemmer Road	Washington County	4	I used to travel this route when my grandparents lived in Tigard and my parents in Aloha; that hill turn is rou using this to travel between two more populated areas, I agree it needs attention. It definitely needs multin land use discussions may be key.
SW 175th Design: SW Condor Lane to SW Kemmer Road	Washington County	4	This will help prepare cooper mountain to grow
SW 175th Design: SW Condor Lane to SW Kemmer Road	Washington County	4	This is a dangerous curve, especially with teens driving to MHS. However, I worry about speeds if the road is
SW 175th Design: SW Condor Lane to SW Kemmer Road	Washington County	5	This project is way overdue!

nsit service to an area that really needs it. It's a good use of
e maps has been diverting traffic from the freeway to the use of
od mix of retail and restaurants that are walkable on the path.
ly, the plan considers scheduling of drivers for those buses and
Bethany Road is abysmal (once per hour). This bus service on eatly to the quality of life and safety for residents.
ower.
ve to foot the bill that would benefit them,
lo thank you.
I bet the few people I saw trying to walk it have some choice
ough and this is a growing area. As someone who was definitely timodal attention in particular though and pairing plans with
d is re-aligned.

Project Name	Applicant	Support Rating	Comment
SW 175th Design: SW Condor Lane to SW Kemmer Road	Washington County	5	175th Ave is an increasingly busy travel corridor in a newly developing urban area. As Cooper Mountain con The current roadway configuration includes a steep "kink" that is unsafe for all travelers and particularly for for a future capital improvement by engaging the community and jurisdictional partners in a refined design
SW 175th Design: SW Condor Lane to SW Kemmer Road	Washington County	5	There is a lot of new development in this area and this road is really steep with ditches on either side. It nee
SW 175th Design: SW Condor Lane to SW Kemmer Road	Washington County	5	With the recent development areas of River Terrace and South Cooper Mountain, and the new-ish Mountair to and from these areas. 175th Ave is in need of safety and capacity improvements, as well as being in dire
SW 175th Design: SW Condor Lane to SW Kemmer Road	Washington County	5	This section of road and this intersection is dangerous, particularly at night. I am supportive of doing studie
SW 175th Design: SW Condor Lane to SW Kemmer Road	Washington County	5	With all the recent and continued development in the Cooper mountain and adjacent areas, this sharp turn dangerous due to the number of people using it. The sharpness of the turn requires a significant decrease in traffic flow in this area is very important.
SW 175th Design: SW Condor Lane to SW Kemmer Road	Washington County	5	Considering the nearby growth areas, including but not limited to South Cooper Mountain and River Terrace also a designated Snow Zone. More standard curve radii, lane widths, and grades would help drivers naviga
SW 175th Design: SW Condor Lane to SW Kemmer Road	Washington County	5	We need to widen this Road to 3 Lanes & straighten 175th a Straight Road & infill Sidewalks & Bike Lanes.

ontinues to build out more and more traffic will use this road. for bikes and pedestrians. This funding would start the process gn to mitigate the kink and add ped/bike facilities.

eeds to be improved.

ainside High School, this mostly unimproved Arterial a vital link ire need of pedestrian and bicycle facilities.

dies and coming up with alternative designs for this stretch.

Irn and area of 175th gets more and more use and is more e in speed. Exploring options for increasing the safety and

ice, this arterial is in need of road widening improvements. It is igate this increasingly busy road.

Appendix F: Community Involvement Application Questions

Public comments on proposed projects for Step 2 2028-30 Regional Flexible Funds.

May 2025

Appendix F: Community Involvement Application Questions

Public comments on proposed projects for Step 2 2028-30 Regional Flexible Funds.

May 2025

Appendix F – 2028-2030 Regional Flexible Fund Step 2: Community Involvement Application Questions

Community Involvement

- 1. Please describe how the members of your agency's governing body have been informed and/or indicated support of this project application.
- 2. List the interested parties, organizations (e.g. community, business, etc.), other agencies, utilities, funding partners etc. that are involved in the project and whether there are existing risks (e.g. regulatory approval, community support) with any of them. For each group, identify if their approval will be required to move the design of the project forward. If the group's approval is not required, describe the extent of influence the group has in the design of the project.
- 3. Describe how the project meets a transportation need identified by the community, particularly those communities who face disparities in the transportation system (see descriptions of communities in Equitable Transportation goal in the 2023 RTP). Describe how community input was solicited and how input from these communities informed the project's development to date and its prioritization for a RFFA funding request.

For definitions of communities in the Equitable Transportation Goal of the Regional Transportation Plan, see:

https://www.oregonmetro.gov/sites/default/files/2023/12/21/2023-RTP-Ordinance-No-23-1496-adopted-package-exhibit-A.pdf

4. Does the project require or trigger a public outreach process prior to design? If yes, describe the process and when the outreach work will get started. Indicate in response to Project Delivery Question 4 whether or how the process may alter the responses provided elsewhere in this application.