






TROUTDALE 40 MILE LOOP TRAIL MASTER PLAN

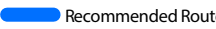
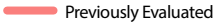
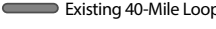
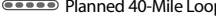
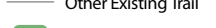
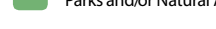
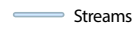
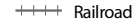
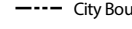


TROUTDALE ROUTE OPTIONS

-  1 Buxton Road
-  2A Sandy Avenue retaining 2-way car traffic
-  2B Sandy Avenue converted to 1-way car traffic
-  3A Beaver Creek Canyon following canyon rim
-  3B Beaver Creek Canyon following Evans Avenue

Solid line indicates new shared-use path

Dashed line indicates shared roadway

Existing conditions

-  Recommended Route
-  Previously Evaluated Options
-  Existing 40-Mile Loop Trail
-  Planned 40-Mile Loop Trail
-  Other Existing Trail
-  Parks and/or Natural Areas
-  Streams
-  Railroads
-  City Boundaries
-  Urban Growth Boundary
-  School Lands

Metro Region

